

ALTERNATIVE SITE REGISTER DELETIONS

Alternative Site Number: AS (D) 1

LDP Allocation: NSA 6 - Former Phurnacite Plant

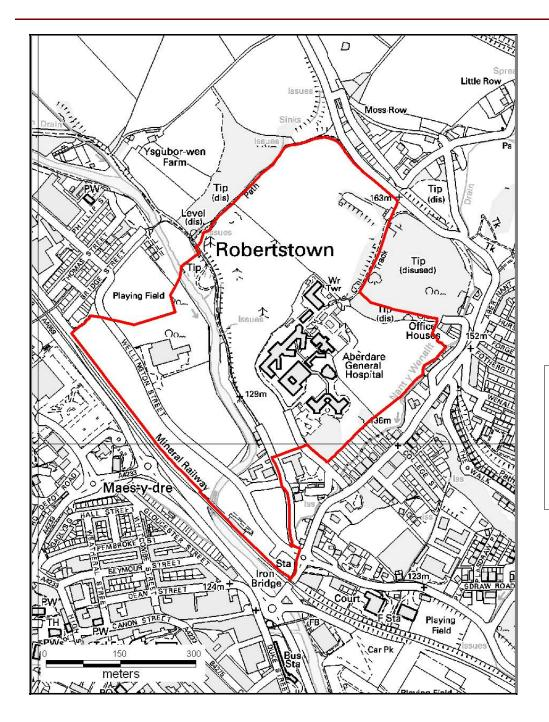
Proposed Alternative Use: Delete Site

N

Settlement: Abercwmboi

Grid Reference: E 302839

N 200384



ALTERNATIVE SITE REGISTER

DELETIONS

Alternative Site Number: AS (D) 2

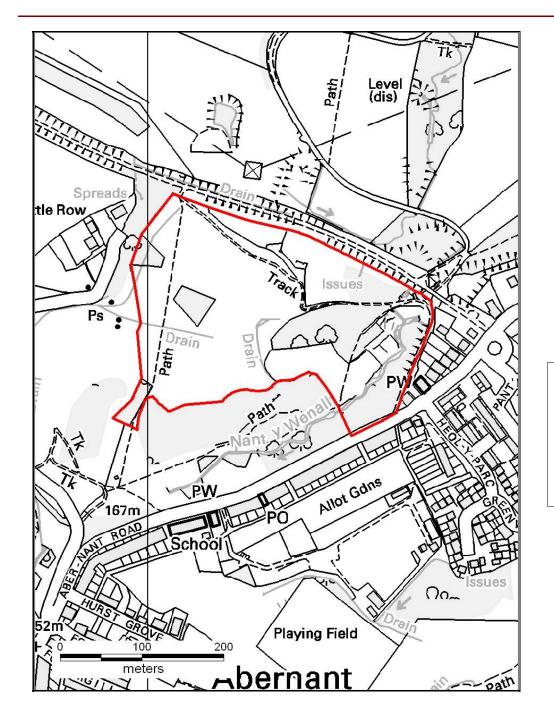
LDP Allocation: NSA 7 - Land at Robertstown/Abernant

Proposed Alternative Use: Delete Site

Settlement: Aberdare

N A c

Grid Reference: E 300439 N 203170



ALTERNATIVE SITE REGISTER

DELETIONS

Alternative Site Number: AS (D) 3

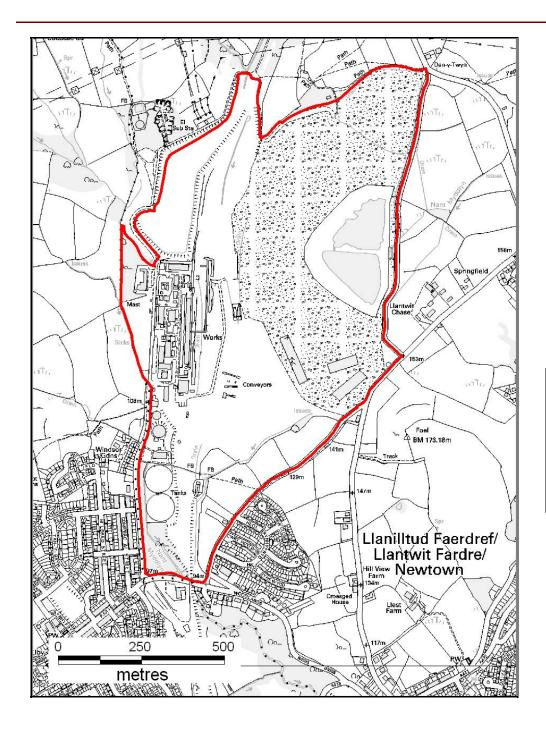
LDP Allocation: NSA 9.6 - Land at Nant y Wenallt, Abernant Road

Proposed Alternative Use: Delete Site

Settlement: Abernant

N

Grid Reference: E 301151 N 203595



ALTERNATIVE SITE REGISTER DELETIONS

Alternative Site Number: AS (D) 4

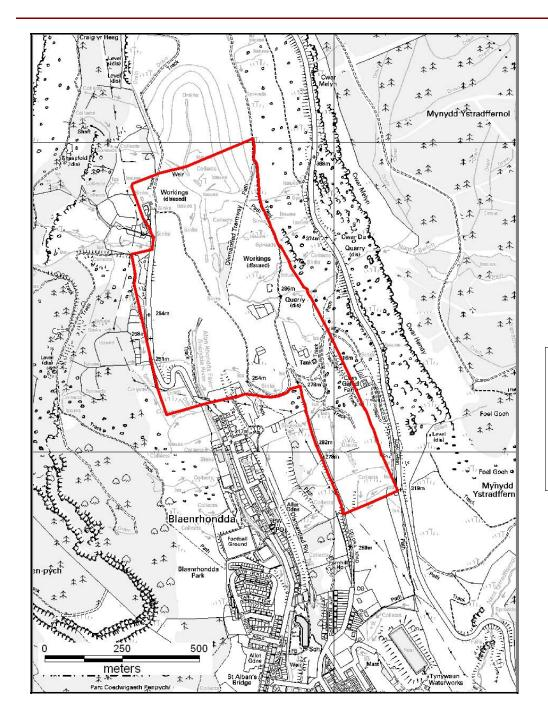
LDP Allocation: Former Cwm Colliery and Coking Works, Tyn-y-nant. (Policy SSA 7)

Proposed Alternative Use: Delete Site

Settlement: Beddau

N

Grid Reference: E 306879 N 186027



ALTERNATIVE SITE REGISTER DELETIONS

Alternative Site Number: AS (D) 5

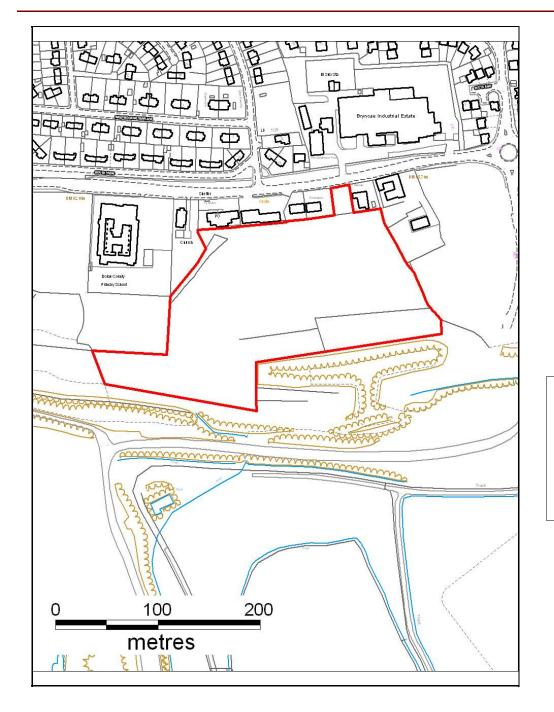
LDP Allocation: NSA 5 - Former Fernhill Colliery Site

Proposed Alternative Use: Delete Site

N

Settlement: Blaenrhondda

Grid Reference: E 292774 N 200406



ALTERNATIVE SITE REGISTER

DELETIONS

Alternative Site Number: AS (D) 6

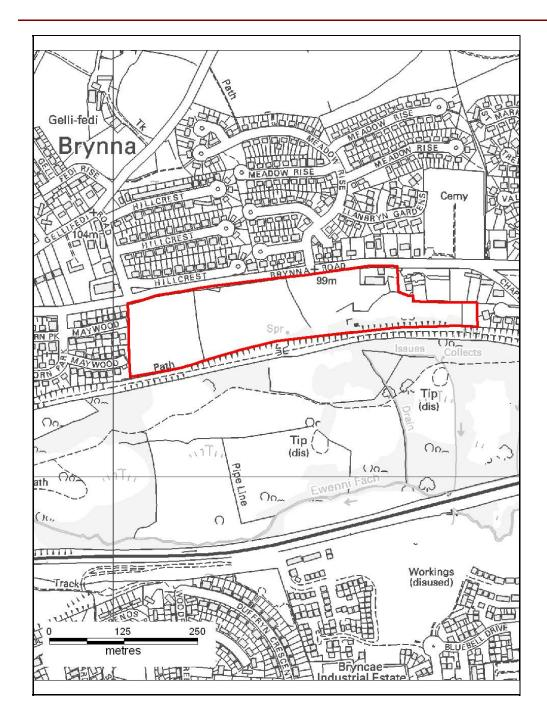
LDP Allocation: SSA 10.12 - Land East of Dolau County Primary School, Bridgend Road

Proposed Alternative Use: Delete Site

Ν

Settlement: Bryncae

Grid Reference: E 299313 N 182453



ALTERNATIVE SITE REGISTER

DELETIONS

Alternative Site Number: AS (D) 7

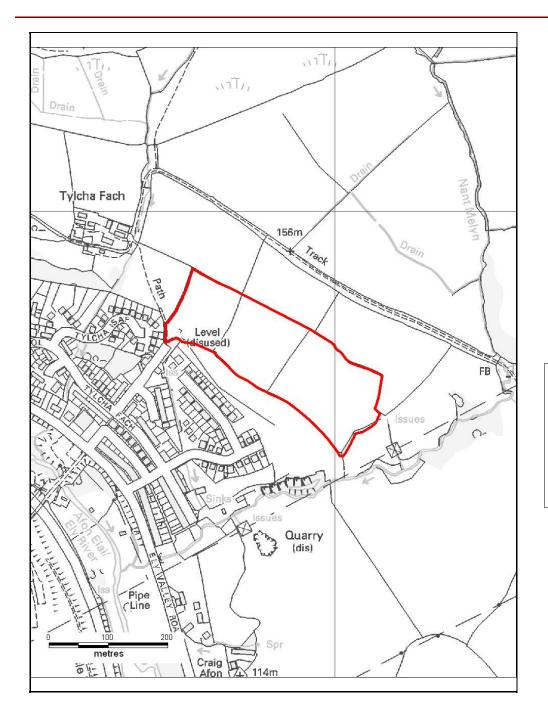
LDP Allocation: SSA 10.11 - Land south of Brynna Road, Brynna

Proposed Alternative Use: Delete Site

Ν

Settlement: Brynna

Grid Reference: E 299317 N 183262



ALTERNATIVE SITE REGISTER

DELETIONS

Alternative Site Number: AS (D) 8

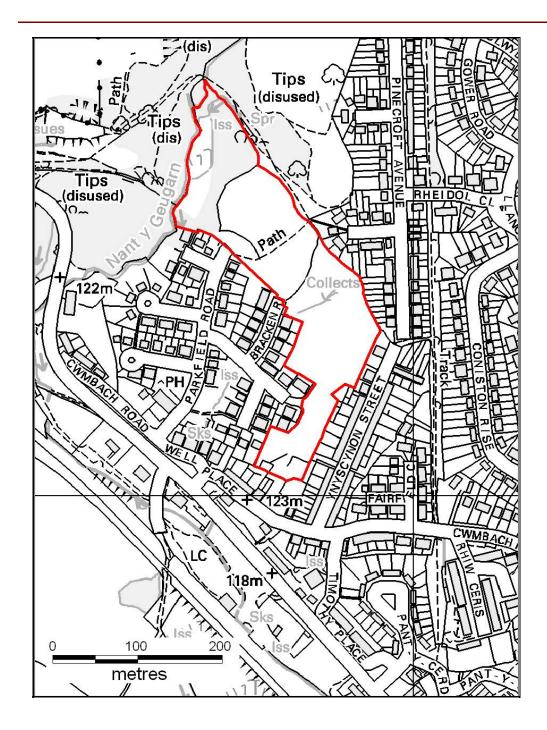
LDP Allocation: SSA 10.7 - Land at Gwern Heulog, Coed Ely

Proposed Alternative Use: Delete Site

Ν

Settlement: Coedely

Grid Reference: E 301920 N 186759



ALTERNATIVE SITE REGISTER

DELETIONS

Alternative Site Number: AS (D) 9

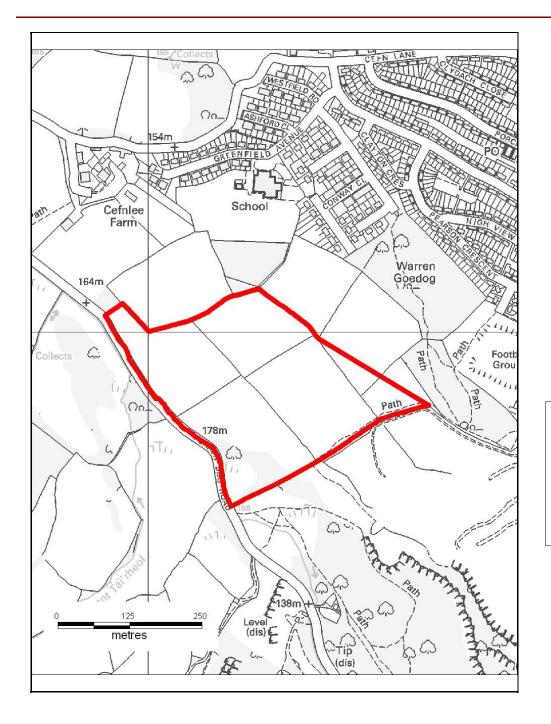
LDP Allocation: NSA 9.9 - Remainder of Ynyscynon Farm, Cwmbach

Proposed Alternative Use: Delete Site

Settlement: Cwmbach

N

Grid Reference: E 301838 N 202254



ALTERNATIVE SITE REGISTER

DELETIONS

Alternative Site Number: AS (D) 10

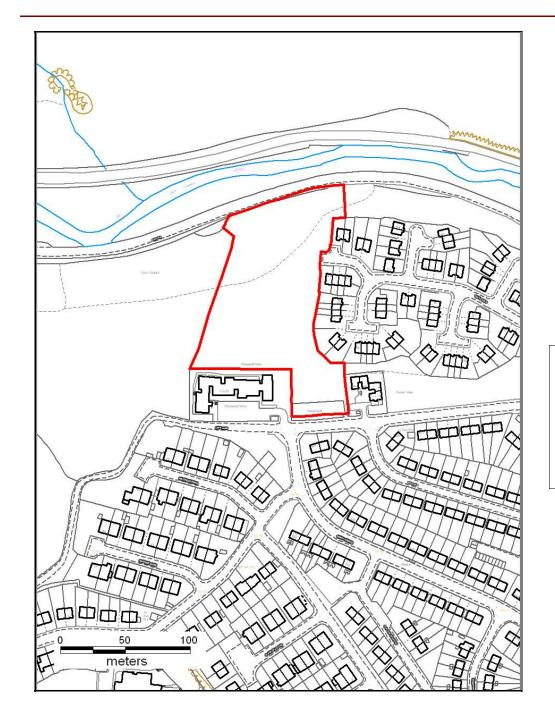
LDP Allocation: Land adjacent to Craig yr Hesg Quarry, Pontypridd is identified as a Preferred Area of Known Mineral Resource

Proposed Alternative Use: Delete Site

Settlement: Glyncoch

N A Crid

Grid Reference: E 307205 N 191886



ALTERNATIVE SITE REGISTER DELETIONS

Alternative Site Number: AS (D) 11

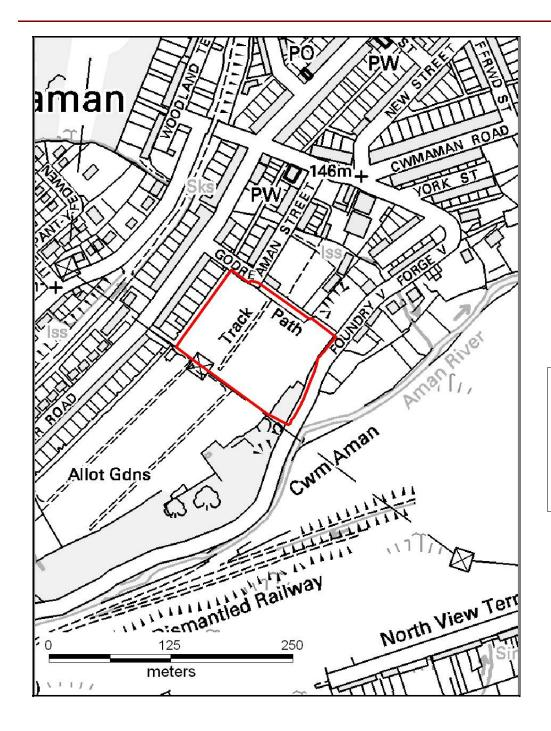
LDP Allocation: SSA 10.1 - Cefn Lane, Glyncoch

Proposed Alternative Use: Delete Site

Settlement: Glyncoch

N Grid Reference:

ce: E 307302 N 192564



ALTERNATIVE SITE REGISTER

DELETIONS

Alternative Site Number: AS (D) 12

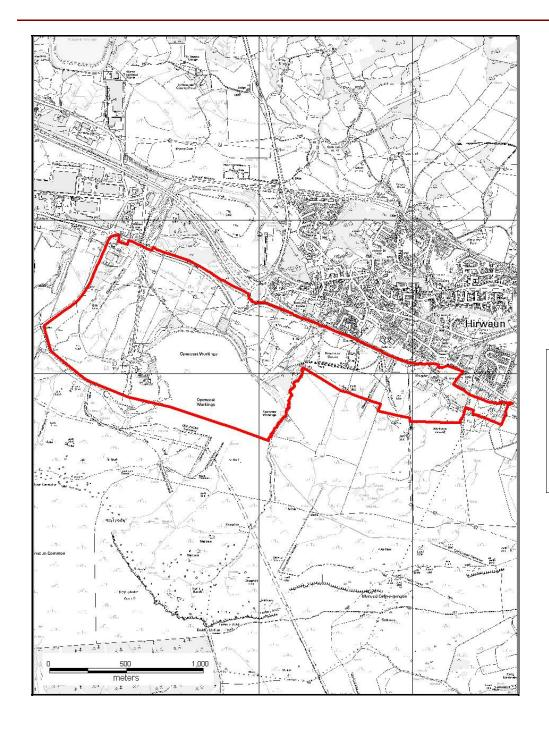
LDP Allocation: NSA 9.10 - Land to the end of Godreaman Street, Godreaman

Proposed Alternative Use: Delete Site

Settlement: Godreaman

N

Grid Reference: E 301237 N 200362



ALTERNATIVE SITE REGISTER DELETIONS

Alternative Site Number: AS (D) 13

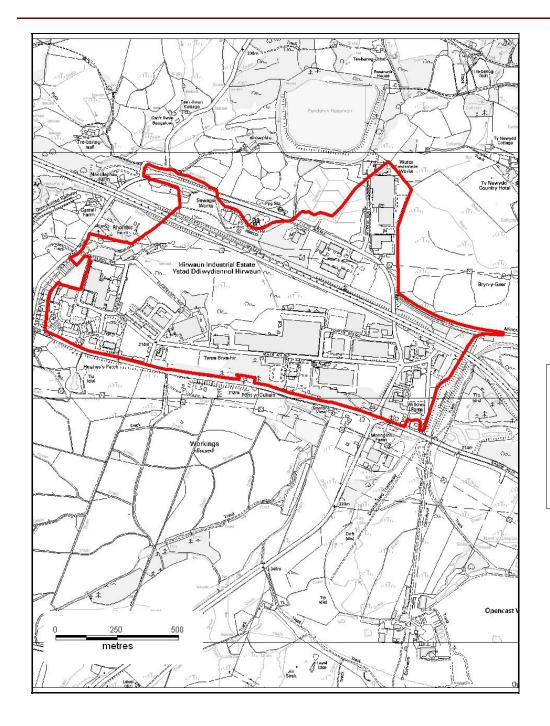
LDP Allocation: NSA 8 - Land South of Hirwaun

Proposed Alternative Use: Delete Site

Ν

Settlement: Hirwaun

Grid Reference: E 295124 N 205234



ALTERNATIVE SITE REGISTER

DELETIONS

Alternative Site Number: AS (D) 14

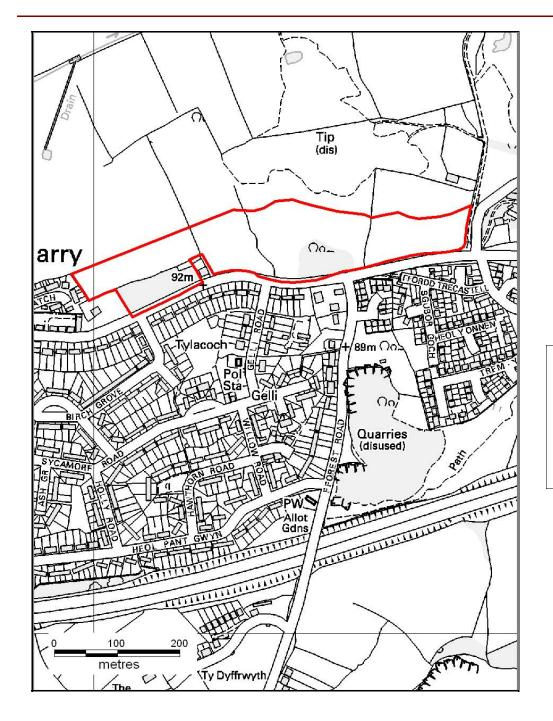
LDP Allocation: Policy CS 9 - Waste Management, Hirwaun Industrial Estate.

Proposed Alternative Use: Delete Site

Settlement: Hirwaun

N Grid Reference:

erence: E 293627 N 206415



ALTERNATIVE SITE REGISTER DELETIONS

Alternative Site Number: AS (D) 15

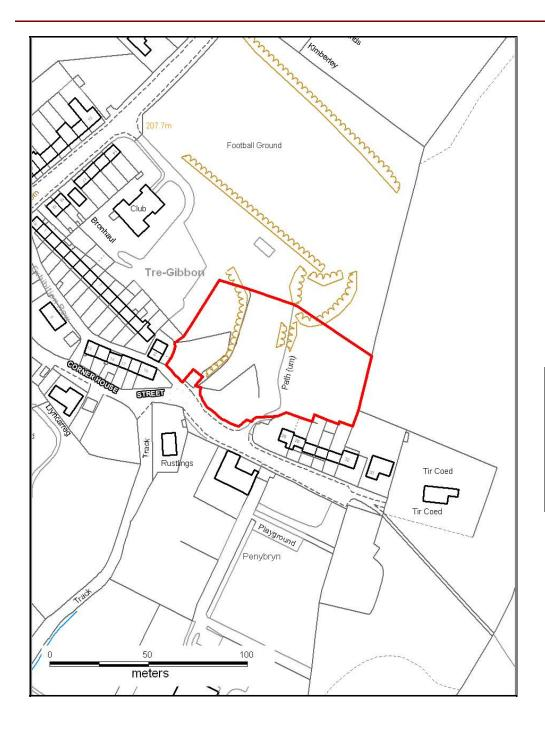
LDP Allocation: SSA 10.13 - West of Llechau

Proposed Alternative Use: Delete Site

N

Settlement: Llanharry

Grid Reference: E 301280 N 180644



ALTERNATIVE SITE REGISTER

DELETIONS

Alternative Site Number: AS (D) 16

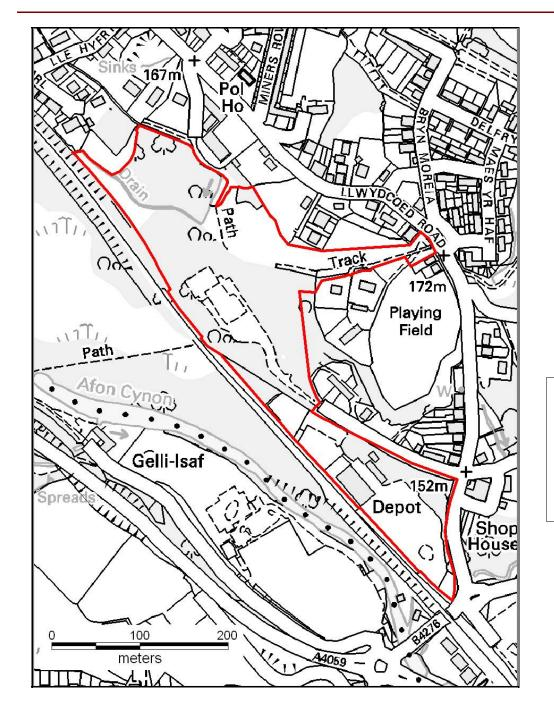
LDP Allocation: NSA 9.3 - Land South East of Llwydcoed Community Centre

Proposed Alternative Use: Delete Site

Settlement: Llwydcoed

N A

Grid Reference: E 299382 N 205063



ALTERNATIVE SITE REGISTER

DELETIONS

Alternative Site Number: AS (D) 17

> LDP Allocation: NSA 9.4 - Site including the old brickworks, old dairy and tipped land rear of Birchwood

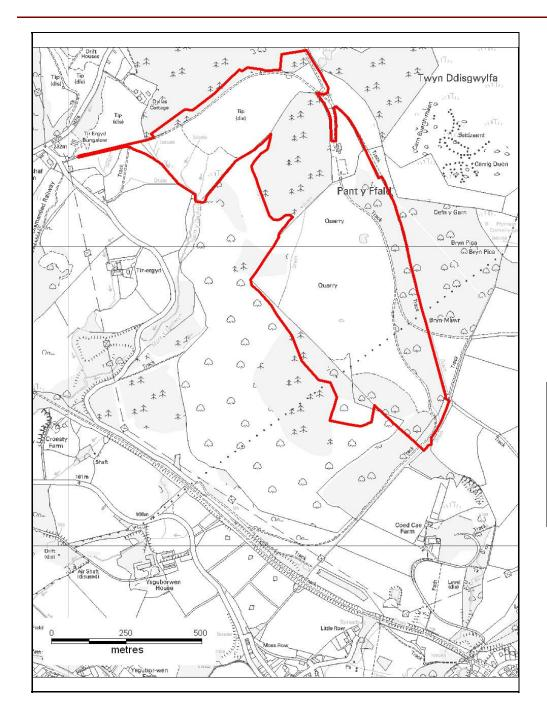
Proposed Alternative Use: Delete Site

Ν

Settlement: Llwydcoed

Grid Reference: E 306880

N 186028



ALTERNATIVE SITE REGISTER DELETIONS

Alternative Site Number: AS (D) 18

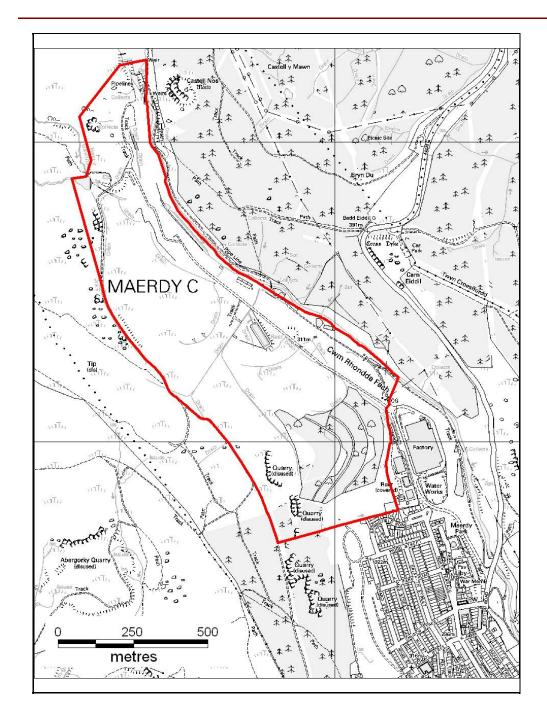
LDP Allocation: CS 9.1 - Land at Bryn Pica (including landfilling of residual wastes)

Proposed Alternative Use: Delete Site

N

Settlement: Llwydcoed

Grid Reference: E 300906 N 204989



ALTERNATIVE SITE REGISTER DELETIONS

Alternative Site Number: AS (D) 19

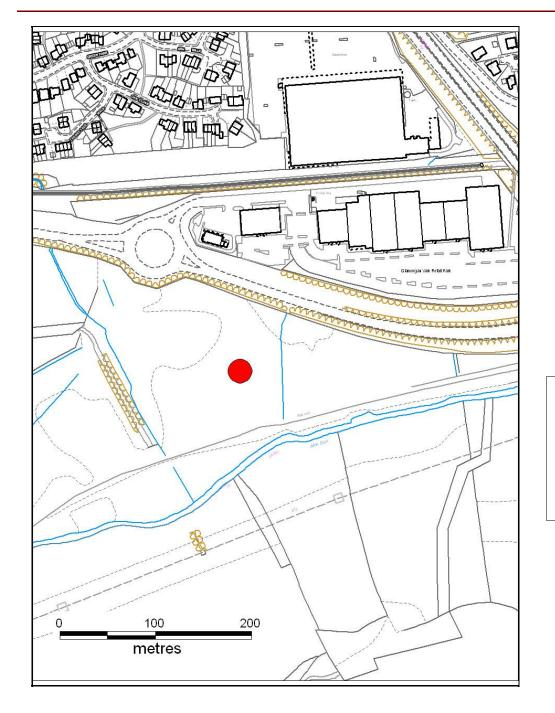
LDP Allocation: Land at former Maerdy Colliery Site

Proposed Alternative Use: Delete Site

N

Settlement: Maerdy

Grid Reference: E 296666 N 199469



ALTERNATIVE SITE REGISTER

DELETIONS

Alternative Site Number: AS (D) 20

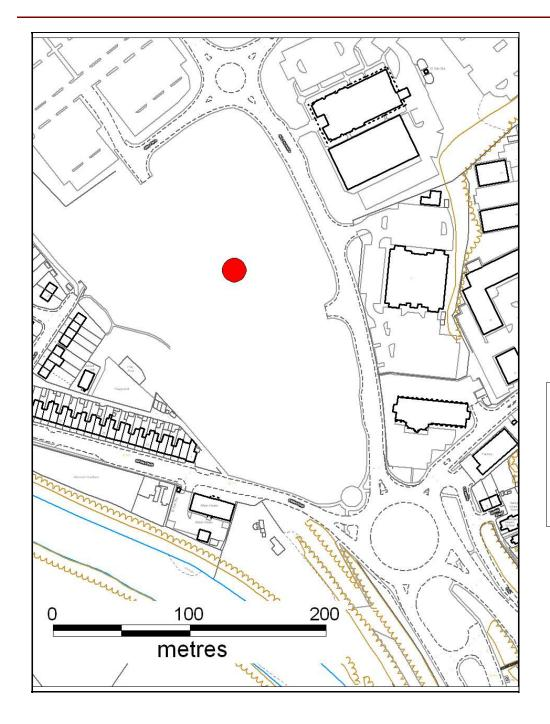
LDP Allocation: Policy SSA 20.1 - Park and Ride / Park & Share Provision, Mwyndy / Talbot Green

Proposed Alternative Use: Delete Site

Ν

Settlement: Mwyndy

Grid Reference: E 304475 N 182359



ALTERNATIVE SITE REGISTER

DELETIONS

Alternative Site Number: AS (D) 21

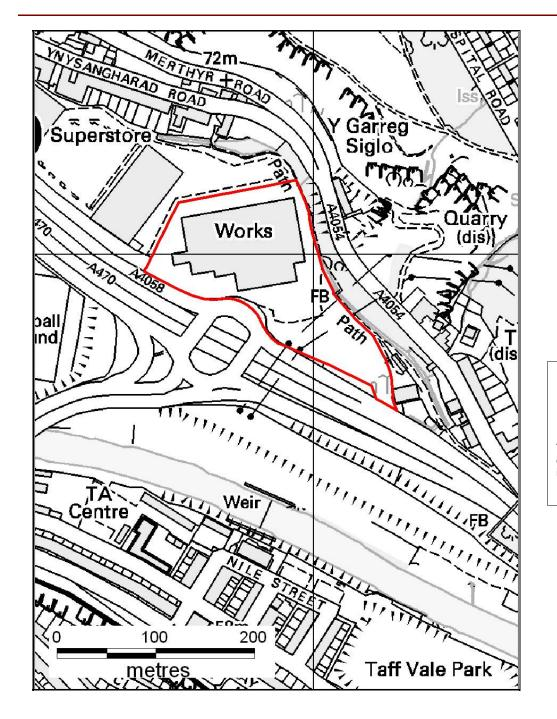
LDP Allocation: Policy SSA 20.2 - Park and Ride / Park & Share Provision , Land South of Makro, Parc Nantgarw

Proposed Alternative Use: Delete Site

N

Settlement: Pontypridd

Grid Reference: E 311738 N 185680



ALTERNATIVE SITE REGISTER

DELETIONS

Alternative Site Number: AS (D) 22

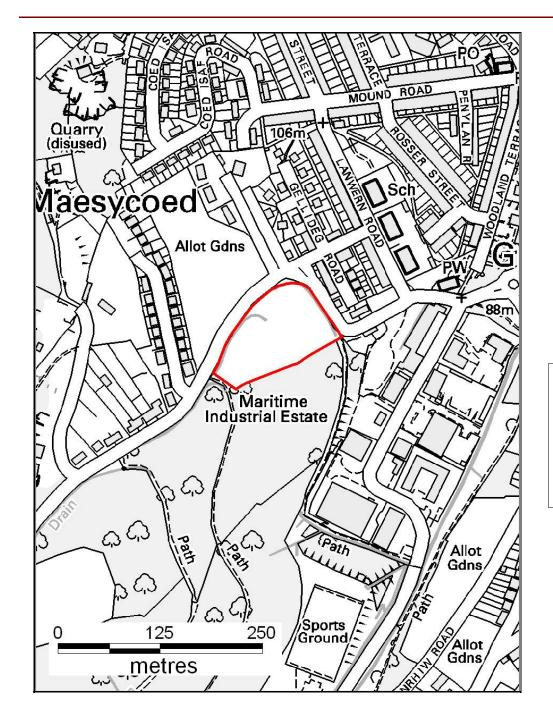
LDP Allocation: SSA 15.1 - Land adjacent to Pontypridd Retail Park

Proposed Alternative Use: Delete Site

Settlement: Pontypridd

N A

Grid Reference: E 307956 N 189958



ALTERNATIVE SITE REGISTER

DELETIONS

Alternative Site Number: AS (D) 23

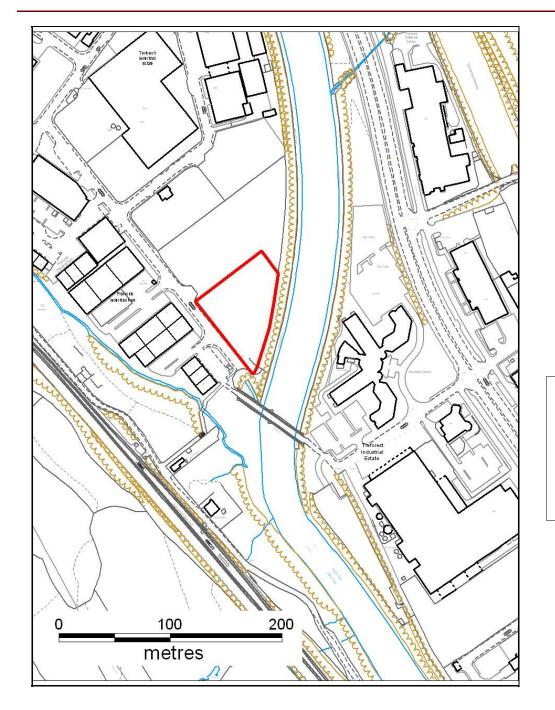
LDP Allocation: SSA 10.18 - Gelliwion Reclamation, Pontypridd

Proposed Alternative Use: Delete Site

Settlement: Pontypridd

N

Grid Reference: E 306461 N 189547



ALTERNATIVE SITE REGISTER

DELETIONS

Alternative Site Number: AS (D) 24

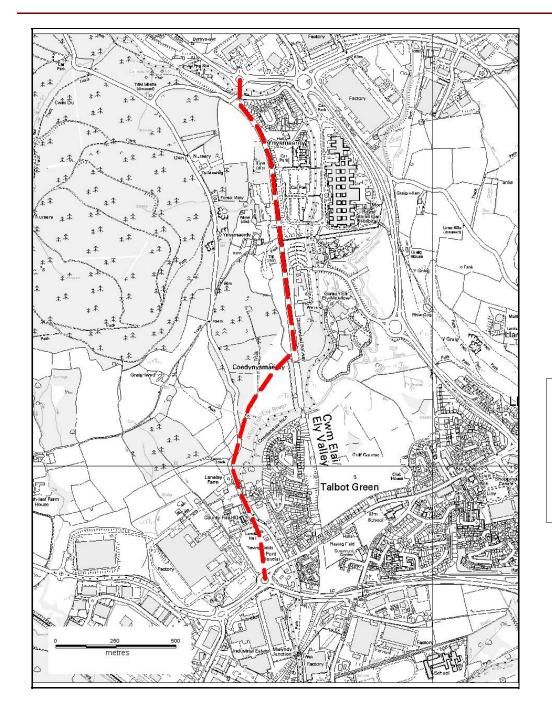
LDP Allocation: Policy SSA 25 - Provision of Community Recycling Facilities, Treforest Industrial Estate.

Proposed Alternative Use: Delete Site

Ν

Settlement: Pontypridd

Grid Reference: E 310703 N 186465



ALTERNATIVE SITE REGISTER

DELETIONS

Alternative Site Number: AS (D) 25

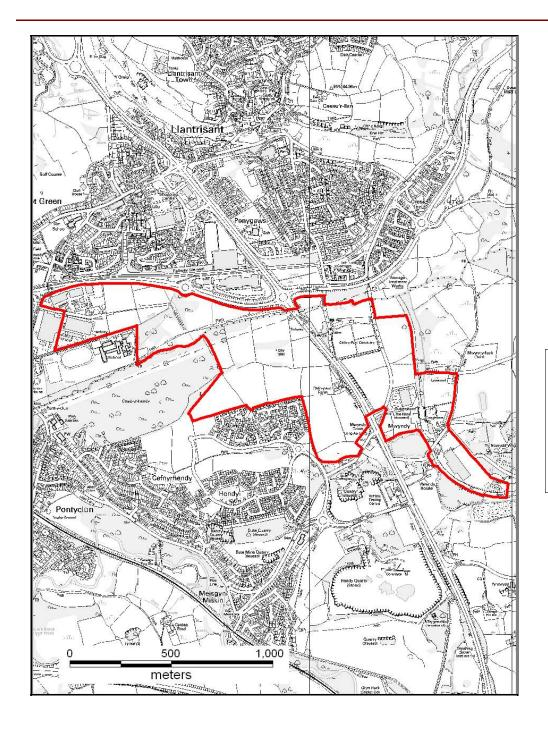
LDP Allocation: The Ynysmaerdy to Talbot Green Relief Road.Policy (CS8.3 Transportation)

Proposed Alternative Use: Delete Site

Ν

Settlement: Talbot Green

Grid Reference: E 303408 N 183620



ALTERNATIVE SITE REGISTER DELETIONS

Alternative Site Number: AS (D) 26

LDP Allocation: SSA 8 - Mwyndy / Talbot Green Area

Proposed Alternative Use: Delete Site

Settlement: Talbot Green

M Grid Reference: E 304826 N 181979



ALTERNATIVE SITE REGISTER

DELETIONS

Alternative Site Number: AS (D) 27

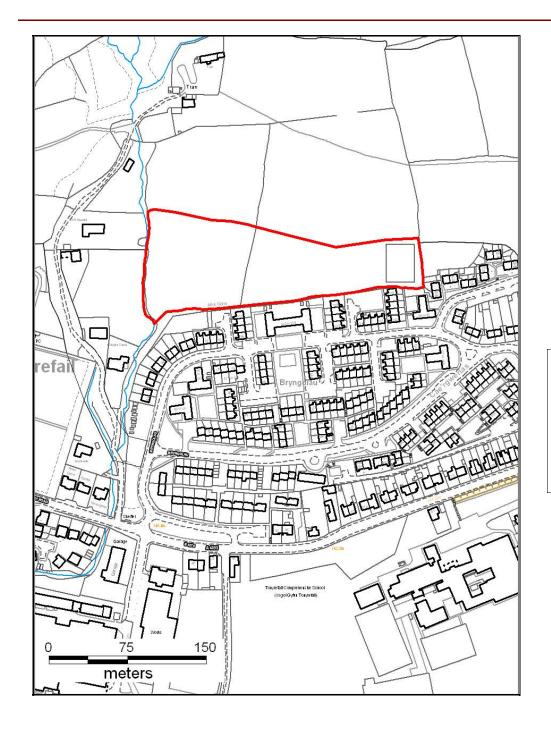
LDP Allocation: SSA 10.5 - Site of the former Hillside Club, Tonyrefail

Proposed Alternative Use: Delete Site

Settlement: Tonyrefail

N

Grid Reference: E 301592 N 188832



ALTERNATIVE SITE REGISTER DELETIONS

Alternative Site Number: AS (D) 28

LDP Allocation: SSA 10.4 - Bryngolau, Tonyrefail

Proposed Alternative Use: Delete Site

Ν

Settlement: Tonyrefail

Grid Reference: E 300076 N 188273



ALTERNATIVE SITE REGISTER DELETIONS

Alternative Site Number: AS (D) 29

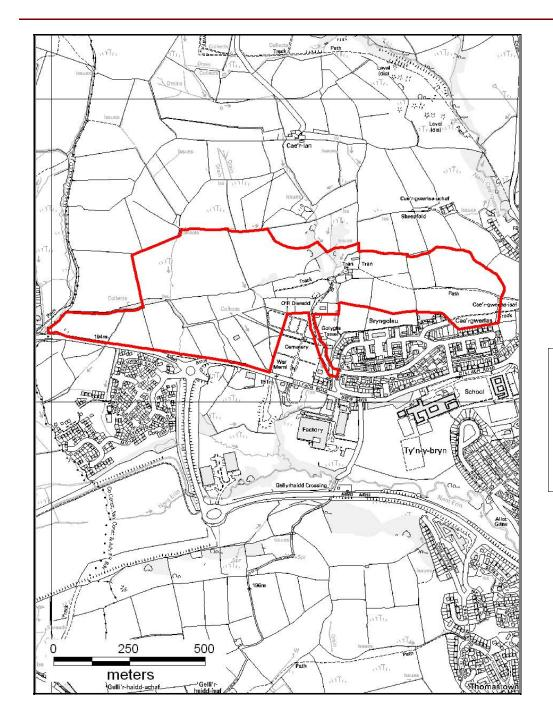
LDP Allocation: SSA 10.3 - Collena Farm, Tonyrefail

Proposed Alternative Use: Delete Site

N

Settlement: Tonyrefail

Grid Reference: E 299740 N 188327



ALTERNATIVE SITE REGISTER DELETIONS

Alternative Site Number: AS (D) 30

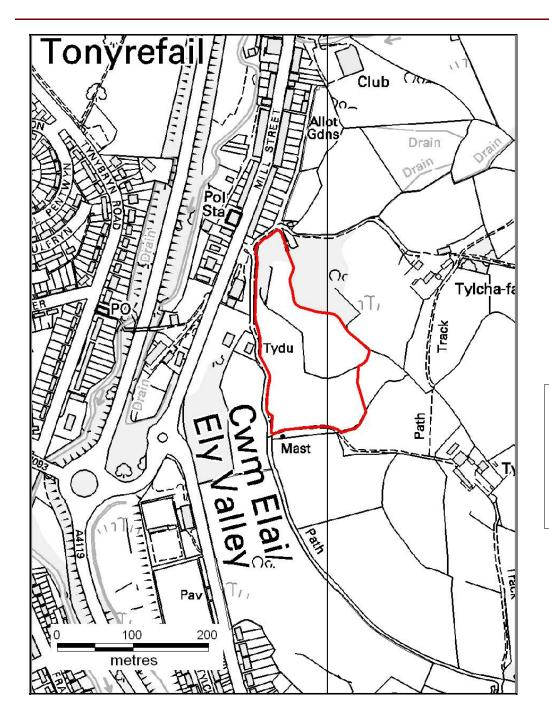
LDP Allocation: SSA 10.2 - Trane Farm, Tonyrefail

Proposed Alternative Use: Delete Site

N

Settlement: Tonyrefail

Grid Reference: E 301439 N 188712



ALTERNATIVE SITE REGISTER

DELETIONS

Alternative Site Number: AS (D) 31

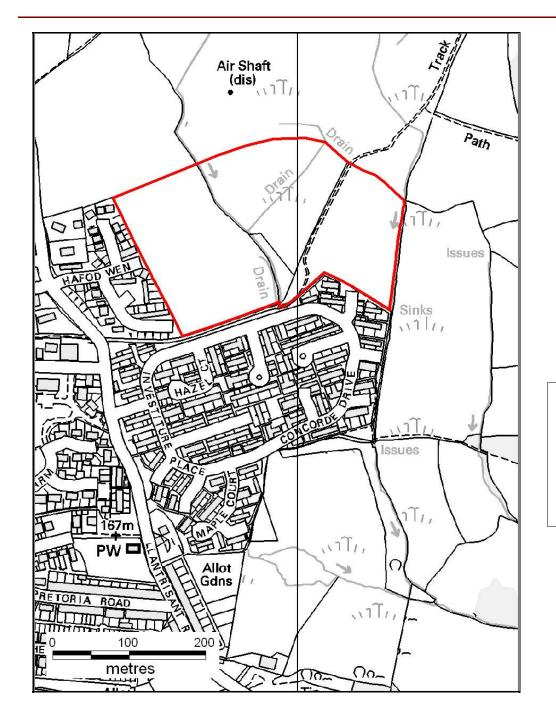
LDP Allocation: SSA 10.9 - Land part of Tylcha Ganol Farm, south of Mill Street, Tonyrefail

Proposed Alternative Use: Delete Site

Ν

Settlement: Tonyrefail

Grid Reference: E 301000 N 187584



ALTERNATIVE SITE REGISTER

DELETIONS

Alternative Site Number: AS (D) 32

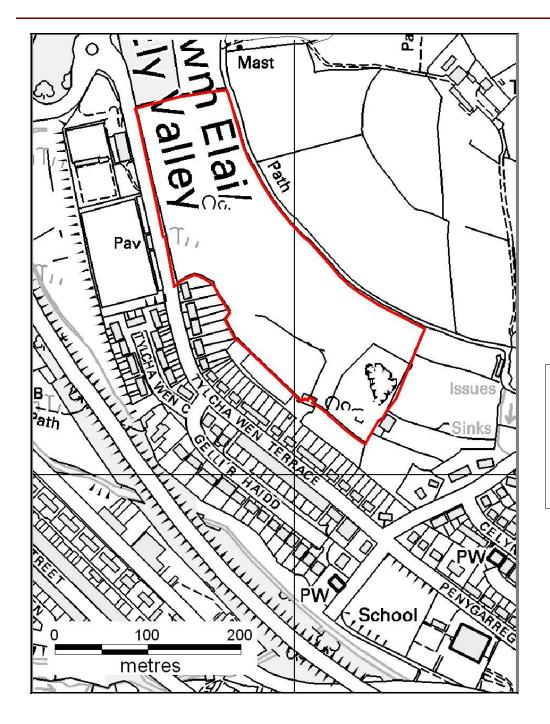
LDP Allocation: SSA 10.10 - Land east of Hafod Wen and north of Concorde Drive, Tonyrefail

Proposed Alternative Use: Delete Site

Ν

Settlement: Tonyrefail

Grid Reference: E 301985 N 188732



ALTERNATIVE SITE REGISTER

DELETIONS

Alternative Site Number: AS (D) 33

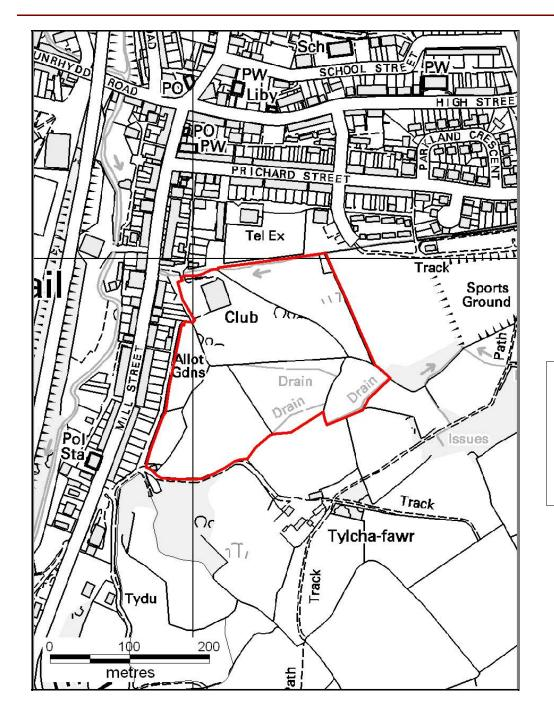
LDP Allocation: SSA 10.8 - Land rear of Tylcha Wen Terrace, Tonyrefail

Proposed Alternative Use: Delete Site

Settlement: Tonyrefail

N

Grid Reference: E 300995 N 187223



ALTERNATIVE SITE REGISTER

DELETIONS

Alternative Site Number: AS (D) 34

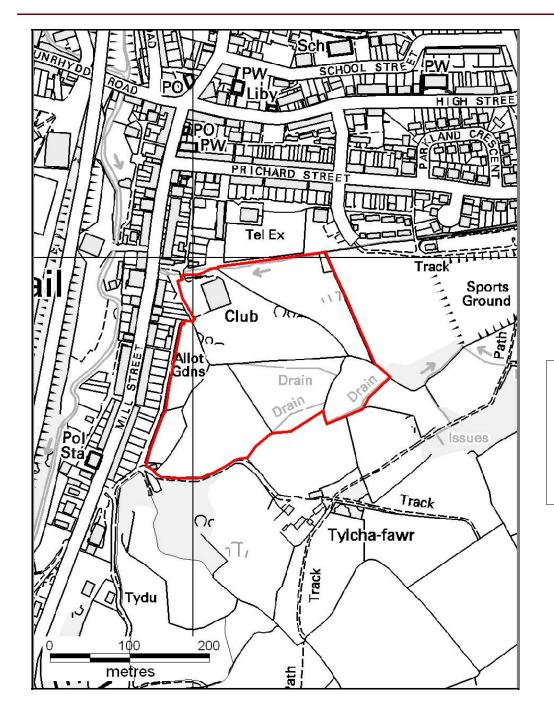
LDP Allocation: SSA 10.6 - Land east of Mill Street, Tonyrefail

Proposed Alternative Use: Delete Site

Settlement: Tonyrefail

N

Grid Reference: E 301128 N 187858



ALTERNATIVE SITE REGISTER

DELETIONS

Alternative Site Number: AS (D) 35

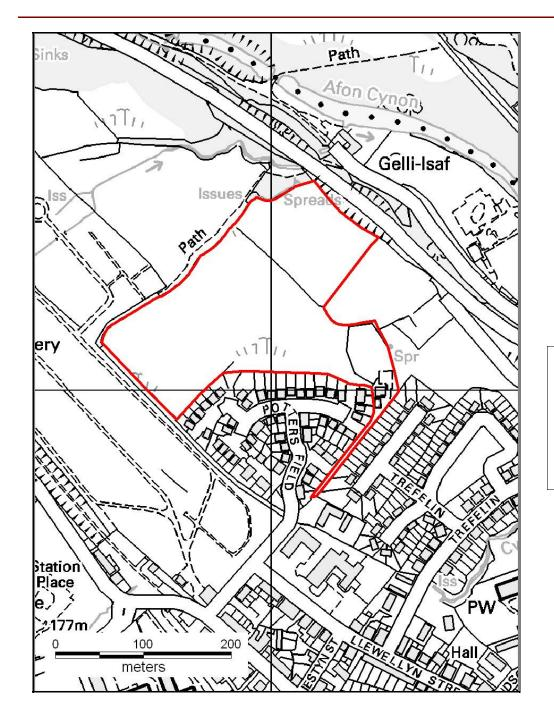
LDP Allocation: SSA 15.3 - Land east of Mill Street, Tonyrefail

Proposed Alternative Use: Delete Site

Settlement: Tonyrefail

N

Grid Reference: E 301128 N 187858



ALTERNATIVE SITE REGISTER DELETIONS

Alternative Site Number: AS (D) 36

LDP Allocation: NSA 9.5 - Tegfan Farm, Potters Field

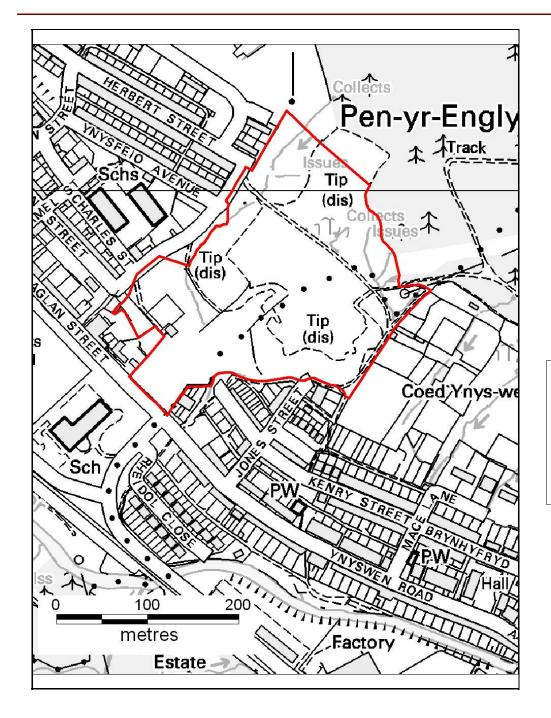
Proposed Alternative Use: Delete Site

Ν

Settlement: Trecynon

Grid Reference: E 298976

N 204058



ALTERNATIVE SITE REGISTER

DELETIONS

Alternative Site Number: AS (D) 37

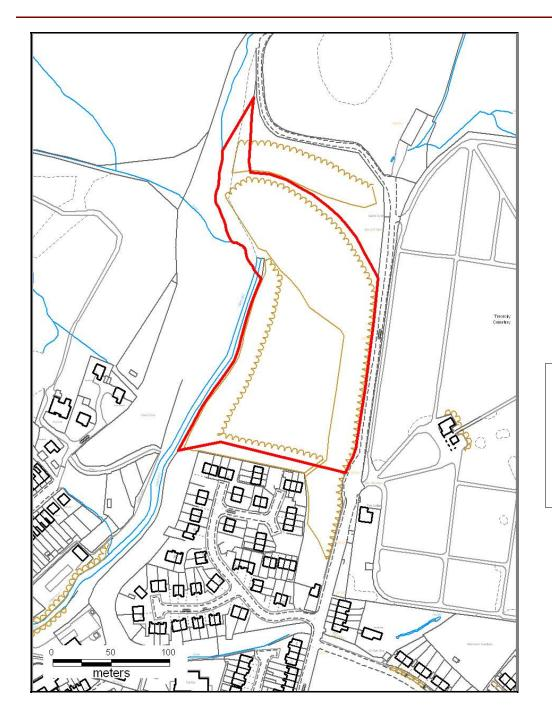
LDP Allocation: NSA 9.16 - Land at the end of Ynysfeio Avenue

Proposed Alternative Use: Delete Site

Settlement: Treherbert

N

Grid Reference: E 294704 N 197921



ALTERNATIVE SITE REGISTER

DELETIONS

Alternative Site Number: AS (D) 38

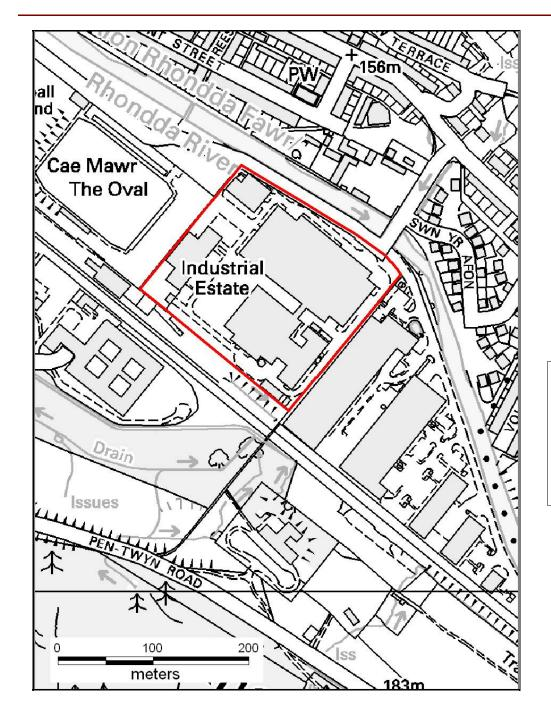
LDP Allocation: NSA 9.18 - Site off Cemetery Road, Treorchy

Proposed Alternative Use: Delete Site

Settlement: Treorchy

N

Grid Reference: E 295644 N 197587



ALTERNATIVE SITE REGISTER

DELETIONS

Alternative Site Number: AS (D) 39

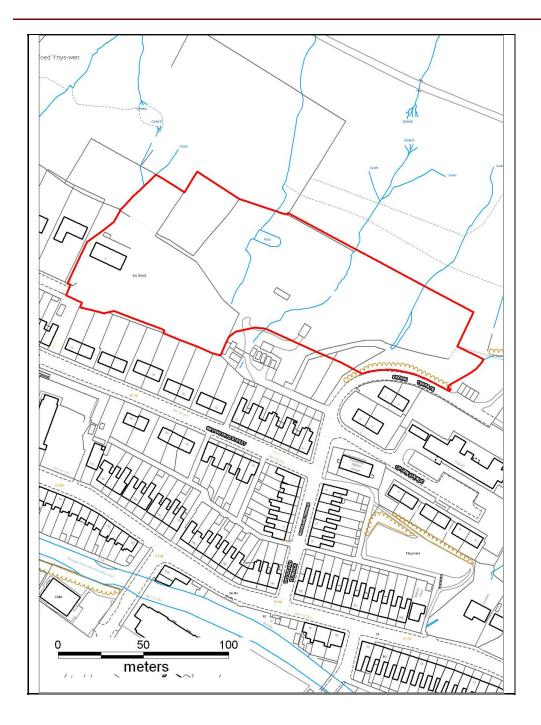
LDP Allocation: NSA 14.4 - Cae Mawr Industrial Estate, Treorchy

Proposed Alternative Use: Delete Site

Settlement: Treorchy

N

Grid Reference: E 296295 N 196317



ALTERNATIVE SITE REGISTER

DELETIONS

Alternative Site Number: AS (D) 40

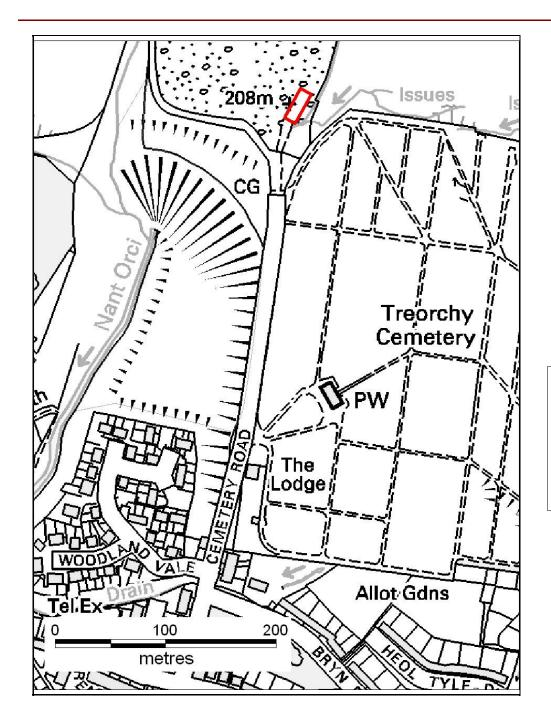
LDP Allocation: NSA 9.17 - Site at the end of Mace Lane, Treorchy

Proposed Alternative Use: Delete Site

Settlement: Treorchy

N

Grid Reference: E 295057 N 197649



ALTERNATIVE SITE REGISTER

DELETIONS

Alternative Site Number: AS (D) 41

LDP Allocation: Treorchy Community Re-cycling Centre, Cemetery Road

Proposed Alternative Use: Delete Site

Settlement: Treorchy

N

Grid Reference: E 295757 N 197722