

ALTERNATIVE SITE REGISTER AMEND RESIDENTIAL SETTLEMENT BOUNDARY

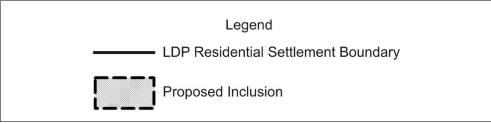
Alternative Site Number: AS (S) 51

Site: Edwards Coaches

Proposed Alternative Use: Include within Residential

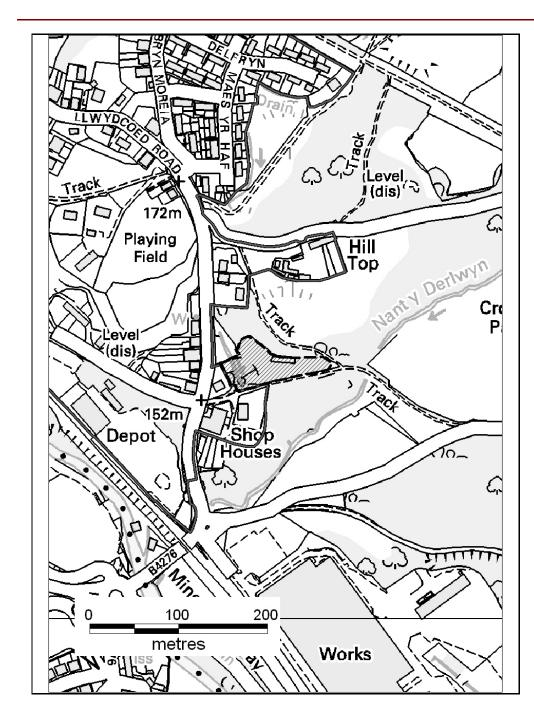
Settlement Boundary

Settlement: Llantwit Fardre





Grid Reference: E 307934 N 185196



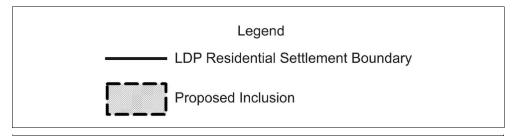
ALTERNATIVE SITE REGISTER AMEND RESIDENTIAL SETTLEMENT BOUNDARY

Alternative Site Number: AS (S) 52

Site: Land adjacent to Windy Ridge

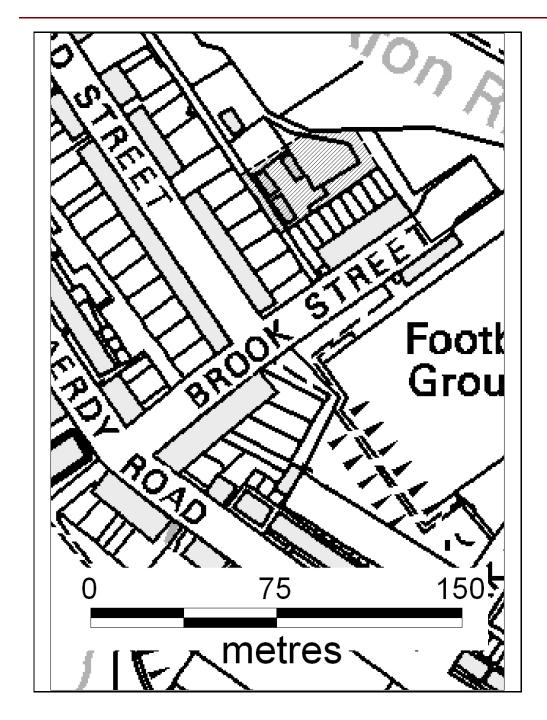
Proposed Alternative Use: Include within Residential Settlement Boundary

Settlement: Llwydcoed





Grid Reference: E 299584 N 204285



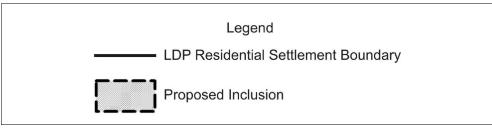
ALTERNATIVE SITE REGISTER AMEND RESIDENTIAL SETTLEMENT BOUNDARY

Alternative Site Number: AS (S) 53

Site: Land rear of Rowley Terrace

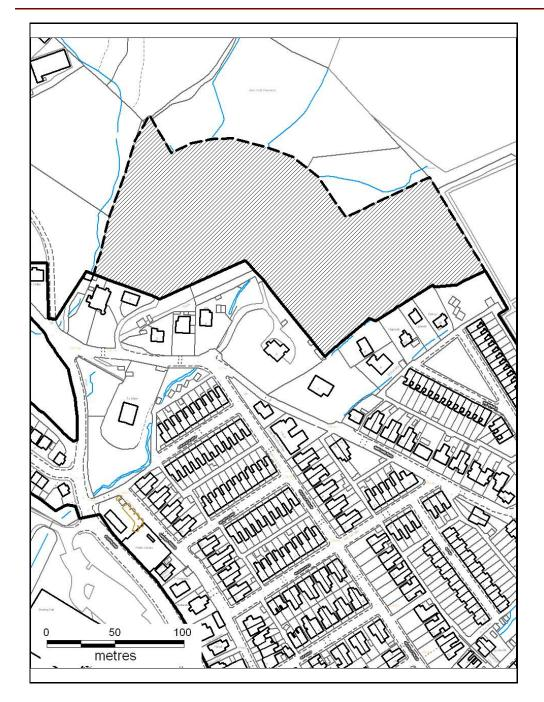
Proposed Alternative Use: Include within Residential Settlement Boundary

Settlement: Maerdy





Grid Reference: E 297648 N 198211




ALTERNATIVE SITE REGISTER AMEND RESIDENTIAL SETTLEMENT BOUNDARY

Alternative Site Number: AS (S) 54

Site: Land at Maes y Dderwen, Aberffrwd

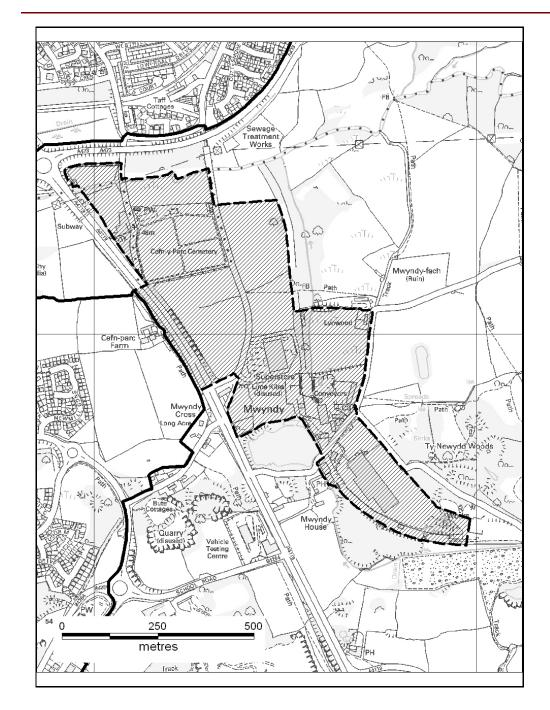
Proposed Alternative Use: Include within Residential Settlement Boundary

Settlement: Mountain Ash





Grid Reference: E 304762 N 199778



ALTERNATIVE SITE REGISTER AMEND RESIDENTIAL SETTLEMENT BOUNDARY

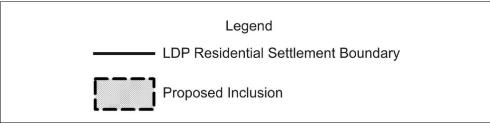
Alternative Site Number: AS (S) 55

Site: Land at Mwyndy

Proposed Alternative Use: Include within Residential

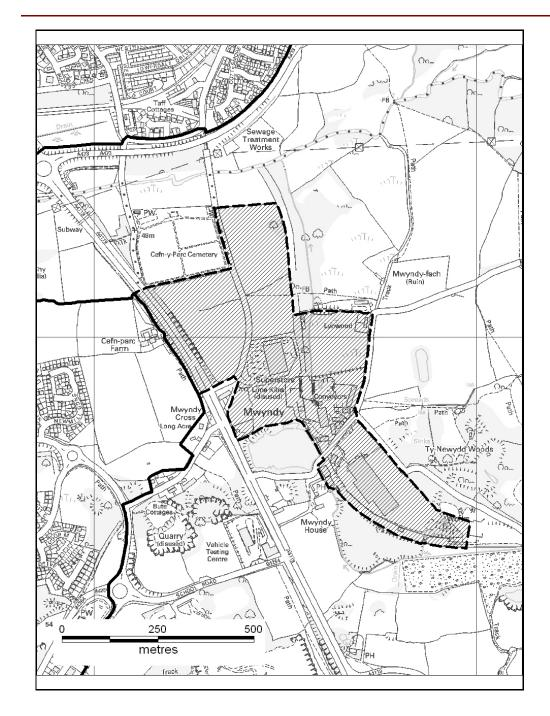
Settlement Boundary

Settlement: Mwyndy





Grid Reference: E 305452 N 181947



ALTERNATIVE SITE REGISTER AMEND RESIDENTIAL SETTLEMENT BOUNDARY

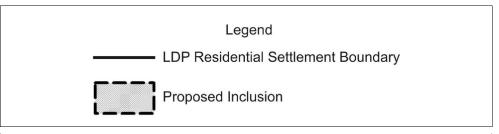
Alternative Site Number: AS (S) 56

Site: Land at Mwyndy

Proposed Alternative Use: Include within Residential

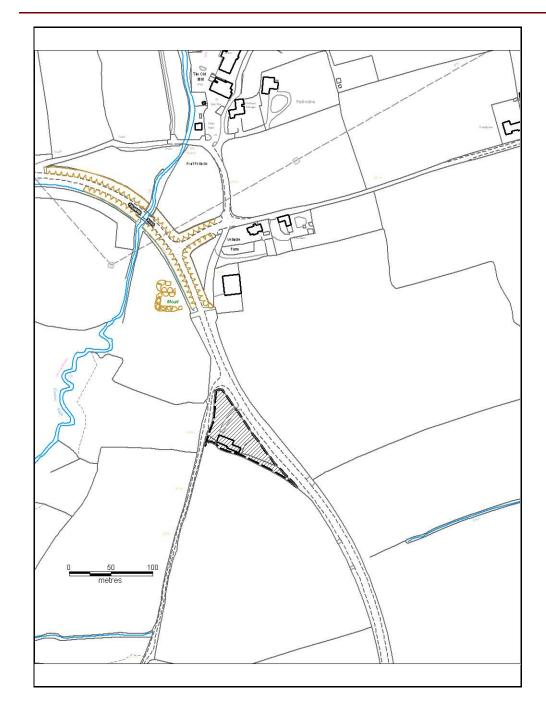
Settlement Boundary

Settlement: Mwyndy





Grid Reference: E 305665 N 181918



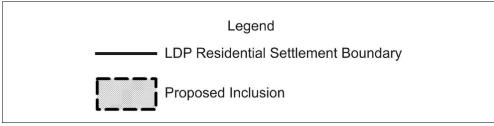
ALTERNATIVE SITE REGISTER AMEND RESIDENTIAL SETTLEMENT BOUNDARY

Alternative Site Number: AS (S) 57

Site: Land at Felindre Road, St. Mary Hill

Proposed Alternative Use: Include within Residential Settlement Boundary

Settlement: Pencoed





Grid Reference: E 297208 N 180983



ALTERNATIVE SITE REGISTER AMEND RESIDENTIAL SETTLEMENT BOUNDARY

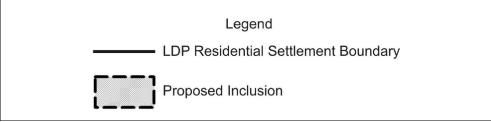
Alternative Site Number: AS (S) 58

Site: Land at Cynon Terrace

Proposed Alternative Use: Include within Residential

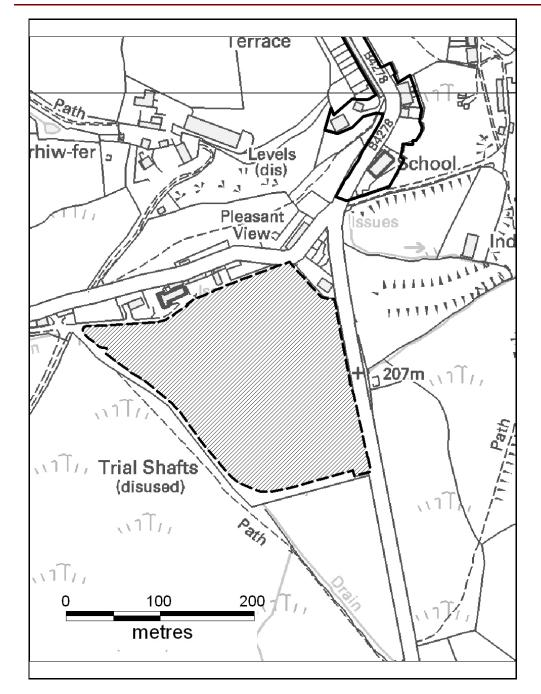
Settlement Boundary

Settlement: Penrhiwceiber





Grid Reference: E 306137 N 197494



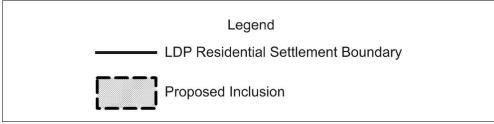
ALTERNATIVE SITE REGISTER AMEND RESIDENTIAL SETTLEMENT BOUNDARY

Alternative Site Number: AS (S) 59

Site: Land at House o'The Trees'

Proposed Alternative Use: Include within Residential Settlement Boundary

Settlement: Penrhiwfer





Grid Reference: E 307934 N 185196



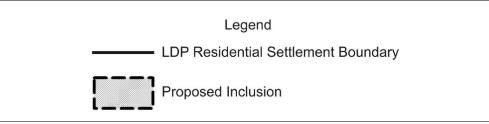
ALTERNATIVE SITE REGISTER AMEND RESIDENTIAL SETTLEMENT BOUNDARY

Alternative Site Number: AS (S) 60

Site: Land at Penywaun

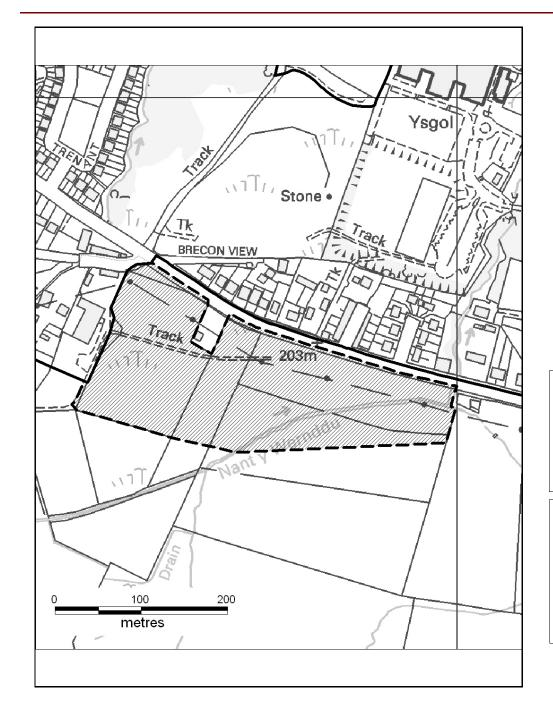
Proposed Alternative Use: Include within Residential Settlement Boundary

Settlement: Penywaun





Grid Reference: E 297462 N 204953



ALTERNATIVE SITE REGISTER AMEND RESIDENTIAL SETTLEMENT BOUNDARY

Alternative Site Number: AS (S) 61

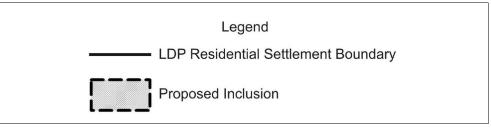
Site: Site 1- land south of Gamlyn

Terrace

Proposed Alternative Use: Include within Residential

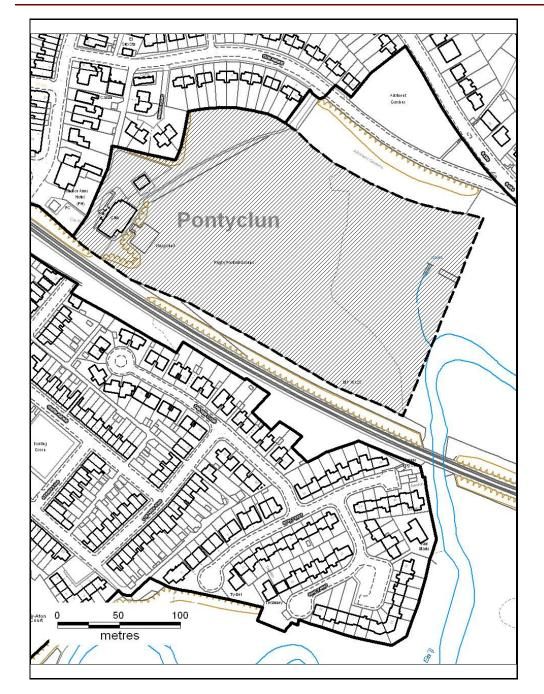
Settlement Boundary

Settlement: Penywaun





Grid Reference: E 296864 N 204639



ALTERNATIVE SITE REGISTER AMEND RESIDENTIAL SETTLEMENT BOUNDARY


Alternative Site Number: AS (S) 62

Site: Rugby Ground

Proposed Alternative Use: Include within Residential

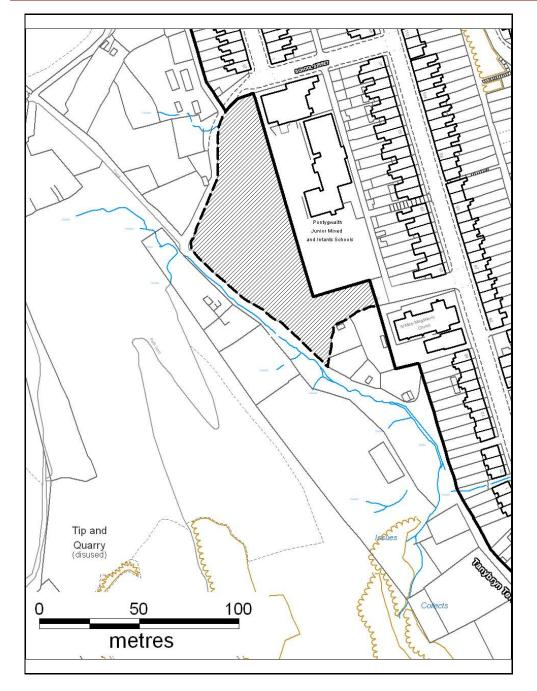
Settlement Boundary

Settlement: Pontyclun





Grid Reference: E 303816 N 181380



ALTERNATIVE SITE REGISTER AMEND RESIDENTIAL SETTLEMENT BOUNDARY

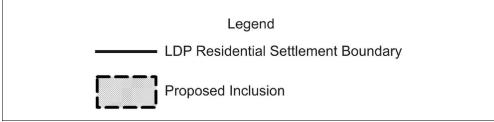
Alternative Site Number: AS (S) 63

Site: Land at School Street

Proposed Alternative Use: Include within Residential

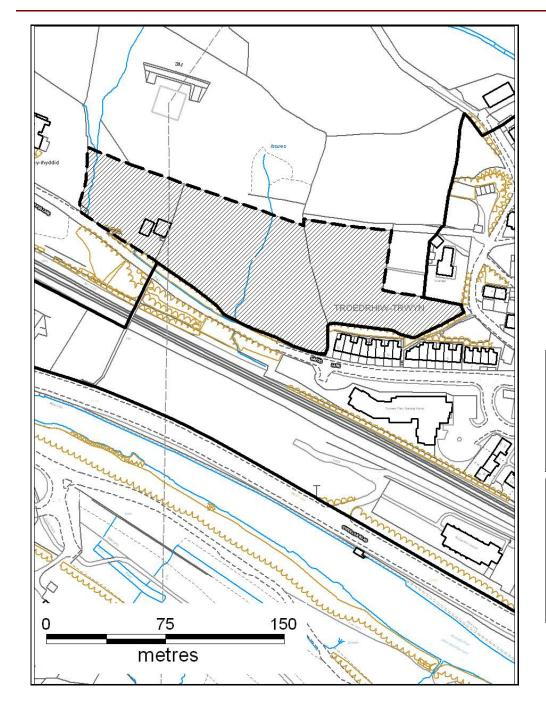
Settlement Boundary

Settlement: Pontygwaith





Grid Reference: E 300860 N 194144




ALTERNATIVE SITE REGISTER AMEND RESIDENTIAL SETTLEMENT BOUNDARY

Alternative Site Number: AS (S) 64

Site: Land at Troedrhiw-Trwyn

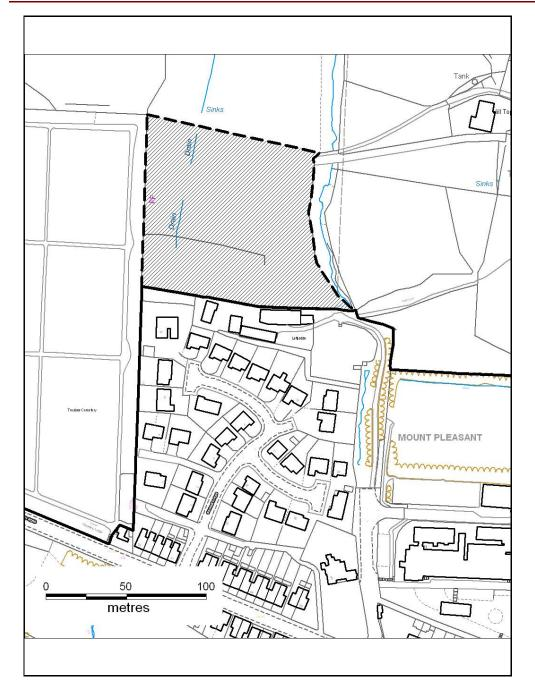
Proposed Alternative Use: Include within Residential Settlement Boundary

Settlement: Pontypridd





Grid Reference: E 305634 N 190957



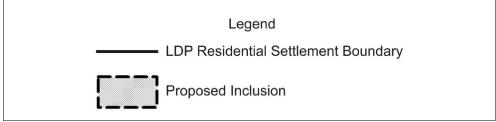
ALTERNATIVE SITE REGISTER AMEND RESIDENTIAL SETTLEMENT BOUNDARY

Alternative Site Number: AS (S) 65

Site: Land at Mount Pleasant

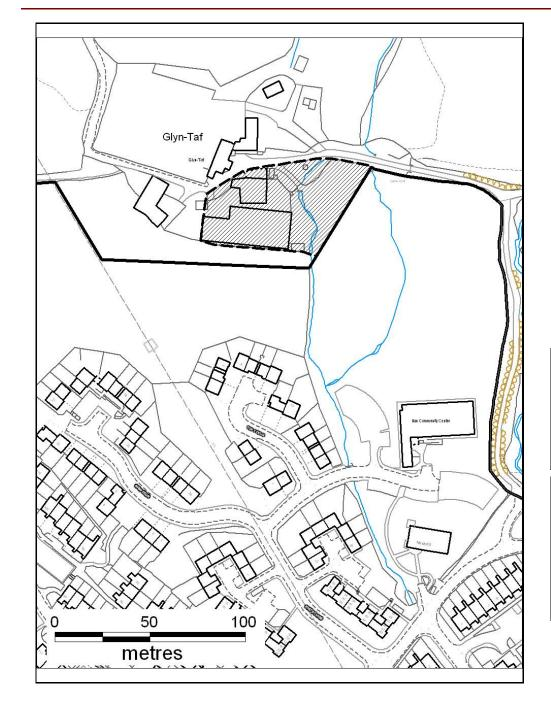
Proposed Alternative Use: Include within Residential Settlement Boundary

Settlement: Porth





Grid Reference: E 301620 N 192045




ALTERNATIVE SITE REGISTER AMEND RESIDENTIAL SETTLEMENT BOUNDARY

Alternative Site Number: AS (S) 66

Site: Land adjacent to Glyn Taff Farm

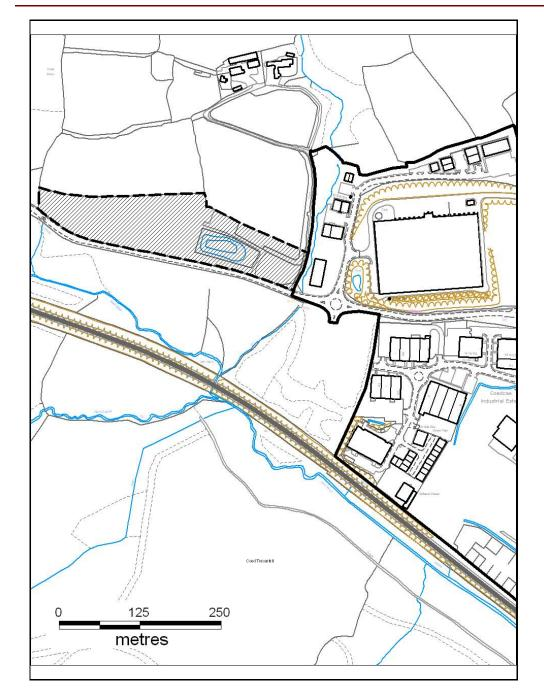
Proposed Alternative Use: Include within Residential Settlement Boundary

Settlement: Rhydyfelin





Grid Reference: E 309373 N 188971



ALTERNATIVE SITE REGISTER AMEND RESIDENTIAL SETTLEMENT BOUNDARY

Alternative Site Number: AS (S) 67

Site: Land at Garth Isaf Farm

Proposed Alternative Use: Include within Residential Settlement Boundary

Settlement: Talbot Green

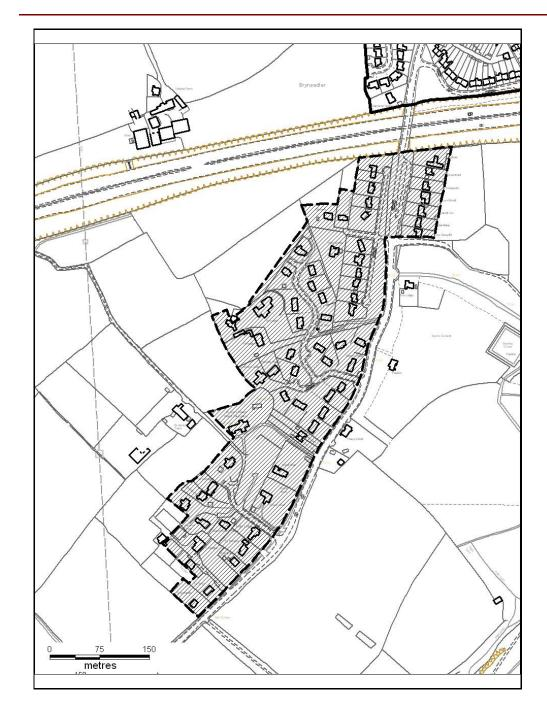
Legend

LDP Residential Settlement Boundary

Proposed Inclusion



Grid Reference: E 302212 N 182653



ALTERNATIVE SITE REGISTER AMEND RESIDENTIAL SETTLEMENT BOUNDARY

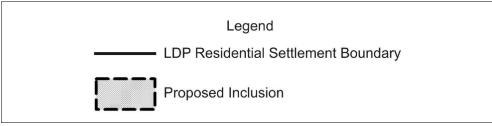
Alternative Site Number: AS (S) 68

Site: Talygarn

Proposed Alternative Use: Include within Residential

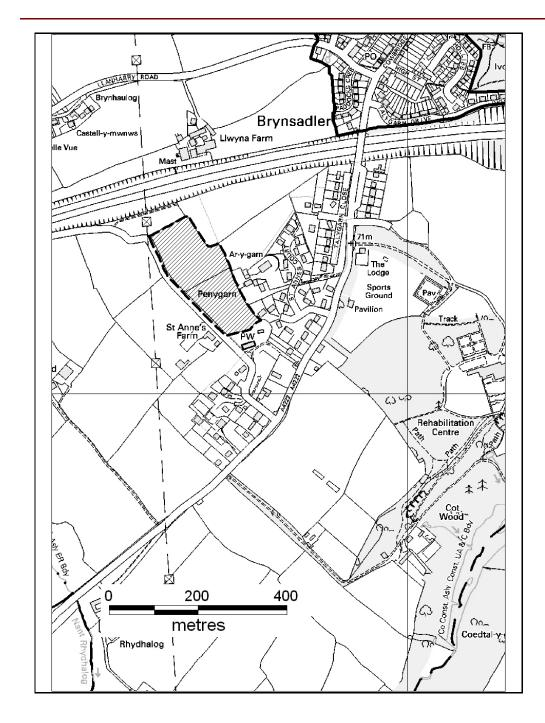
Settlement Boundary

Settlement: Talygarn





Grid Reference: E 302744 N 180176



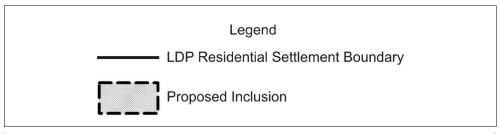
ALTERNATIVE SITE REGISTER AMEND RESIDENTIAL SETTLEMENT BOUNDARY

Alternative Site Number: AS (S) 69

Site: Land at Talygarn

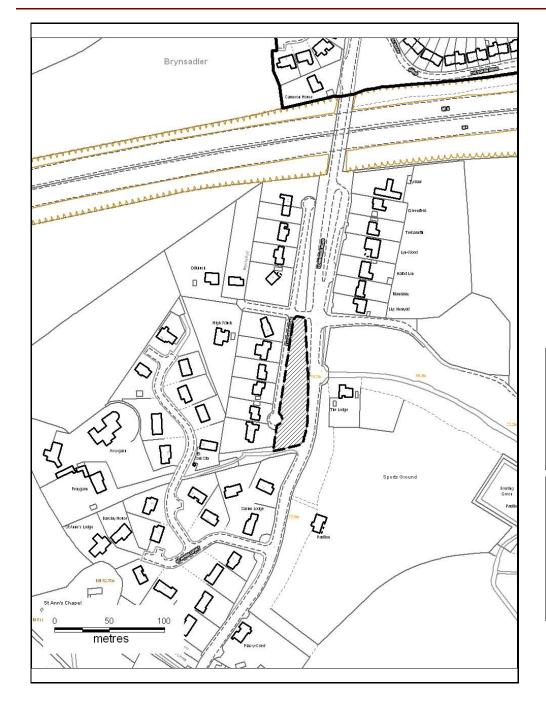
Proposed Alternative Use: Include within Residential Settlement Boundary

Settlement: Talygarn





Grid Reference: E 302542 N 180264



ALTERNATIVE SITE REGISTER AMEND RESIDENTIAL SETTLEMENT BOUNDARY


Alternative Site Number: AS (S) 70

Site: Land at Talygarn Close

Proposed Alternative Use: Site to be included in Residential

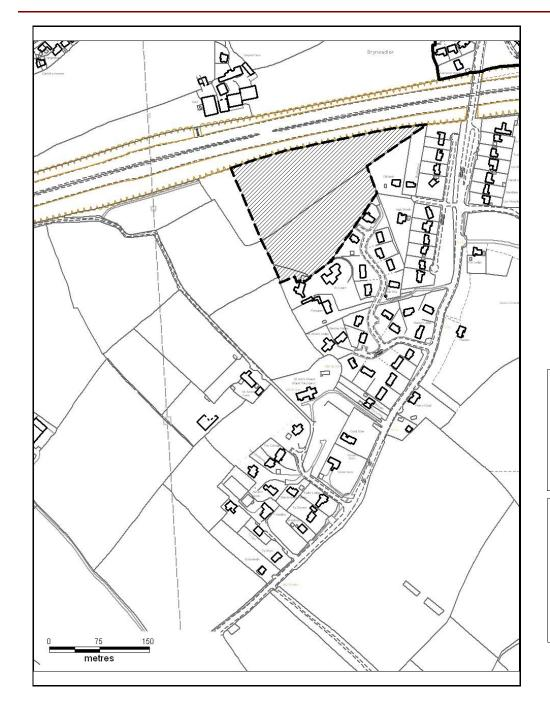
Settlement Boundary for Talygarn

Settlement: Talygarn





Grid Reference: E 302847 N 180328



ALTERNATIVE SITE REGISTER AMEND RESIDENTIAL SETTLEMENT BOUNDARY

Alternative Site Number: AS (S) 71

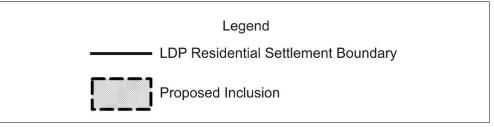
Site: Land south of the M4, north of St

Annes Court

Proposed Alternative Use: Site to be included in Residential

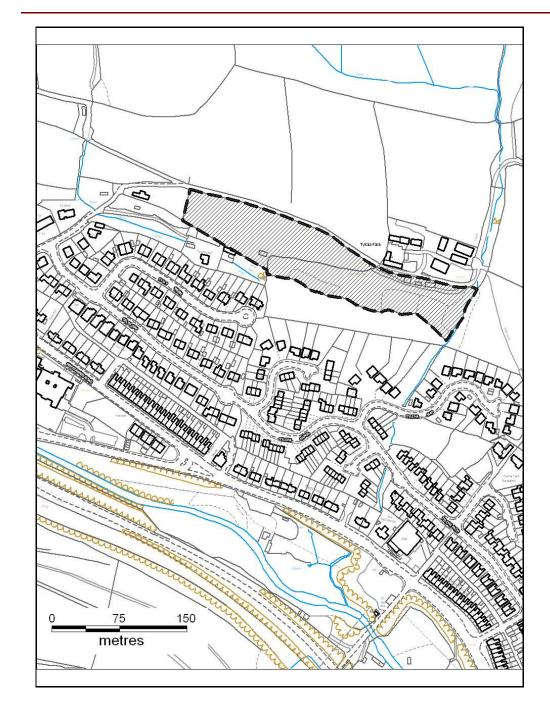
Settlement Boundary for Talygarn

Settlement: Talygarn





Grid Reference: E 302675 N 180393



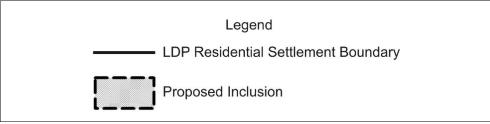
ALTERNATIVE SITE REGISTER AMEND RESIDENTIAL SETTLEMENT BOUNDARY

Alternative Site Number: AS (S) 72

Site: Land at Tylcha Fach

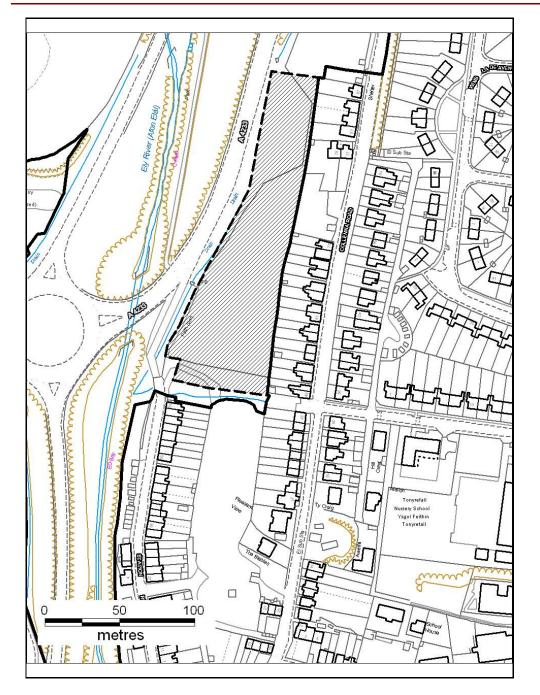
Proposed Alternative Use: Include within Residential Settlement Boundary

Settlement: Tonyrefail





Grid Reference: E 301303 N 187021




ALTERNATIVE SITE REGISTER AMEND RESIDENTIAL SETTLEMENT BOUNDARY

Alternative Site Number: AS (S) 73

Site: Land to the North of Station Road

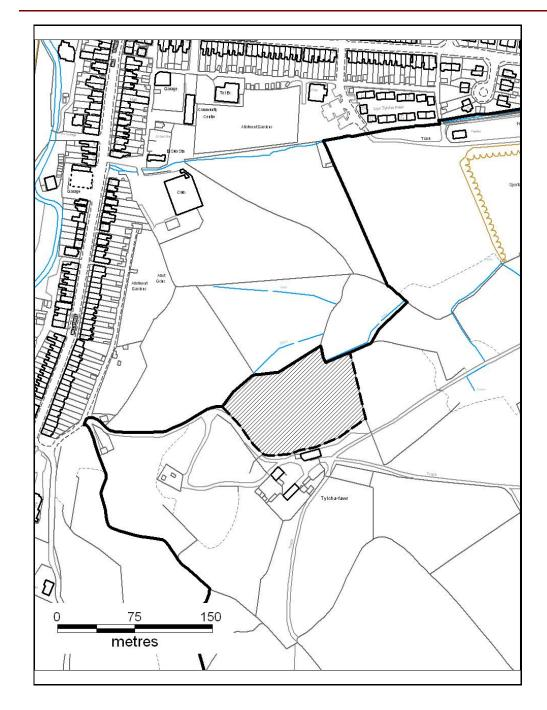
Proposed Alternative Use: Include within Residential Settlement Boundary

Settlement: Tonyrefail





Grid Reference: E 301020 N 188537



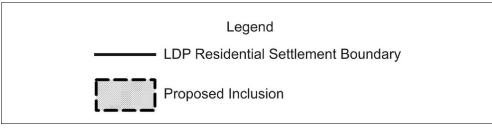
ALTERNATIVE SITE REGISTER AMEND RESIDENTIAL SETTLEMENT BOUNDARY

Alternative Site Number: AS (S) 74

Site: Land off Mill Street

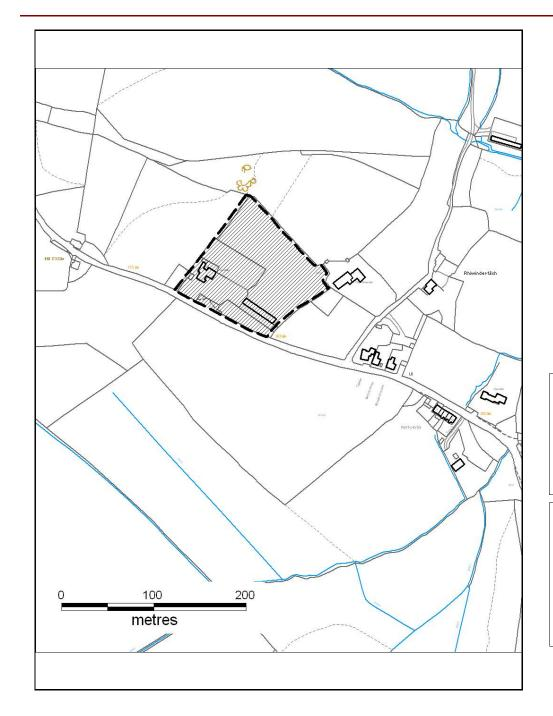
Proposed Alternative Use: Include within Residential Settlement Boundary

Settlement: Tonyrefail





Grid Reference: E 301134 N 187759



ALTERNATIVE SITE REGISTER AMEND RESIDENTIAL SETTLEMENT BOUNDARY

Alternative Site Number: AS (S) 75

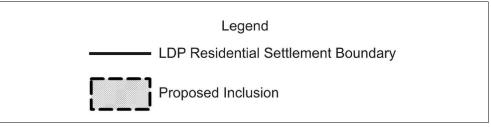
Site: Land at Glyndale / Rhiwinder Fach,

Pant y Brad

Proposed Alternative Use: Include within Residential

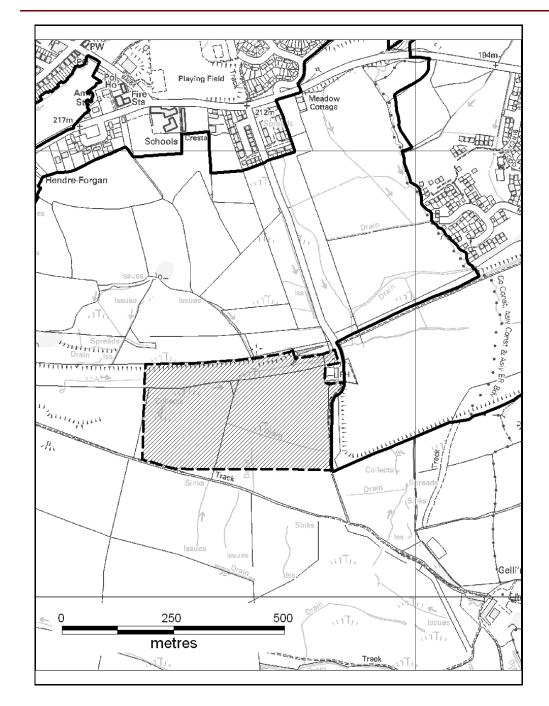
Settlement Boundary

Settlement: Tonyrefail





Grid Reference: E 302292 N 187957




ALTERNATIVE SITE REGISTER AMEND RESIDENTIAL SETTLEMENT BOUNDARY

Alternative Site Number: AS (S) 76

Site: Land at Parc Eirin

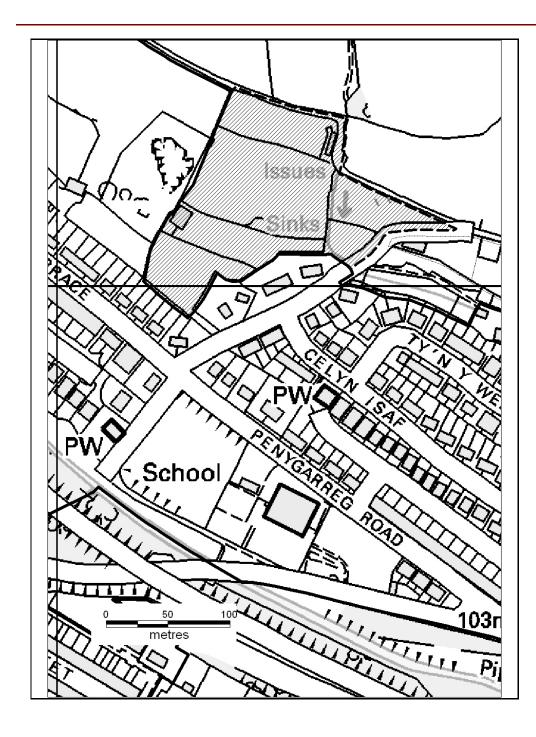
Proposed Alternative Use: Include within Residential Settlement Boundary

Settlement: Tonyrefail





Grid Reference: E 298613 N 187418



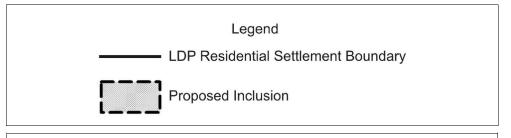
ALTERNATIVE SITE REGISTER AMEND RESIDENTIAL SETTLEMENT BOUNDARY

Alternative Site Number: AS (S) 77

Site: Land rear of Tylcha Wen Terrace

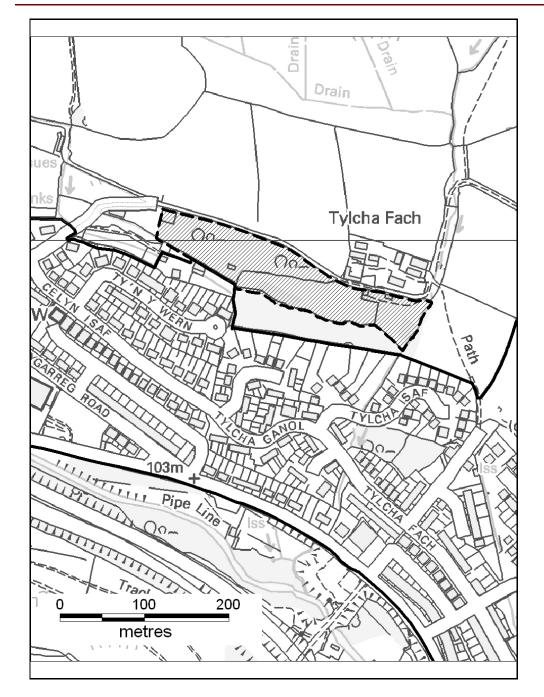
Proposed Alternative Use: Include within Residential Settlement Boundary

Settlement: Tonyrefail





Grid Reference: E 301194 N 187067




ALTERNATIVE SITE REGISTER AMEND RESIDENTIAL SETTLEMENT BOUNDARY

Alternative Site Number: AS (S) 78

Site: Land at Tylcha Fach, Tonyrefail

Proposed Alternative Use: Include within Residential Settlement Boundary

Settlement: Tonyrefail





Grid Reference: E 301496 N 186953




ALTERNATIVE SITE REGISTER AMEND RESIDENTIAL SETTLEMENT BOUNDARY

Alternative Site Number: AS (S) 79

Site: Land rear of 53 The Avenue

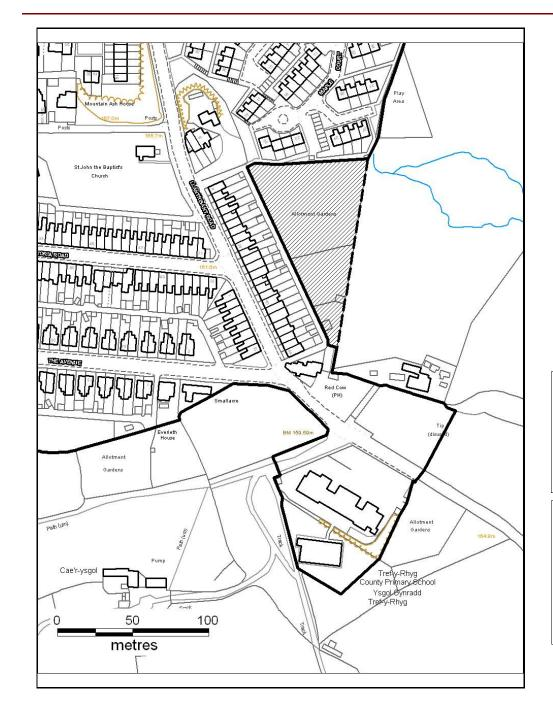
Proposed Alternative Use: Include within Residential Settlement Boundary

Settlement: Tonyrefail





Grid Reference: E 301632 N 188090



ALTERNATIVE SITE REGISTER AMEND RESIDENTIAL SETTLEMENT BOUNDARY

Alternative Site Number: AS (S) 80

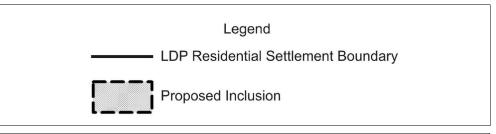
Site: Land to the rear of 8 - 54

Llantrisant Road

Proposed Alternative Use: Include within Residential

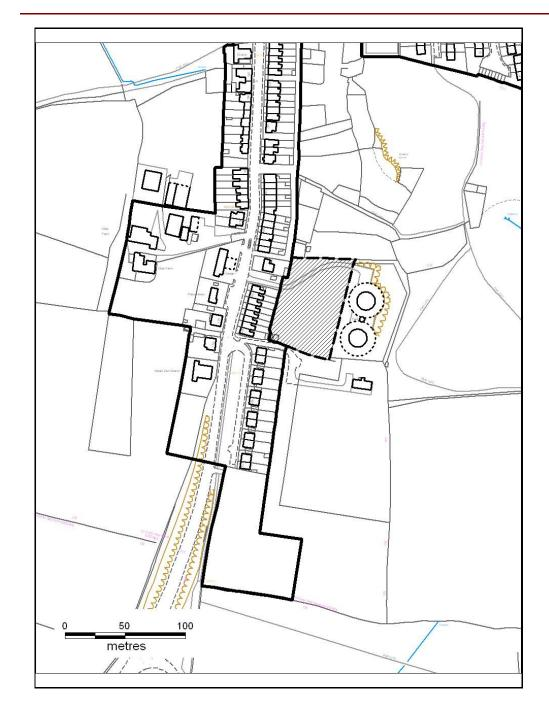
Settlement Boundary

Settlement: Tonyrefail





Grid Reference: E 301883 N 188253



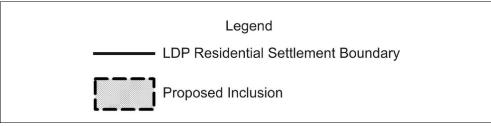
ALTERNATIVE SITE REGISTER AMEND RESIDENTIAL SETTLEMENT BOUNDARY

Alternative Site Number: AS (S) 81

Site: Land off Trebanog Road

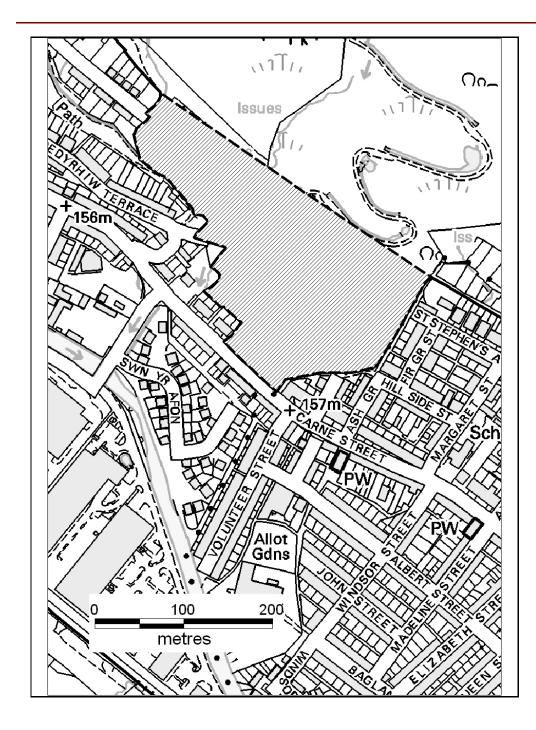
Proposed Alternative Use: Include within Residential Settlement Boundary

Settlement: Trebanog





Grid Reference: E 301632 N 189715



ALTERNATIVE SITE REGISTER AMEND RESIDENTIAL SETTLEMENT BOUNDARY

Alternative Site Number: AS (S) 82

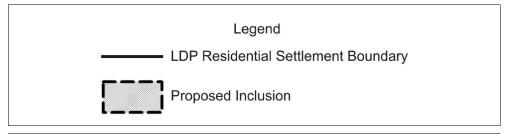
Site: Land to the North East of Carne

Street

Proposed Alternative Use: Include within Residential

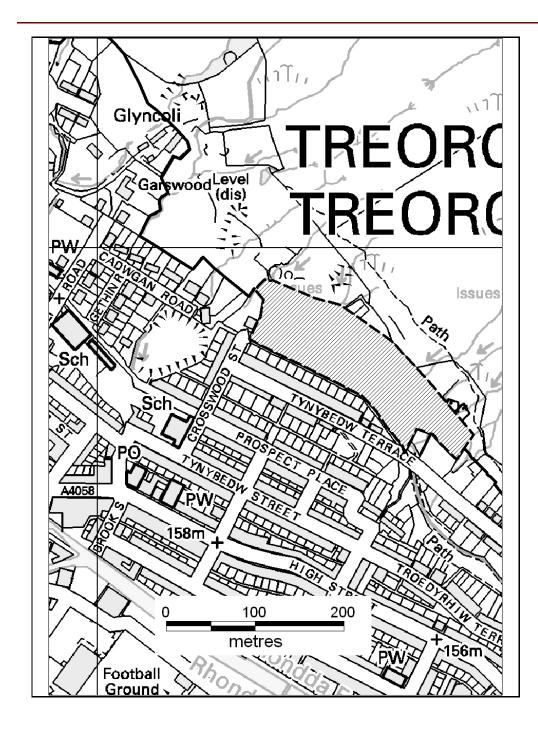
Settlement Boundary

Settlement: Treorchy





Grid Reference: E 296622 N 196520



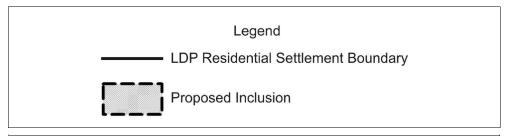
ALTERNATIVE SITE REGISTER AMEND RESIDENTIAL SETTLEMENT BOUNDARY

Alternative Site Number: AS (S) 83

Site: Land at Tyn y Bedw Terrace

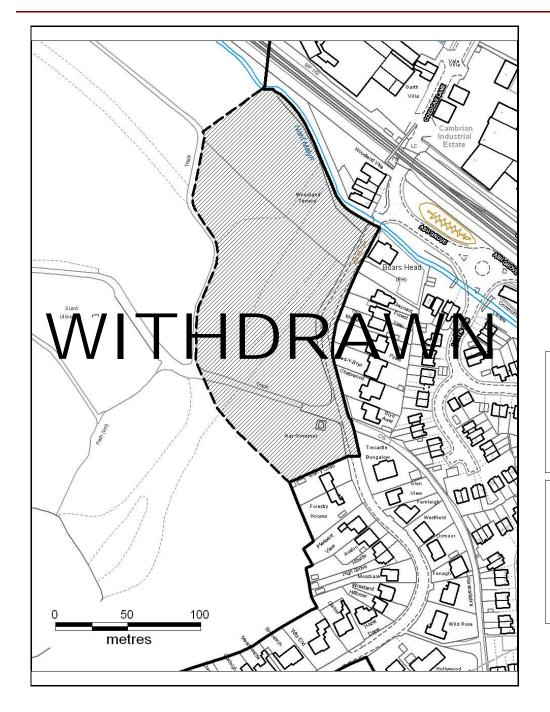
Proposed Alternative Use: Include within Residential Settlement Boundary

Settlement: Treorchy





Grid Reference: E 296296 N 196863



ALTERNATIVE SITE REGISTER AMEND RESIDENTIAL SETTLEMENT BOUNDARY

Alternative Site Number: AS (S) 84

Site: Land at Tyle Garw

Proposed Alternative Use: Include within Residential

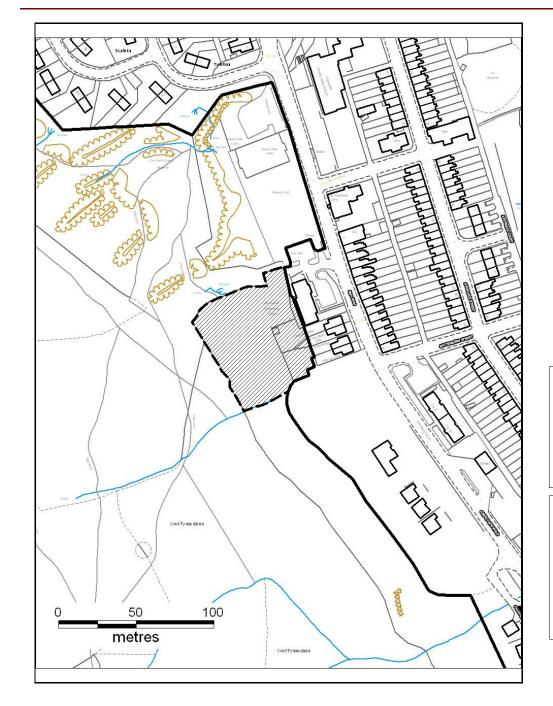
Settlement Boundary

Settlement: Tyle Garw





Grid Reference: E 302886 N 181834



ALTERNATIVE SITE REGISTER AMEND RESIDENTIAL SETTLEMENT BOUNDARY

Alternative Site Number: AS (S) 85


Site: Land adjacent to Bryncynon

Community Centre

Proposed Alternative Use: Include within Residential

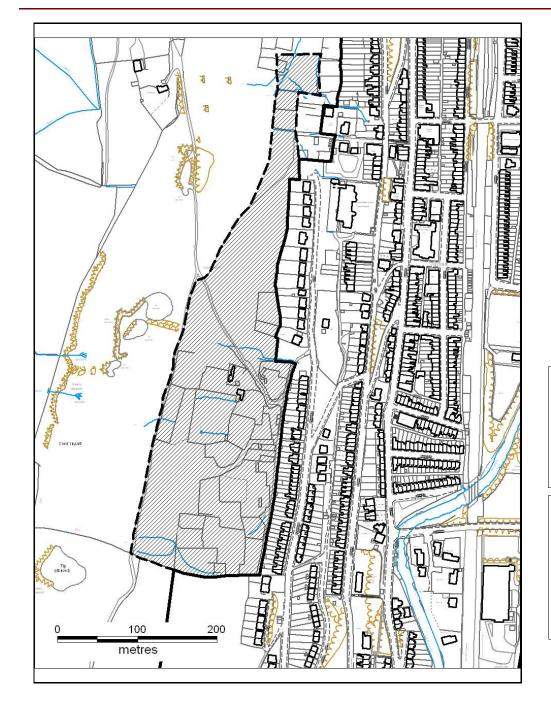
Settlement Boundary

Settlement: Ynysboeth



N

Grid Reference: E 307006 N 196308



ALTERNATIVE SITE REGISTER AMEND RESIDENTIAL SETTLEMENT BOUNDARY

Alternative Site Number: AS (S) 86

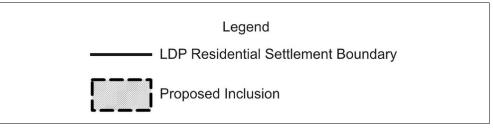
Site: Large area of land to the west of

Ynyshir

Proposed Alternative Use: Include within Residential

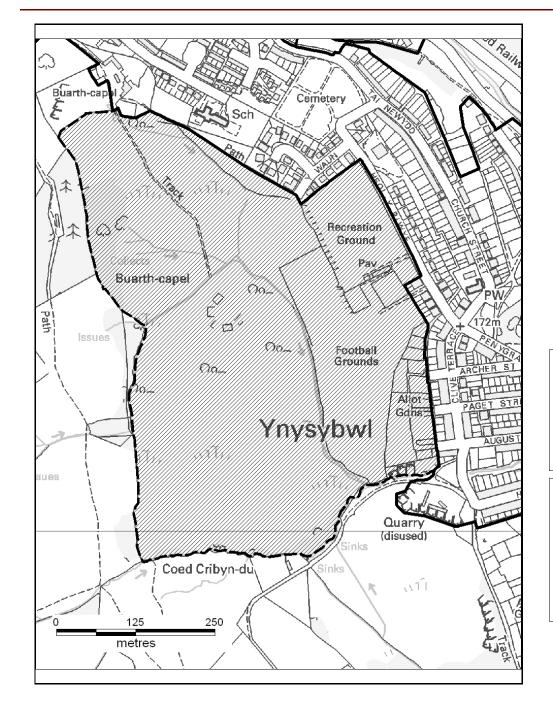
Settlement Boundary

Settlement: Ynyshir



A

Grid Reference: E 302172 N 192672



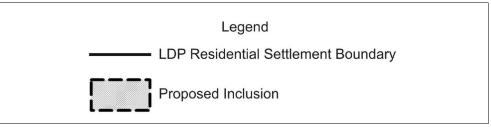
ALTERNATIVE SITE REGISTER AMEND RESIDENTIAL SETTLEMENT BOUNDARY

Alternative Site Number: AS (S) 87

Site: Land at Buarth y Capel

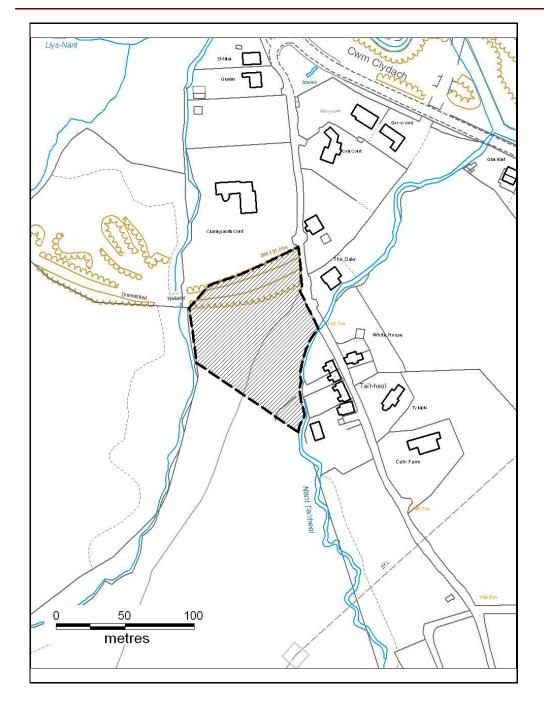
Proposed Alternative Use: Include within Residential Settlement Boundary

Settlement: Ynysybwl





Grid Reference: E 305543 N 194372




ALTERNATIVE SITE REGISTER AMEND RESIDENTIAL SETTLEMENT BOUNDARY

Alternative Site Number: AS (S) 88

Site: Land West of Darren Ddu Road

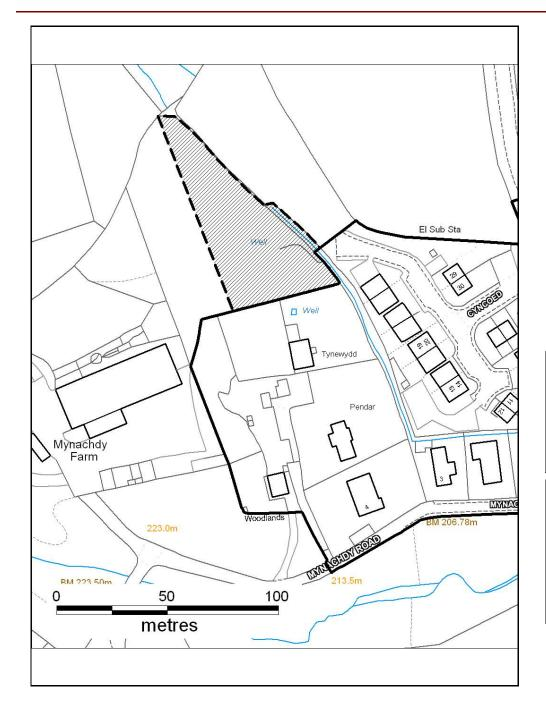
Proposed Alternative Use: Include within Residential Settlement Boundary

Settlement: Ynysybwl





Grid Reference: E 306465 N 192617




ALTERNATIVE SITE REGISTER AMEND RESIDENTIAL SETTLEMENT BOUNDARY

Alternative Site Number: AS (S) 89

Site: Land off Cyncoed

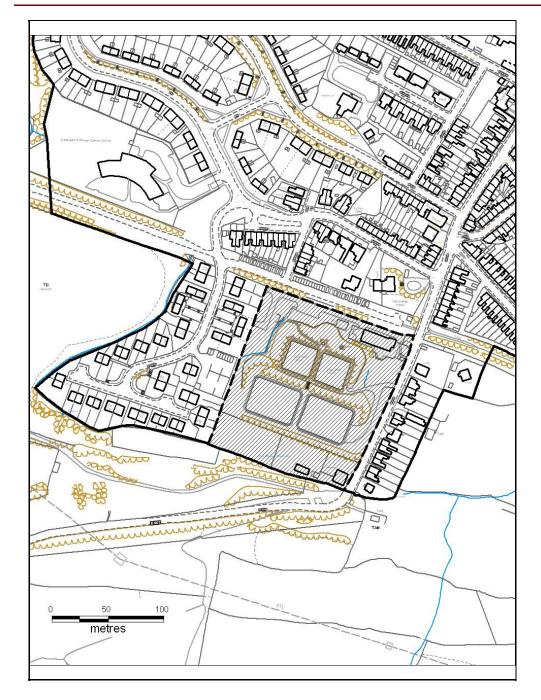
Proposed Alternative Use: Include within Residential Settlement Boundary

Settlement: Ynysybwl





Grid Reference: E 304931 N 195214



ALTERNATIVE SITE REGISTER AMEND RESIDENTIAL SETTLEMENT BOUNDARY

Alternative Site Number: AS (S) 90

Site: Land at Graig Place

Proposed Alternative Use: Exclude from Residential Settlement Boundary

Settlement: Aberdare





Grid Reference: E 299848 N 202115



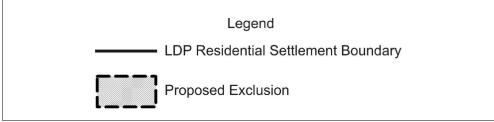
ALTERNATIVE SITE REGISTER AMEND RESIDENTIAL SETTLEMENT BOUNDARY

Alternative Site Number: AS (S) 91

Site: Playing Field at Cwmbach Road

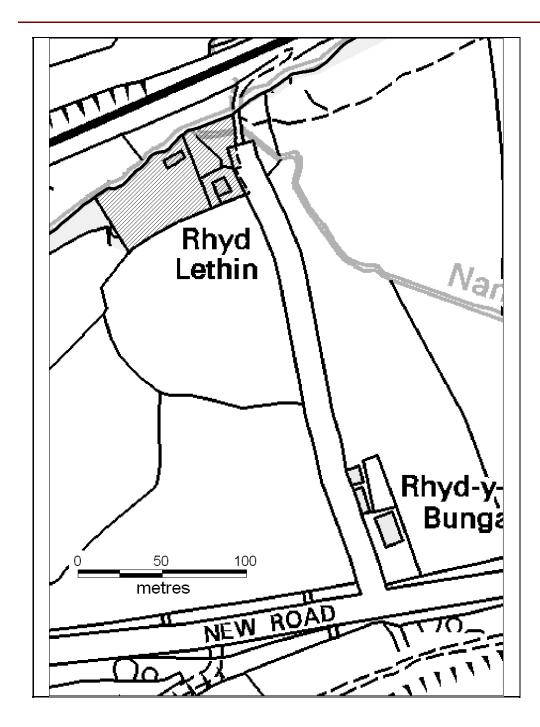
Proposed Alternative Use: Exclude from Residential Settlement Boundary

Settlement: Abernant





Grid Reference: E 300802 N 202643



ALTERNATIVE SITE REGISTER AMEND RESIDENTIAL SETTLEMENT BOUNDARY

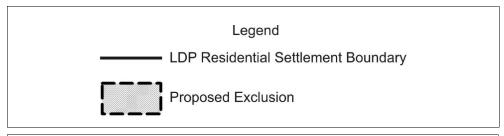
Alternative Site Number: AS (S) 92

Site: Rhyd Lethin

Proposed Alternative Use: Exclude from Residential

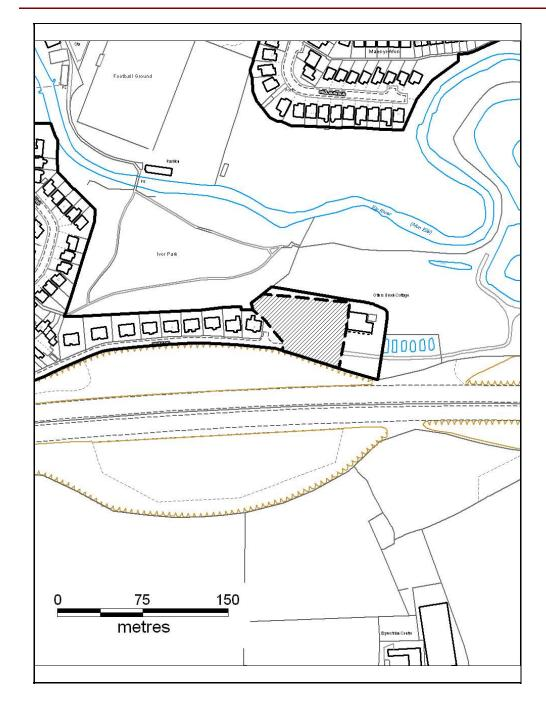
Settlement Boundary

Settlement: Bryncae





Grid Reference: E 298134 N 182578



ALTERNATIVE SITE REGISTER AMEND RESIDENTIAL SETTLEMENT BOUNDARY

Alternative Site Number: AS (S) 93

Site: Otters Brook Farm, Ivor Park

Proposed Alternative Use: Exclude from Residential Settlement Boundary

Settlement: Brynsadler





Grid Reference: E 303344 N 180664



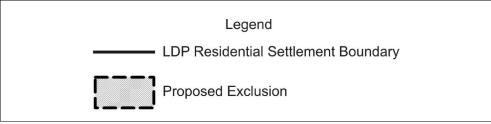
ALTERNATIVE SITE REGISTER AMEND RESIDENTIAL SETTLEMENT BOUNDARY

Alternative Site Number: AS (S) 94

Site: Land at Celyn Farm

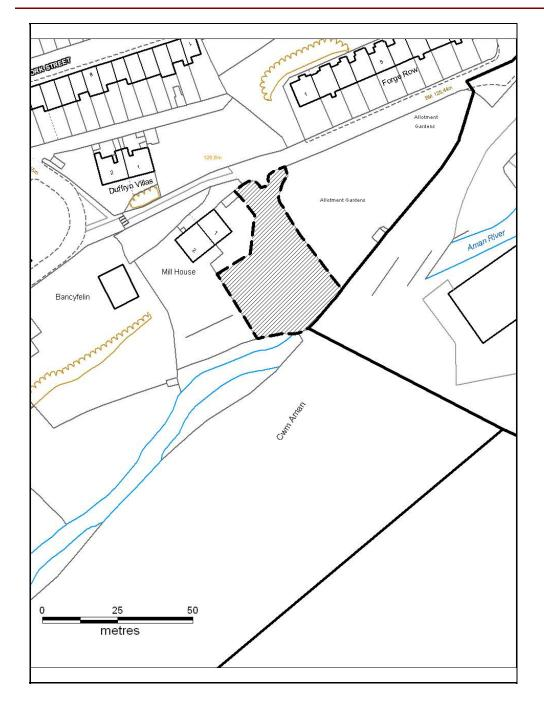
Proposed Alternative Use: Exclude from Residential Settlement Boundary

Settlement: Efail Isaf





Grid Reference: E 309001 N 184909



ALTERNATIVE SITE REGISTER AMEND RESIDENTIAL SETTLEMENT BOUNDARY

Alternative Site Number: AS (S) 95

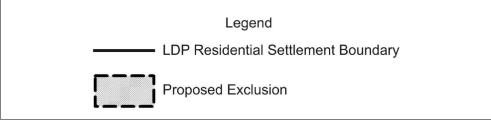
Site: Land adjacent to Mill House, Forge

Row

Proposed Alternative Use: Exclude from Residential

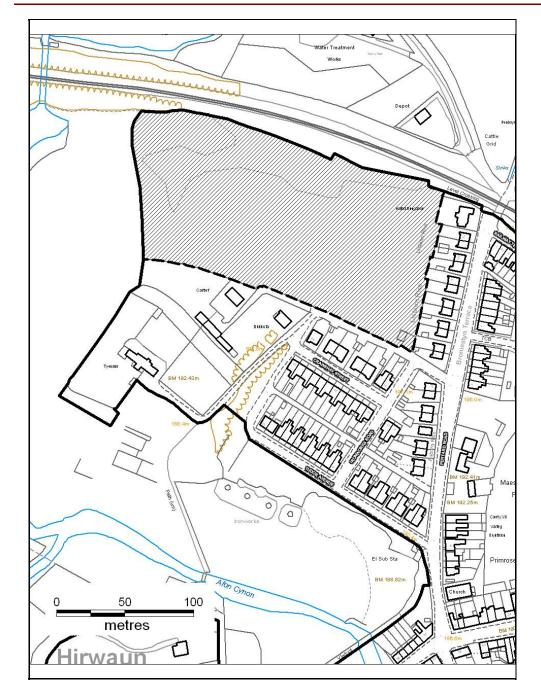
Settlement Boundary

Settlement: Godreaman





Grid Reference: E 301506 N 200466



ALTERNATIVE SITE REGISTER AMEND RESIDENTIAL SETTLEMENT BOUNDARY

Alternative Site Number: AS (S) 96

Site: Land at Gloucesters Ironworks Site

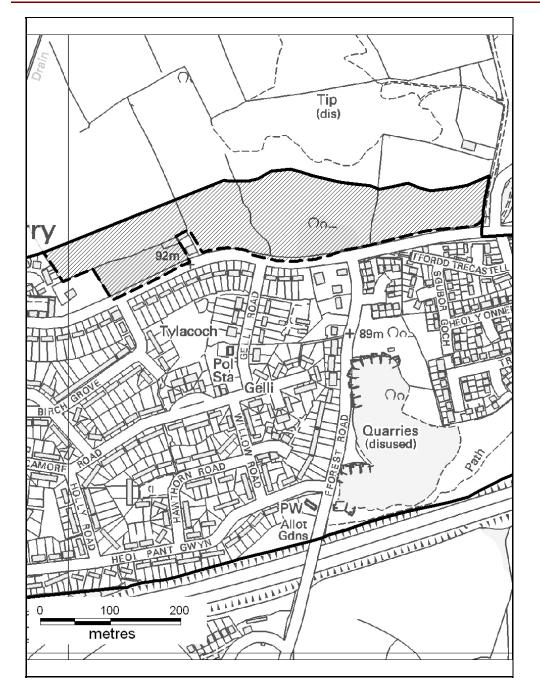
Proposed Alternative Use: Exclude from Residential Settlement Boundary

Settlement: Hirwaun





Grid Reference: E 295790 N 206028




ALTERNATIVE SITE REGISTER AMEND RESIDENTIAL SETTLEMENT BOUNDARY

Alternative Site Number: AS (S) 97

Site: West of Llechau

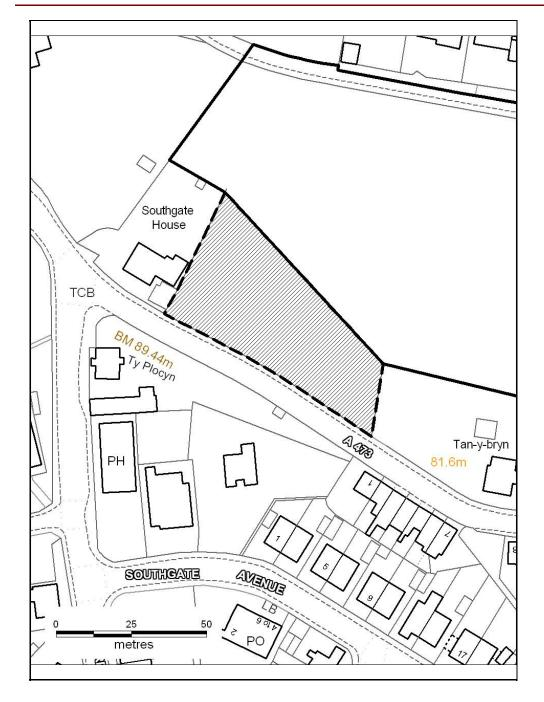
Proposed Alternative Use: Exclude from Residential Settlement Boundary

Settlement: Llanharry





Grid Reference: E 301280 N 180643




ALTERNATIVE SITE REGISTER AMEND RESIDENTIAL SETTLEMENT BOUNDARY

Alternative Site Number: AS (S) 98

Site: North of Cross Inn Road

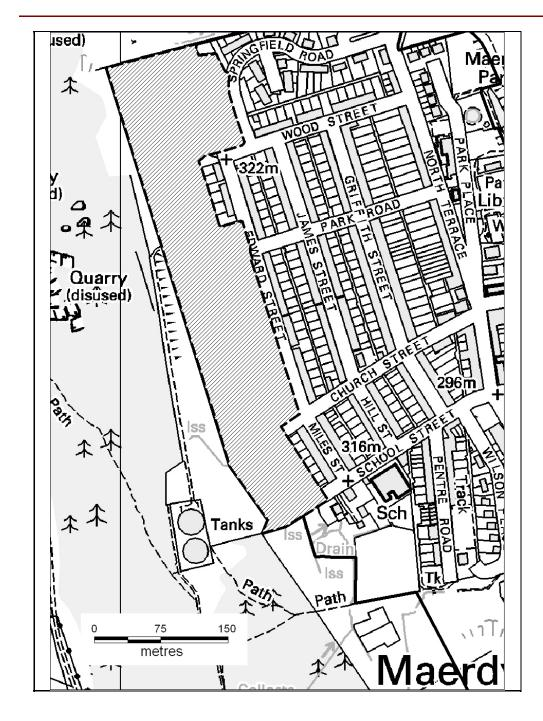
Proposed Alternative Use: Exclude from Residential Settlement Boundary

Settlement: Llantrisant





Grid Reference: E 304978 N 183202



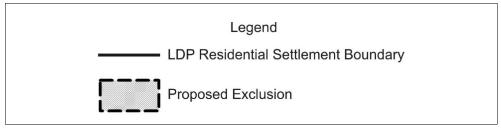
ALTERNATIVE SITE REGISTER AMEND RESIDENTIAL SETTLEMENT BOUNDARY

Alternative Site Number: AS (S) 99

Site: Land rear of Edward Street

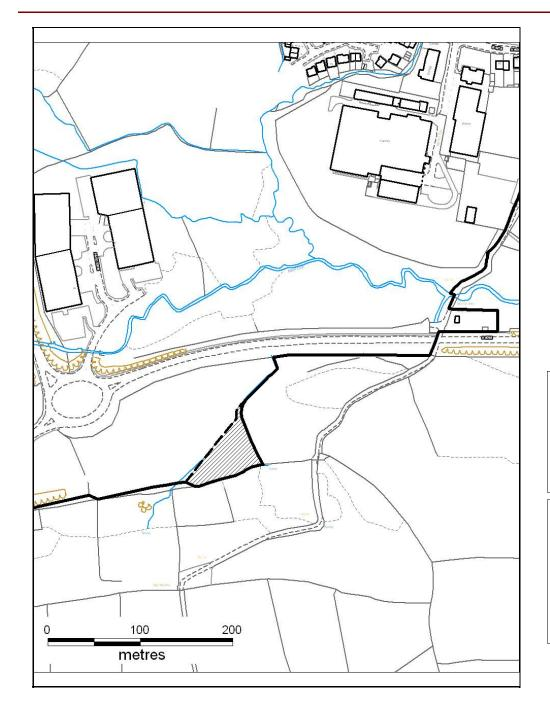
Proposed Alternative Use: Exclude from Residential Settlement Boundary

Settlement: Maerdy





Grid Reference: E 297108 N 198465



ALTERNATIVE SITE REGISTER AMEND RESIDENTIAL SETTLEMENT BOUNDARY

Alternative Site Number: AS (S) 100

Site: Land at Parc Eirin

Proposed Alternative Use: Exclude land notified as SSSI from

within Residential Settlement

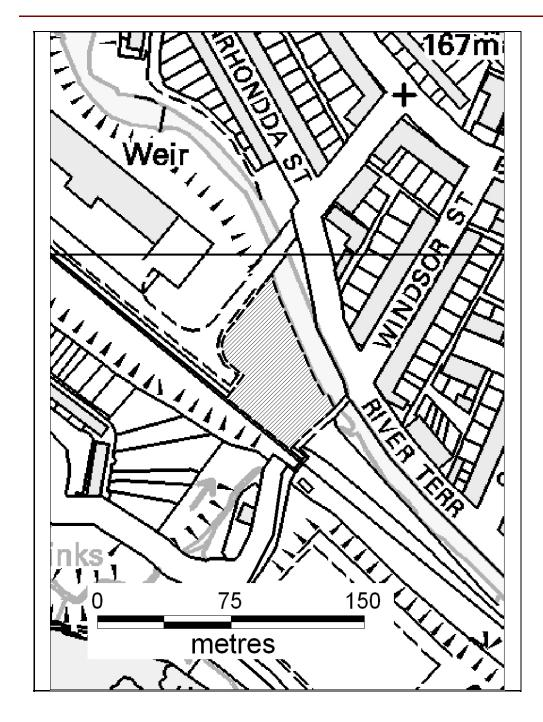
Boundary

Settlement: Tonyrefail





Grid Reference: E 299693 N 187580



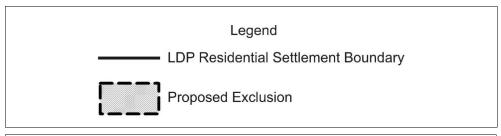
ALTERNATIVE SITE REGISTER AMEND RESIDENTIAL SETTLEMENT BOUNDARY

Alternative Site Number: AS (S) 101

Site: Land at Abergorki Industrial Estate

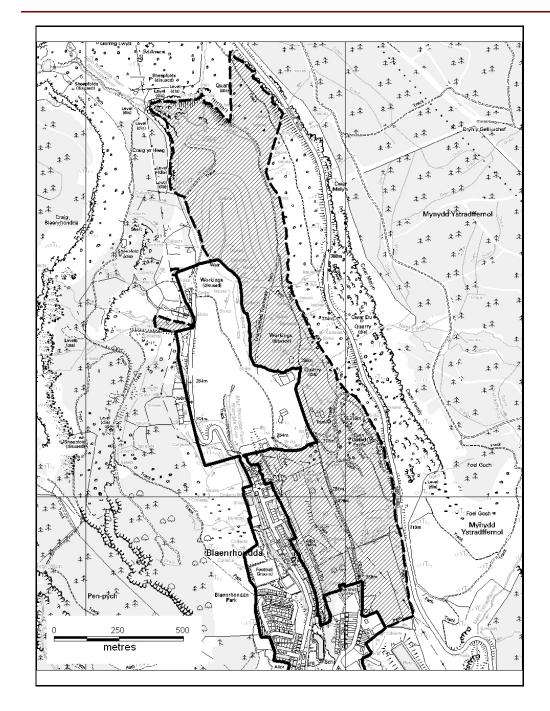
Proposed Alternative Use: Exclude from Residential Settlement Boundary

Settlement: Treorchy





Grid Reference: E 295408 N 196936



ALTERNATIVE SITE REGISTER AMEND RESIDENTIAL SETTLEMENT BOUNDARY

Alternative Site Number: AS (S) 102

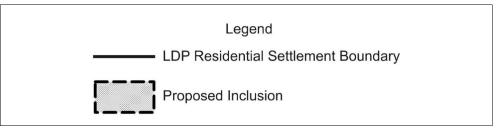
Site: Former Fernhill Colliery Site (policy

NSA 5)

Proposed Alternative Use: Include within Residential

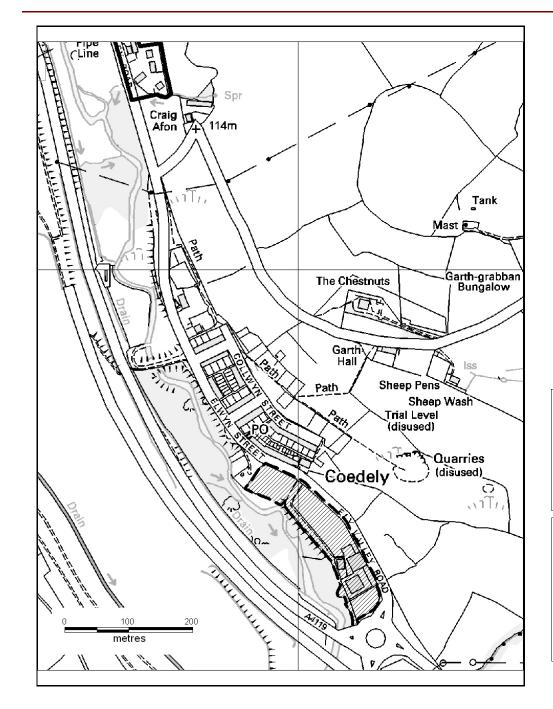
Settlement Boundary

Settlement: Blaenrhondda



N

Grid Reference: E 292753 N 200583



ALTERNATIVE SITE REGISTER AMEND RESIDENTIAL SETTLEMENT BOUNDARY

Alternative Site Number: AS (S) 103

Site: Vans Direct HQ, yard and land to

NW, Ely Valley Road and Elwyn

Street

Proposed Alternative Use: Include within Residential

Settlement Boundary

Settlement: Coedely





Grid Reference: E 302061 N 185570