


### ALTERNATIVE SITE REGISTER AMEND RESIDENTIAL SETTLEMENT BOUNDARY

Alternative Site Number: AS (S) 1

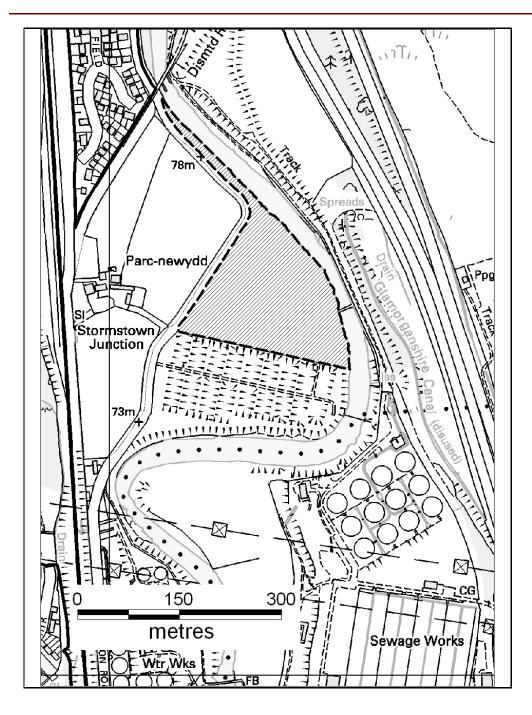
Site: Former Phurnacite Plant, Abercwmboi

Proposed Alternative Use: Include within Residential Settlement Boundary

Settlement: Abercwmboi



behalf of Her Majesty's Stationery Office © Crown Copyright. Unauthorised reproduction infringes Crown Copyright and may lead to prosecution or civil proceedings. Rhondda Cynon Taf CBC 100023458 20096



## **ALTERNATIVE SITE REGISTER**

#### AMEND RESIDENTIAL SETTLEMENT BOUNDARY

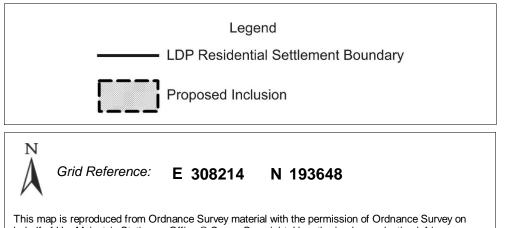
Alternative Site Number: AS (S) 2

Site: Site A opposite Parc Newydd Farm, Grovers

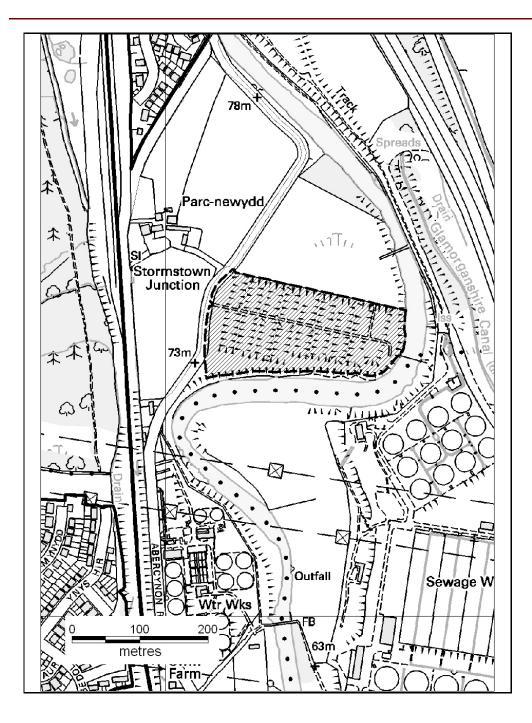
Proposed Alternative Use: Include within Residential

## **Settlement Boundary**

Settlement: Abercynon



behalf of Her Majesty's Stationery Office © Crown Copyright. Unauthorised reproduction infringes Crown Copyright and may lead to prosecution or civil proceedings. Rhondda Cynon Taf CBC 100023458 20096



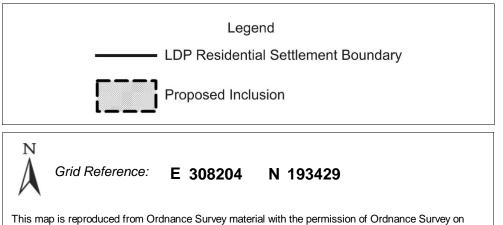
## ALTERNATIVE SITE REGISTER AMEND RESIDENTIAL SETTLEMENT BOUNDARY

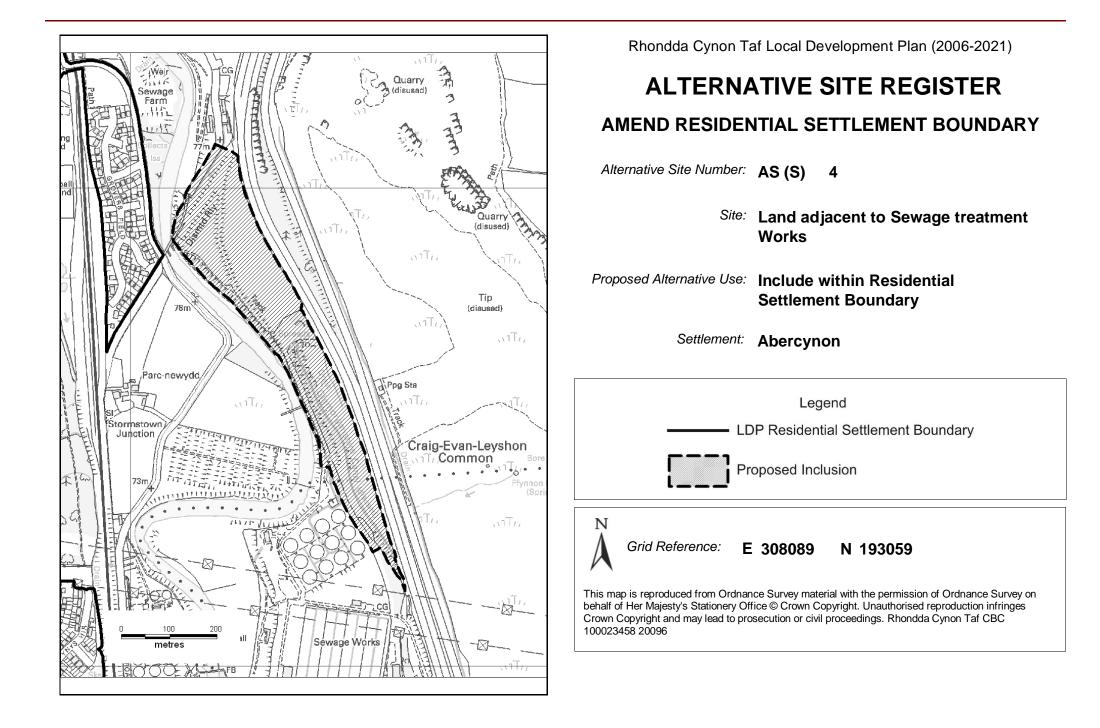
Alternative Site Number: AS (S) 3

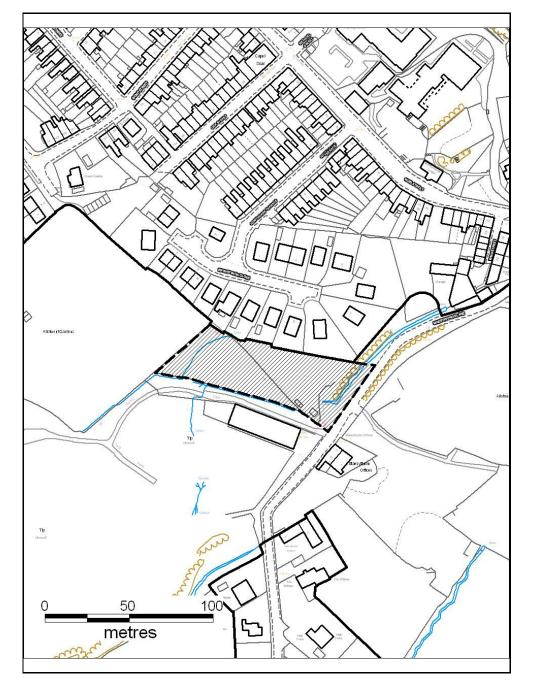
Site: Site B opposite Parc Newydd Farm, Grovers

Proposed Alternative Use: Include within Residential Settlement Boundary

Settlement: Abercynon







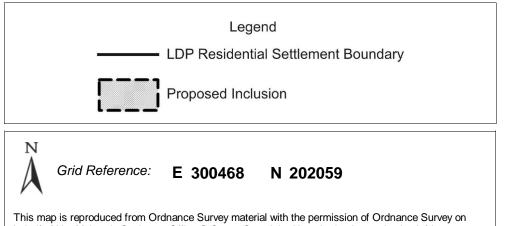
## ALTERNATIVE SITE REGISTER AMEND RESIDENTIAL SETTLEMENT BOUNDARY

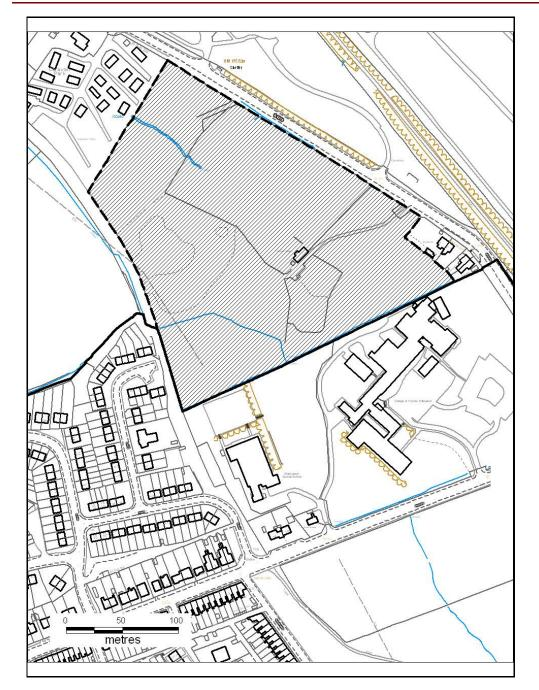
Alternative Site Number: AS (S) 5

Site: Land at Maesffynon Lane

Proposed Alternative Use: Include within Residential Settlement Boundary

Settlement: Aberdare





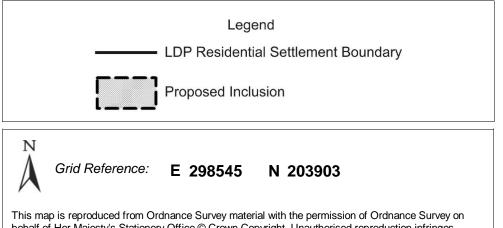
## ALTERNATIVE SITE REGISTER AMEND RESIDENTIAL SETTLEMENT BOUNDARY

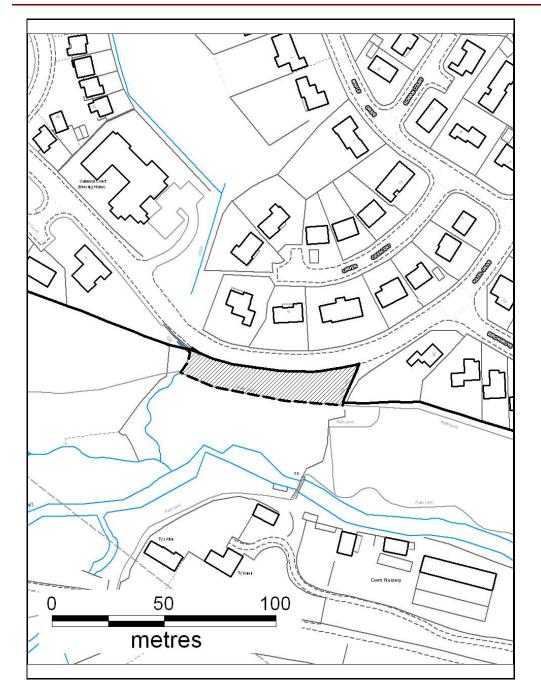
Alternative Site Number: AS (S) 6

Site: Coleg Morgannwg

Proposed Alternative Use: Include within Residential Settlement Boundary

Settlement: Aberdare





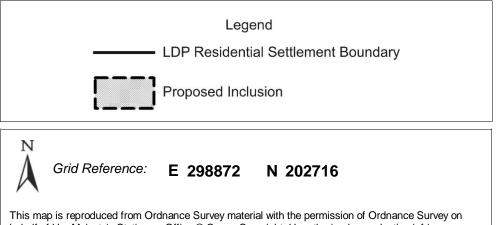
### ALTERNATIVE SITE REGISTER AMEND RESIDENTIAL SETTLEMENT BOUNDARY

Alternative Site Number: AS (S) 7

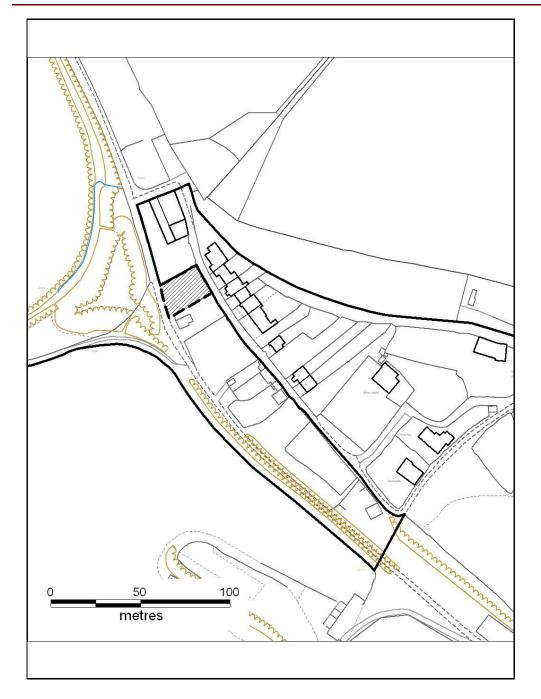
Site: Land at Hazel Drive

Proposed Alternative Use: Include within Residential Settlement Boundary

Settlement: Aberdare



behalf of Her Majesty's Stationery Office © Crown Copyright. Unauthorised reproduction infringes Crown Copyright and may lead to prosecution or civil proceedings. Rhondda Cynon Taf CBC 100023458 20096



## ALTERNATIVE SITE REGISTER

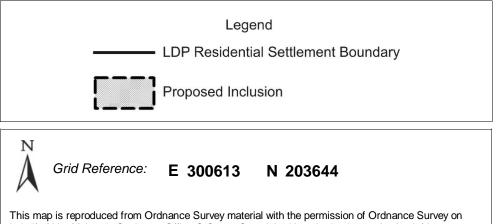
#### AMEND RESIDENTIAL SETTLEMENT BOUNDARY

Alternative Site Number: AS (S) 8

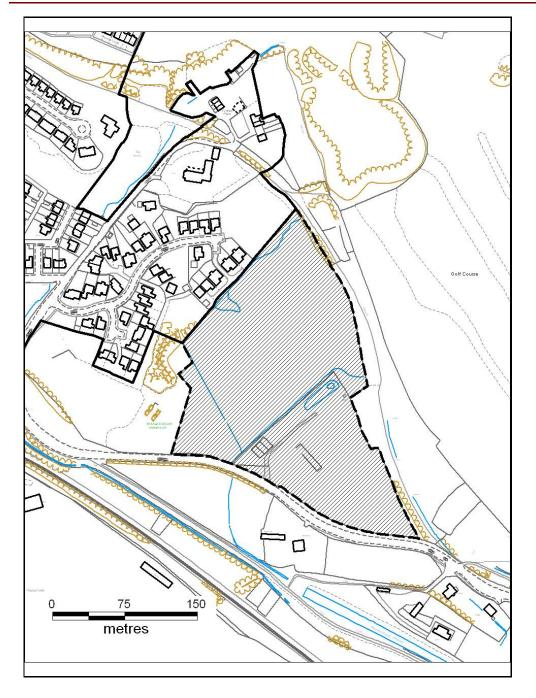
Site: Land at Moss Row

Proposed Alternative Use: Include within Residential Settlement Boundary

Settlement: Abernant



behalf of Her Majesty's Stationery Office © Crown Copyright. Unauthorised reproduction infringes Crown Copyright and may lead to prosecution or civil proceedings. Rhondda Cynon Taf CBC 100023458 20096



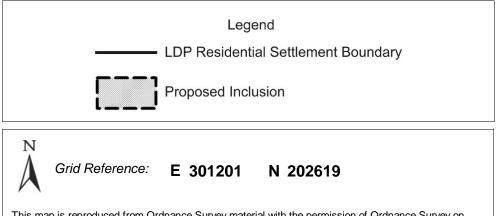
### ALTERNATIVE SITE REGISTER AMEND RESIDENTIAL SETTLEMENT BOUNDARY

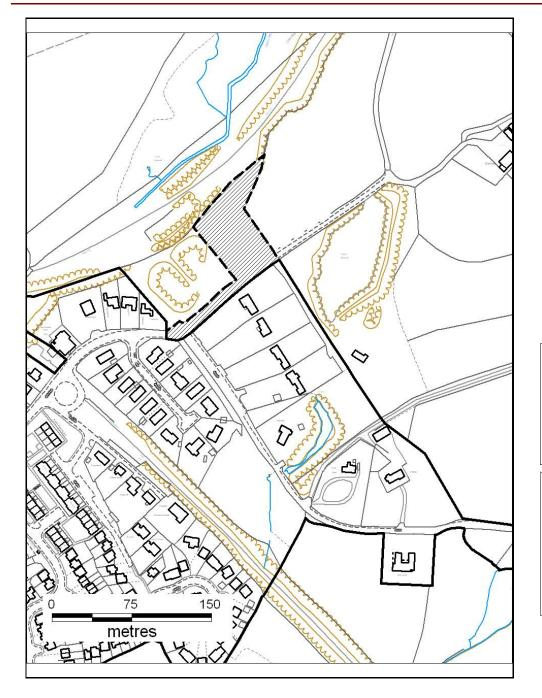
Alternative Site Number: AS (S) 9

Site: Land at Cwmbach Road

Proposed Alternative Use: Include within Residential Settlement Boundary

Settlement: Abernant





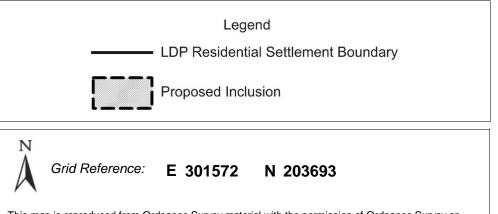
### ALTERNATIVE SITE REGISTER AMEND RESIDENTIAL SETTLEMENT BOUNDARY

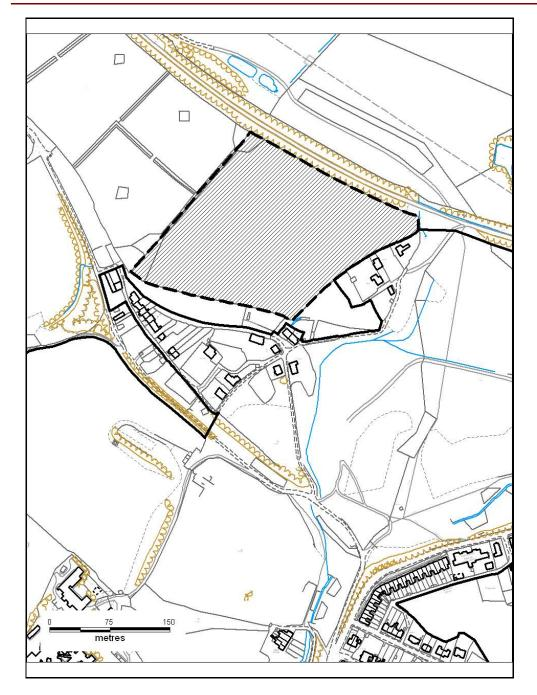
Alternative Site Number: AS (S) 10

Site: Land North of Werfa Lane

Proposed Alternative Use: Include within Residential Settlement Boundary

Settlement: Abernant





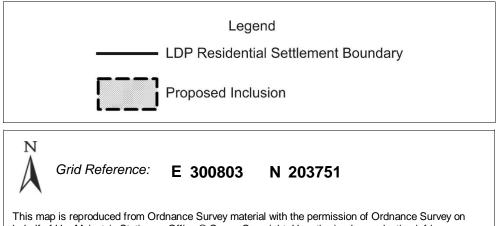
### ALTERNATIVE SITE REGISTER AMEND RESIDENTIAL SETTLEMENT BOUNDARY

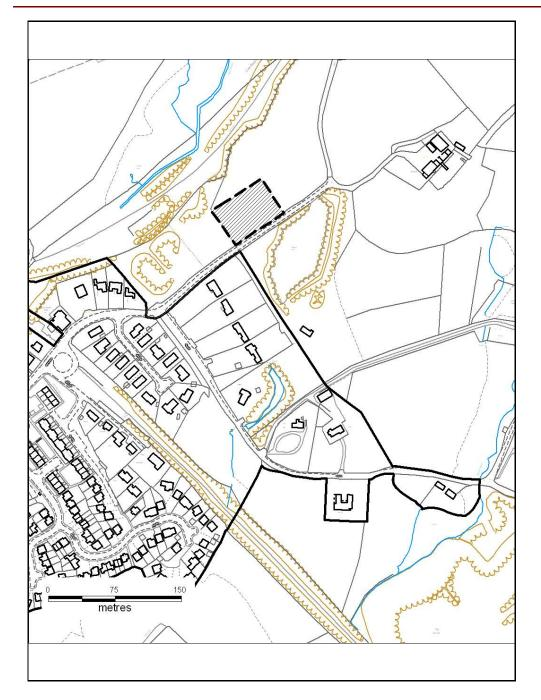
Alternative Site Number: AS (S) 11

Site: Land at Abernant

Proposed Alternative Use: Include within Residential Settlement Boundary

Settlement: Abernant





# ALTERNATIVE SITE REGISTER

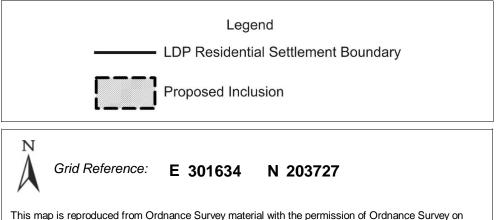
#### AMEND RESIDENTIAL SETTLEMENT BOUNDARY

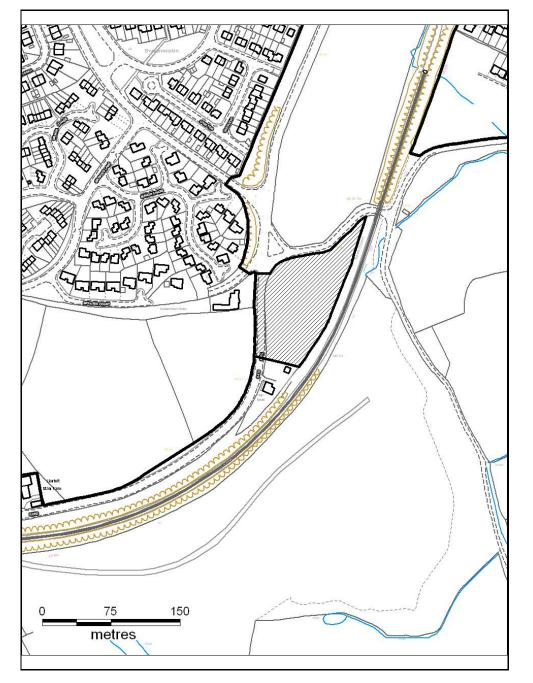
Alternative Site Number: AS (S) 12

Site: Land at Wefr Lane

Proposed Alternative Use: Include within Residential Settlement Boundary

Settlement: Abernant





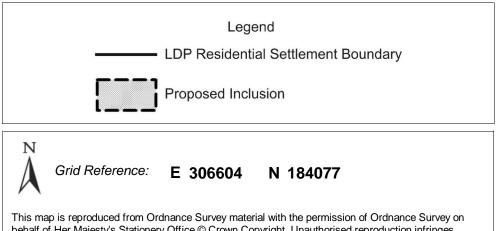
### ALTERNATIVE SITE REGISTER AMEND RESIDENTIAL SETTLEMENT BOUNDARY

Alternative Site Number: AS (S) 13

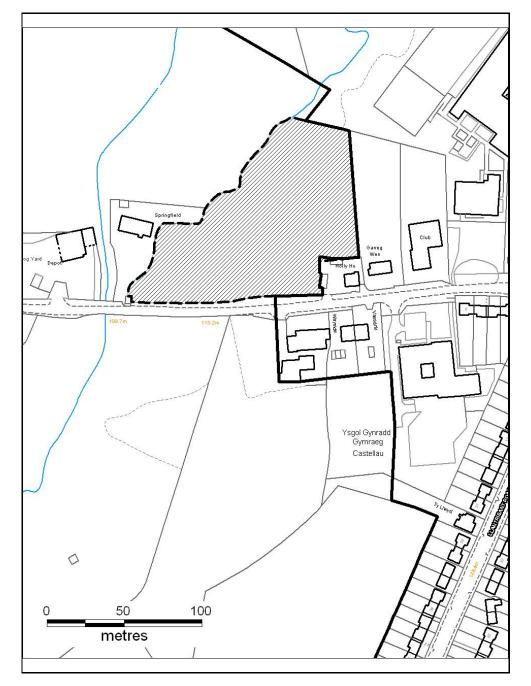
Site: Land adjacent to High Mead

Proposed Alternative Use: Include within Residential Settlement Boundary

Settlement: Beddau



behalf of Her Majesty's Stationery Office © Crown Copyright. Unauthorised reproduction infringes Crown Copyright and may lead to prosecution or civil proceedings. Rhondda Cynon Taf CBC 100023458 20096



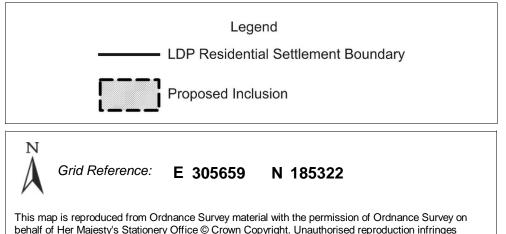
## ALTERNATIVE SITE REGISTER AMEND RESIDENTIAL SETTLEMENT BOUNDARY

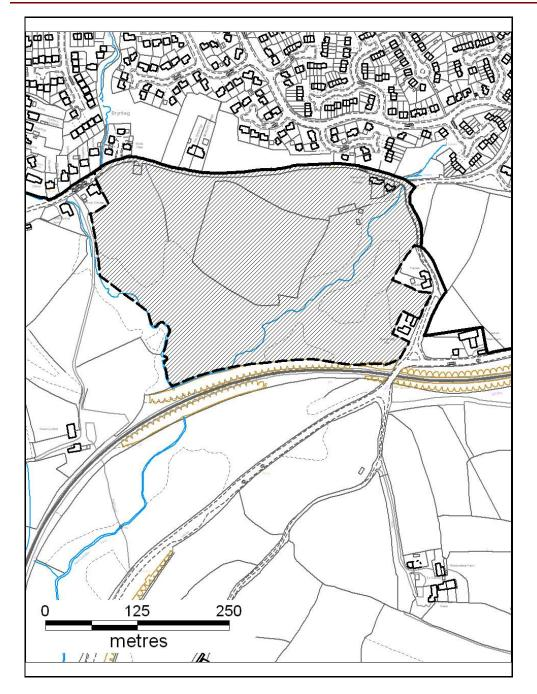
Alternative Site Number: AS (S) 14

Site: Land at Castellau Road

Proposed Alternative Use: Include within Residential Settlement Boundary

Settlement: Beddau





# ALTERNATIVE SITE REGISTER

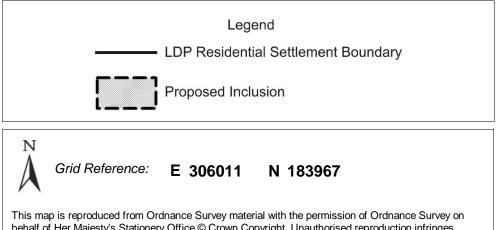
### AMEND RESIDENTIAL SETTLEMENT BOUNDARY

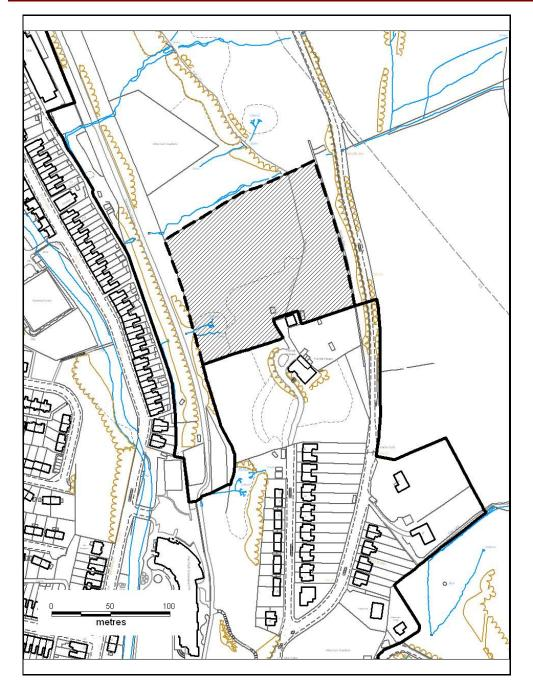
Alternative Site Number: AS (S) 15

*Site:* Land to the south of Brynteg Lane

Proposed Alternative Use: Include within Residential Settlement Boundary

Settlement: Beddau





# ALTERNATIVE SITE REGISTER

### AMEND RESIDENTIAL SETTLEMENT BOUNDARY

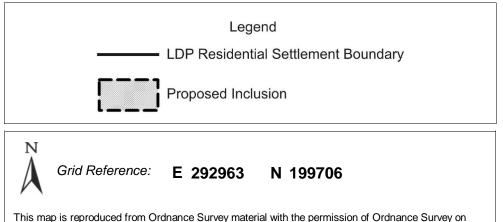
Alternative Site Number: AS (S) 16

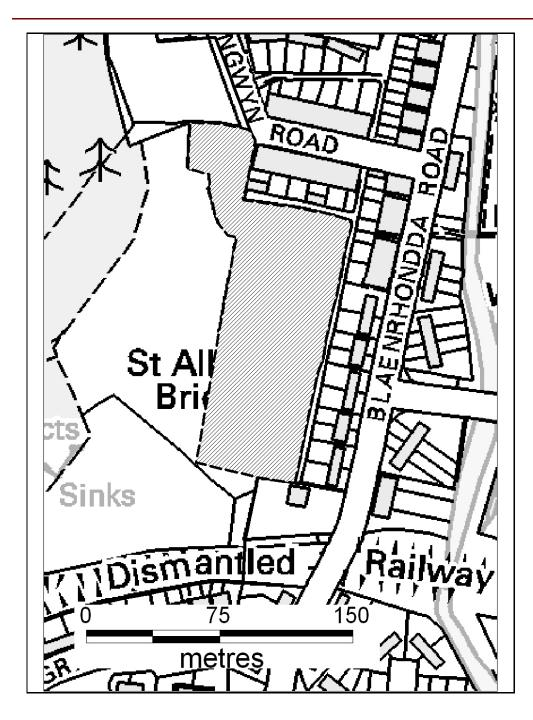
Site: Land at Fernhill House

Proposed Alternative Use: Include within Residential

**Settlement Boundary** 

Settlement: Blaenrhondda





## ALTERNATIVE SITE REGISTER

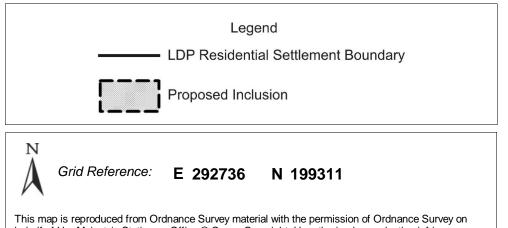
### AMEND RESIDENTIAL SETTLEMENT BOUNDARY

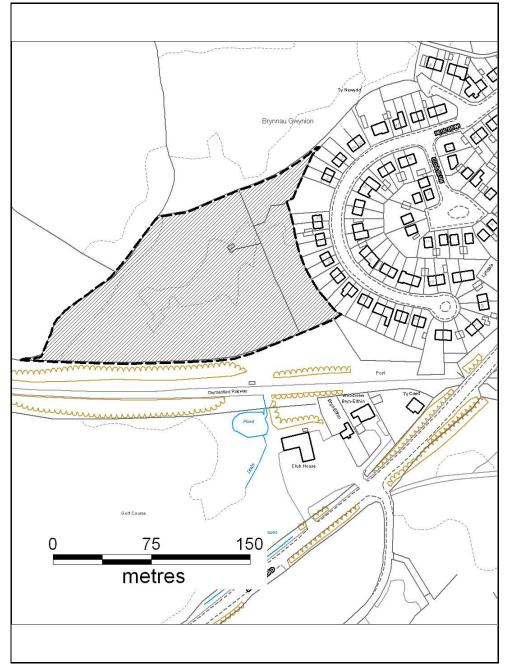
Alternative Site Number: AS (S) 17

Site: Land to the rear of Blaenrhondda Road

Proposed Alternative Use: Include within Residential Settlement Boundary

Settlement: Blaenrhondda





## ALTERNATIVE SITE REGISTER

### AMEND RESIDENTIAL SETTLEMENT BOUNDARY

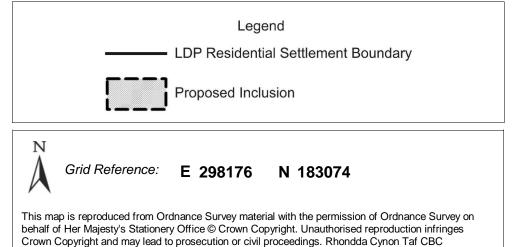
Alternative Site Number: AS (S) 18

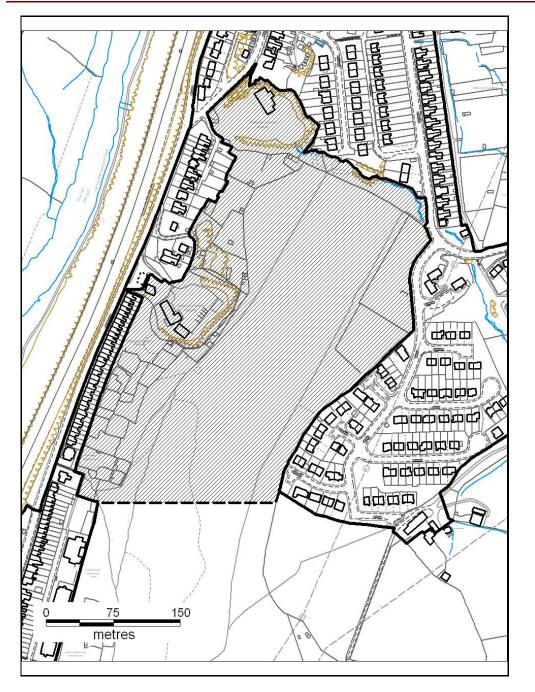
Site: Brynna West

Proposed Alternative Use: Include within Residential Settlement Boundary

Settlement: Brynna

100023458 20096



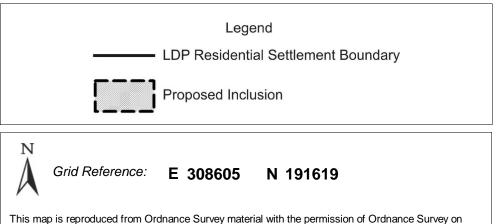


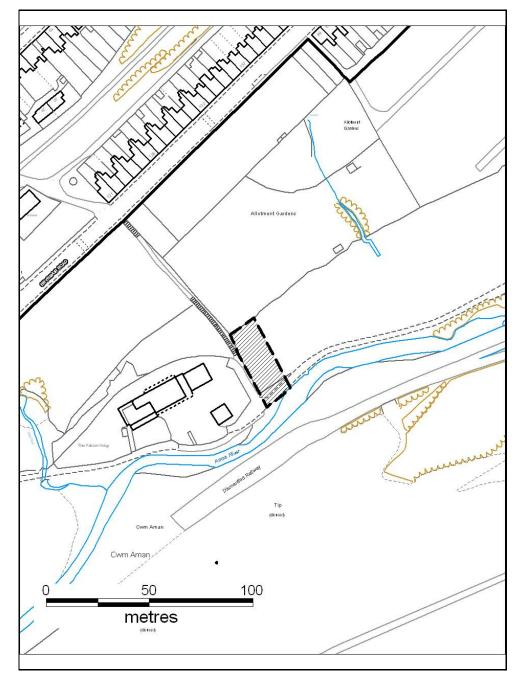
# ALTERNATIVE SITE REGISTER AMEND RESIDENTIAL SETTLEMENT BOUNDARY Alternative Site Number: AS (S) 19

Site: Land r/o Cilfynydd Road/ Bodwenarth

Proposed Alternative Use: Include within Residential Settlement Boundary

Settlement: Cilfynydd





# ALTERNATIVE SITE REGISTER

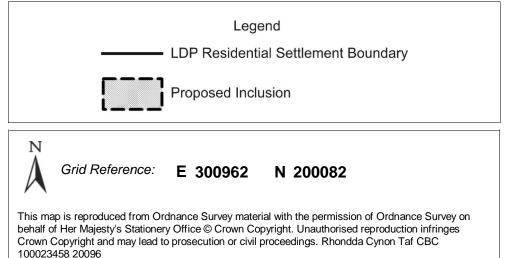
#### AMEND RESIDENTIAL SETTLEMENT BOUNDARY

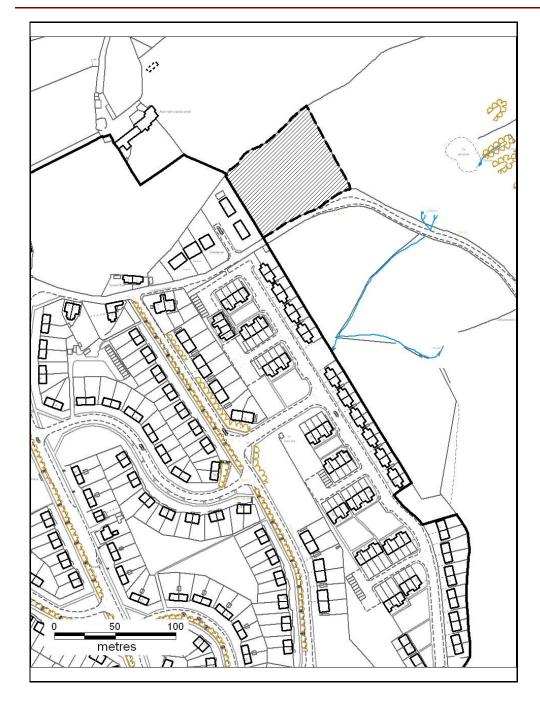
Alternative Site Number: AS (S) 20

Site: Plots 10-12 Incline Row

Proposed Alternative Use: Include within Residential Settlement Boundary

Settlement: Cwmaman





## ALTERNATIVE SITE REGISTER AMEND RESIDENTIAL SETTLEMENT BOUNDARY

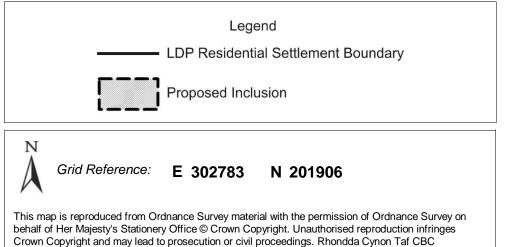
Alternative Site Number: AS (S) 21

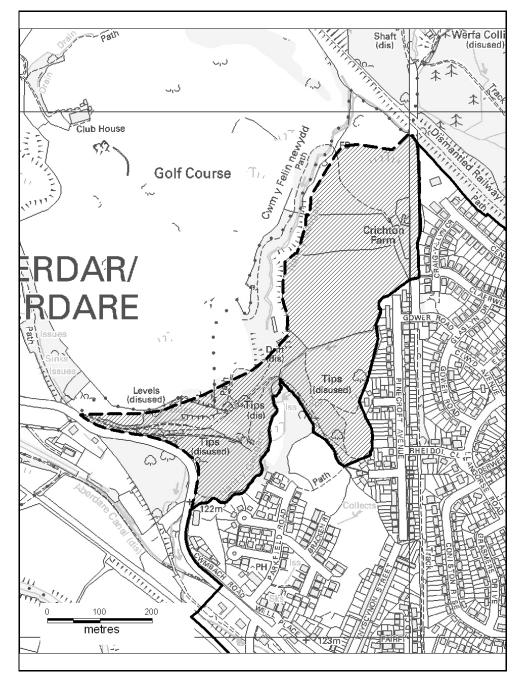
Site: Land at Cefnpennar Road

Proposed Alternative Use: Include within Residential Settlement Boundary

Settlement: Cwmbach

100023458 20096





# ALTERNATIVE SITE REGISTER

#### AMEND RESIDENTIAL SETTLEMENT BOUNDARY

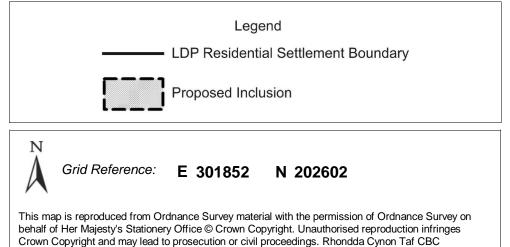
Alternative Site Number: AS (S) 22

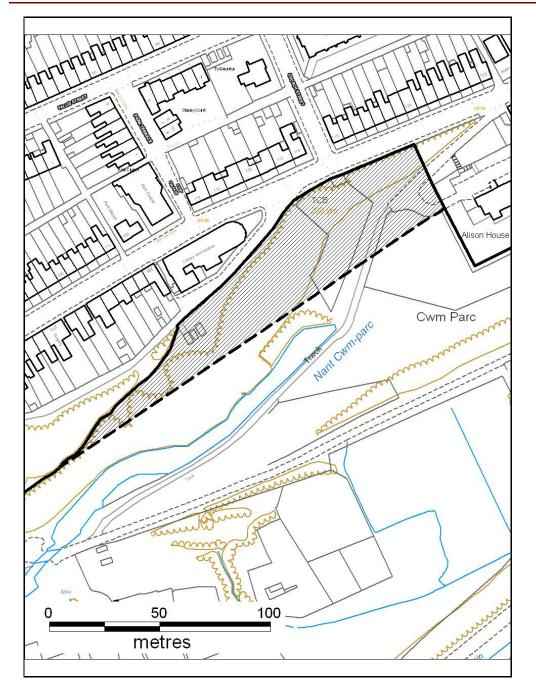
Site: Crichton Farm

Proposed Alternative Use: Include within Residential Settlement Boundary

Settlement: Cwmbach

100023458 20096





## ALTERNATIVE SITE REGISTER

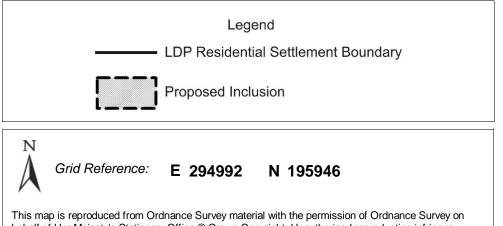
### AMEND RESIDENTIAL SETTLEMENT BOUNDARY

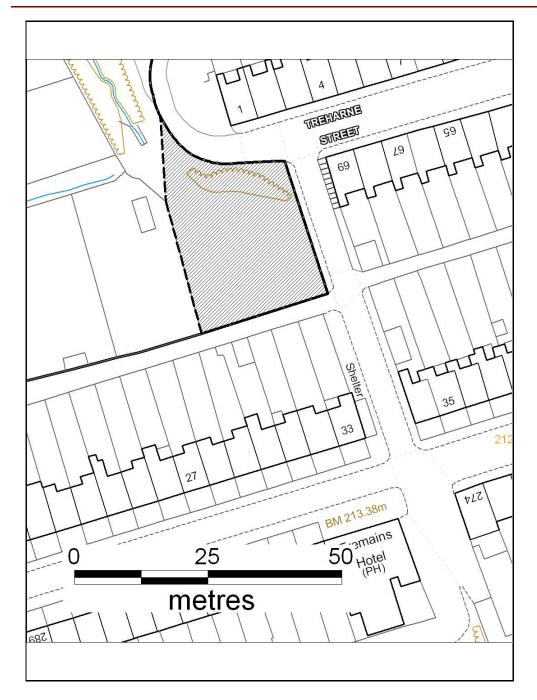
Alternative Site Number: AS (S) 23

Site: Land at Park Road

Proposed Alternative Use: Include within Residential Settlement Boundary

Settlement: Cwmparc





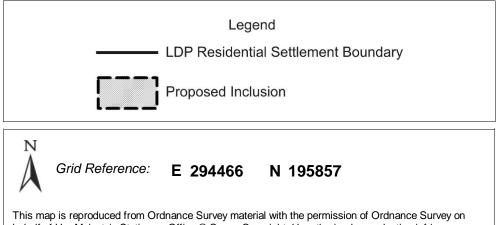
## ALTERNATIVE SITE REGISTER AMEND RESIDENTIAL SETTLEMENT BOUNDARY

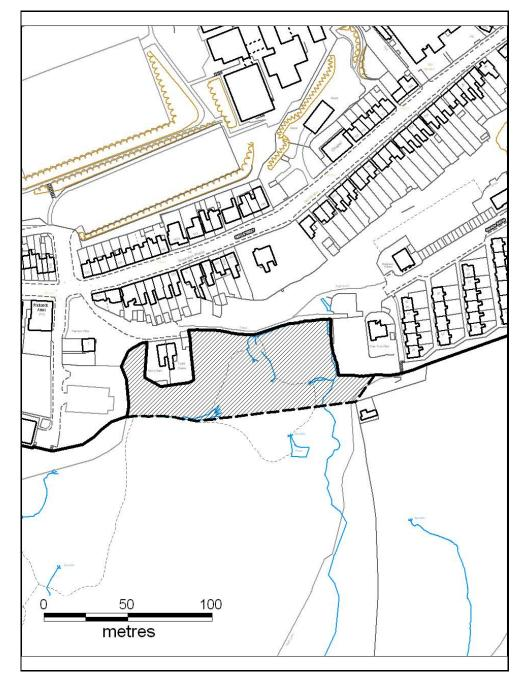
Alternative Site Number: AS (S) 24

Site: Land off Treharne Street

Proposed Alternative Use: Include within Residential Settlement Boundary

Settlement: Cwmparc





## ALTERNATIVE SITE REGISTER

### AMEND RESIDENTIAL SETTLEMENT BOUNDARY

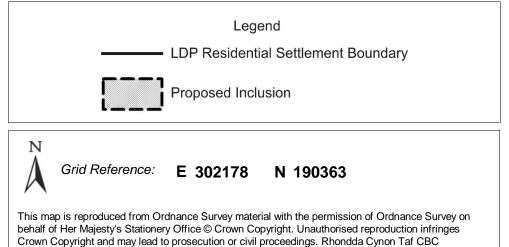
Alternative Site Number: AS (S) 25

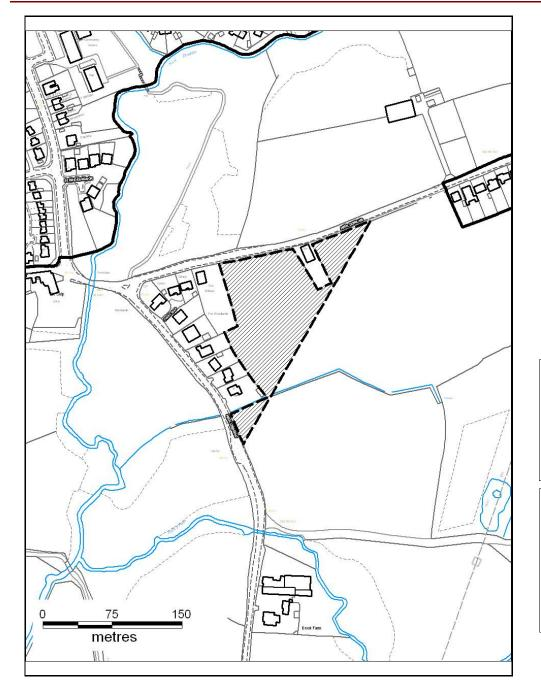
Site: Land rear of 119 - 130 High Street

Proposed Alternative Use: Include within Residential Settlement Boundary

Settlement: Cymmer

100023458 20096





## ALTERNATIVE SITE REGISTER

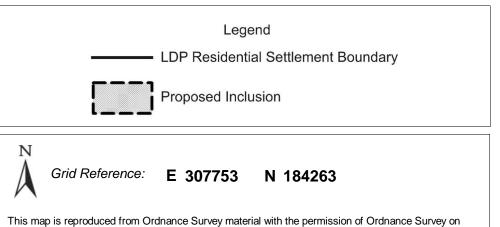
### AMEND RESIDENTIAL SETTLEMENT BOUNDARY

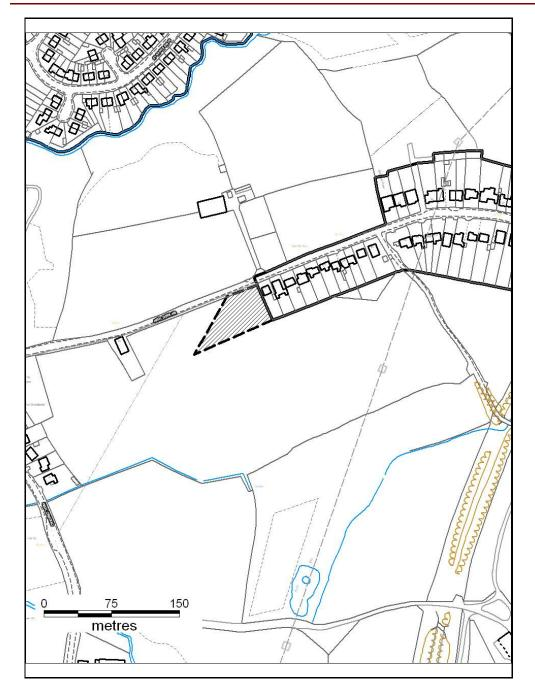
Alternative Site Number: AS (S) 26

Site: Land adjacent to the Willows and Heol Dowlais

Proposed Alternative Use: Include within Residential Settlement Boundary

Settlement: Efail Isaf





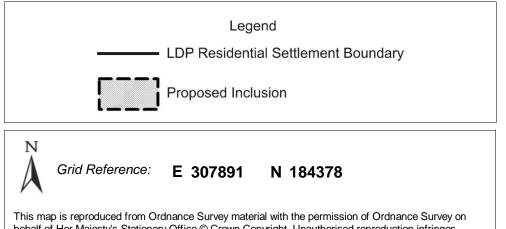
## ALTERNATIVE SITE REGISTER AMEND RESIDENTIAL SETTLEMENT BOUNDARY

Alternative Site Number: AS (S) 27

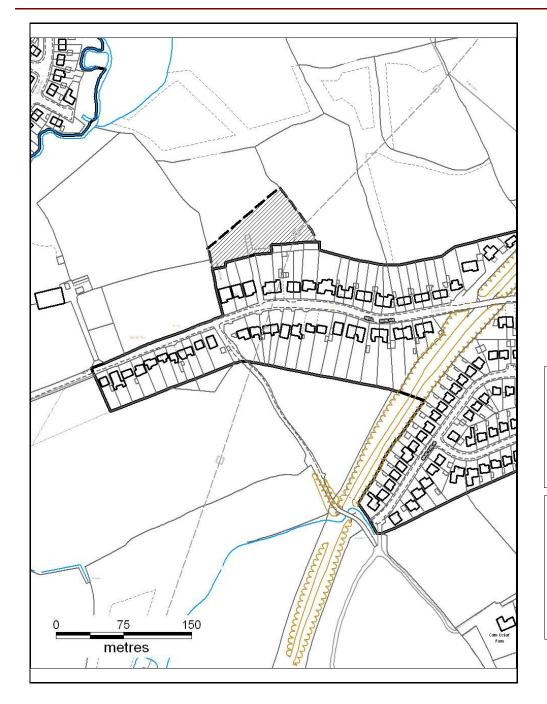
Site: South of Heol Dowlais

Proposed Alternative Use: Include within Residential Settlement Boundary

Settlement: Efail Isaf



behalf of Her Majesty's Stationery Office © Crown Copyright. Unauthorised reproduction infringes Crown Copyright and may lead to prosecution or civil proceedings. Rhondda Cynon Taf CBC 100023458 20096



# ALTERNATIVE SITE REGISTER

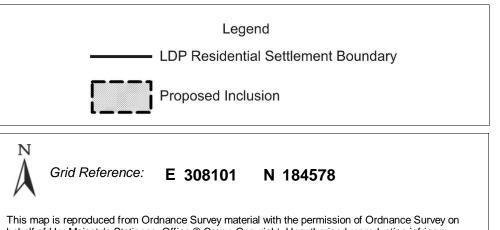
#### AMEND RESIDENTIAL SETTLEMENT BOUNDARY

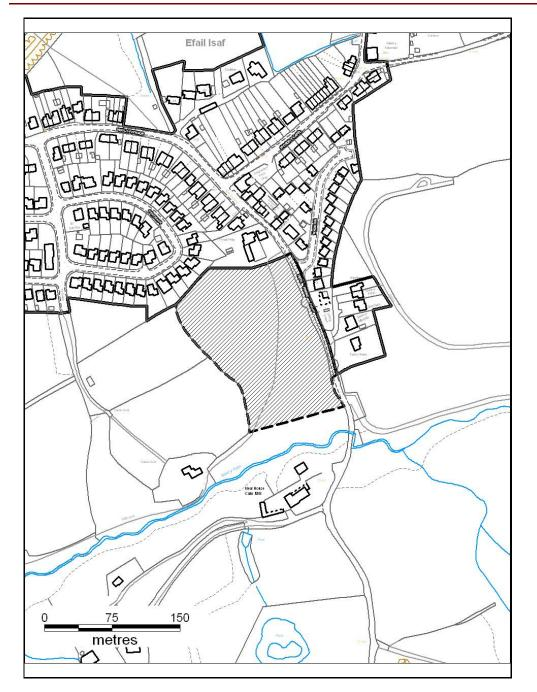
Alternative Site Number: AS (S) 28

Site: Land adjacent to Meadow View, north of Heol Dowlais

Proposed Alternative Use: Include within Residential Settlement Boundary

Settlement: Efail Isaf





## ALTERNATIVE SITE REGISTER

### AMEND RESIDENTIAL SETTLEMENT BOUNDARY

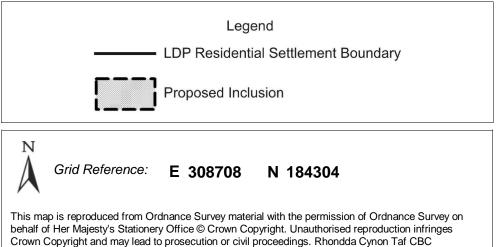
Alternative Site Number: AS (S) 29

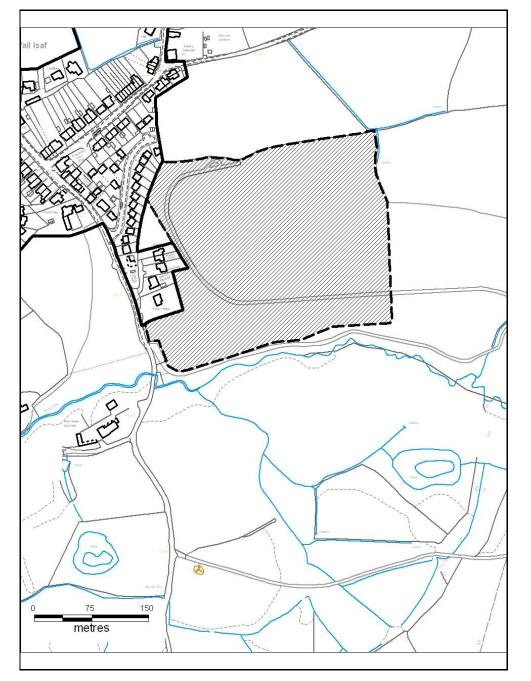
Site: Ffrwd Philip Farm

Proposed Alternative Use: Include within Residential Settlement Boundary

Settlement: Efail Isaf

100023458 20096





## ALTERNATIVE SITE REGISTER

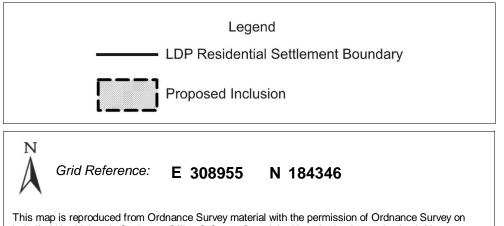
#### AMEND RESIDENTIAL SETTLEMENT BOUNDARY

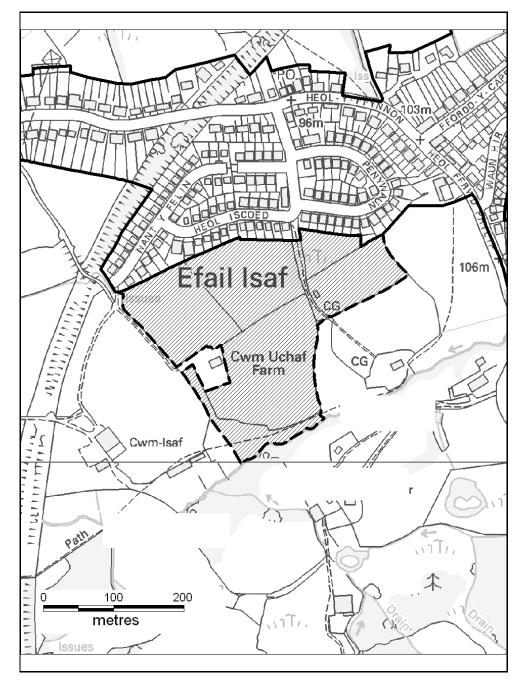
Alternative Site Number: AS (S) 30

Site: Land at Garth Farm

Proposed Alternative Use: Include within Residential Settlement Boundary

Settlement: Efail Isaf





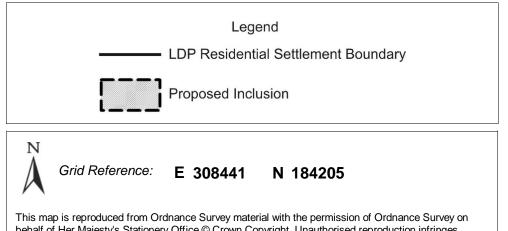
### ALTERNATIVE SITE REGISTER AMEND RESIDENTIAL SETTLEMENT BOUNDARY

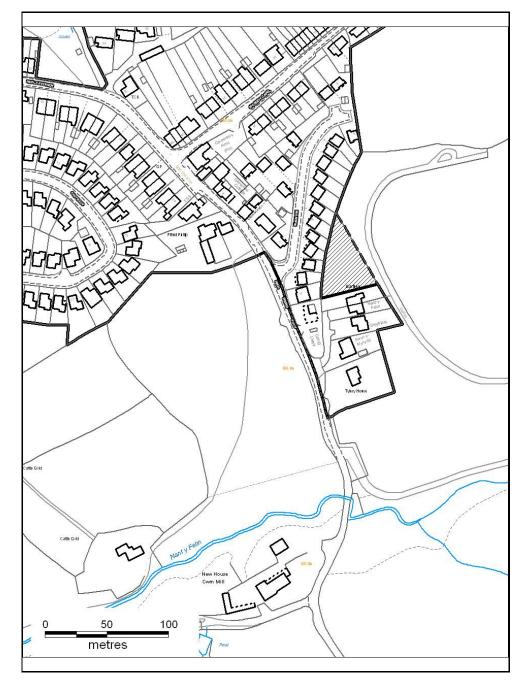
Alternative Site Number: AS (S) 31

Site: Land south of Heol Iscoed

Proposed Alternative Use: Include within Residential Settlement Boundary

Settlement: Efail Isaf





## ALTERNATIVE SITE REGISTER

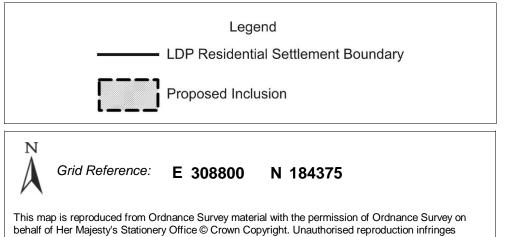
### AMEND RESIDENTIAL SETTLEMENT BOUNDARY

Alternative Site Number: AS (S) 32

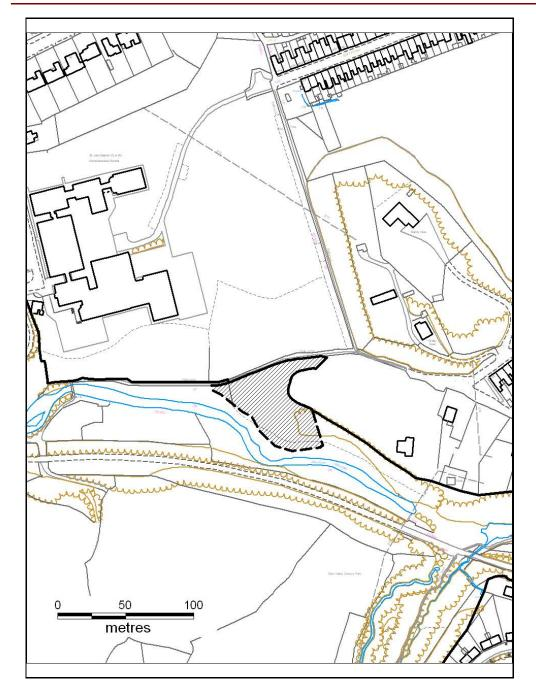
Site: Garthlyn, Heol Ffrwd Philip

Proposed Alternative Use: Include within Residential Settlement Boundary

Settlement: Efail Isaf



behalf of Her Majesty's Stationery Office © Crown Copyright. Unauthorised reproduction infrin Crown Copyright and may lead to prosecution or civil proceedings. Rhondda Cynon Taf CBC 100023458 20096



# ALTERNATIVE SITE REGISTER

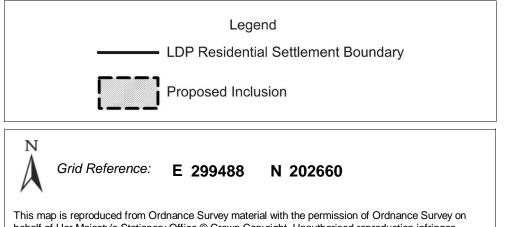
### AMEND RESIDENTIAL SETTLEMENT BOUNDARY

Alternative Site Number: AS (S) 33

Site: Land at Afon Ddar Close

Proposed Alternative Use: Include within Residential Settlement Boundary

Settlement: Gadlys





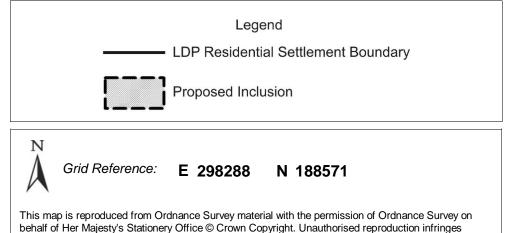
### ALTERNATIVE SITE REGISTER AMEND RESIDENTIAL SETTLEMENT BOUNDARY

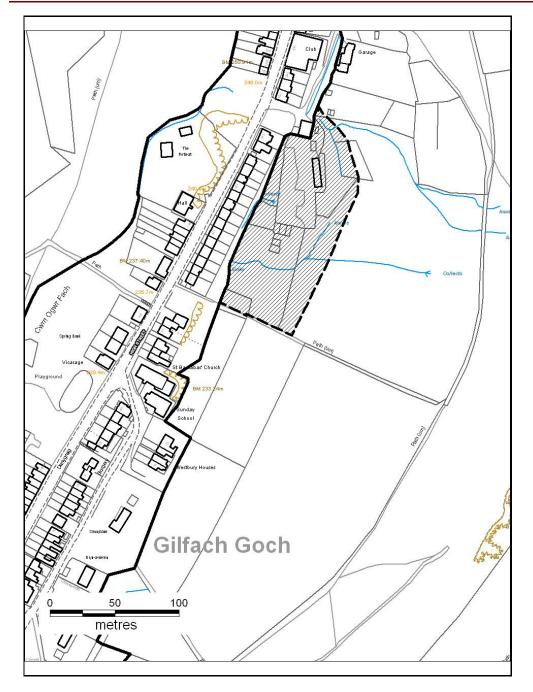
Alternative Site Number: AS (S) 34

Site: North of Ty Coch, Heathlands

Proposed Alternative Use: Include within Residential Settlement Boundary

Settlement: Gilfach Goch





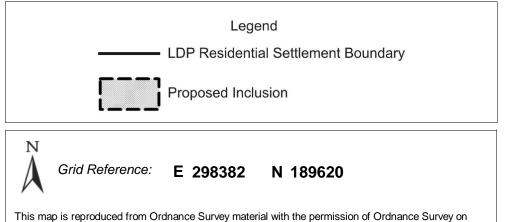
### ALTERNATIVE SITE REGISTER AMEND RESIDENTIAL SETTLEMENT BOUNDARY

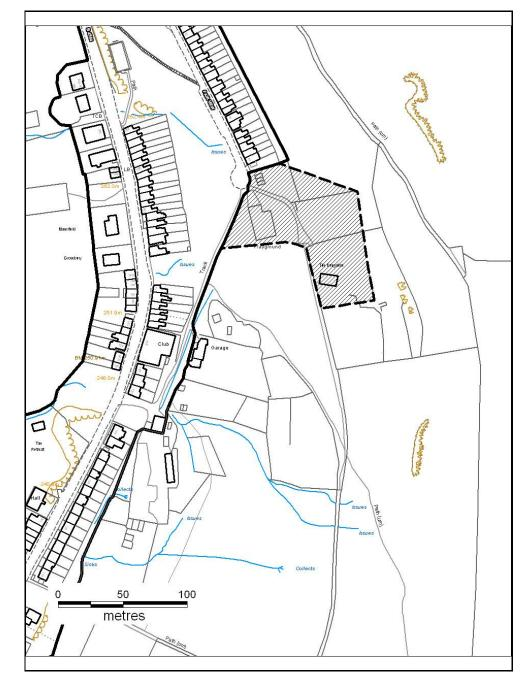
Alternative Site Number: AS (S) 35

*Site:* Land to the rear of High Street

Proposed Alternative Use: Include within Residential Settlement Boundary

Settlement: Gilfach Goch





## ALTERNATIVE SITE REGISTER

#### AMEND RESIDENTIAL SETTLEMENT BOUNDARY

Alternative Site Number: AS (S) 36

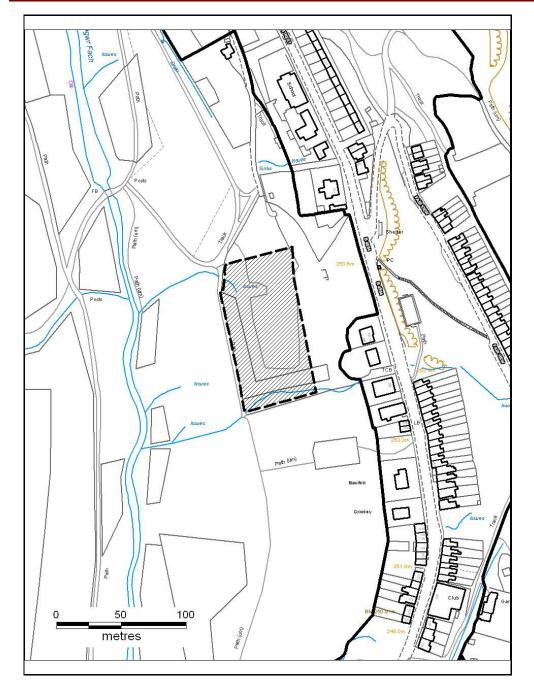
100023458 20096

Site: Land at Fairview

Proposed Alternative Use: Include within Residential Settlement Boundary

Settlement: Gilfach Goch





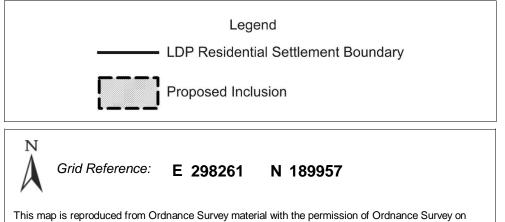
## ALTERNATIVE SITE REGISTER AMEND RESIDENTIAL SETTLEMENT BOUNDARY

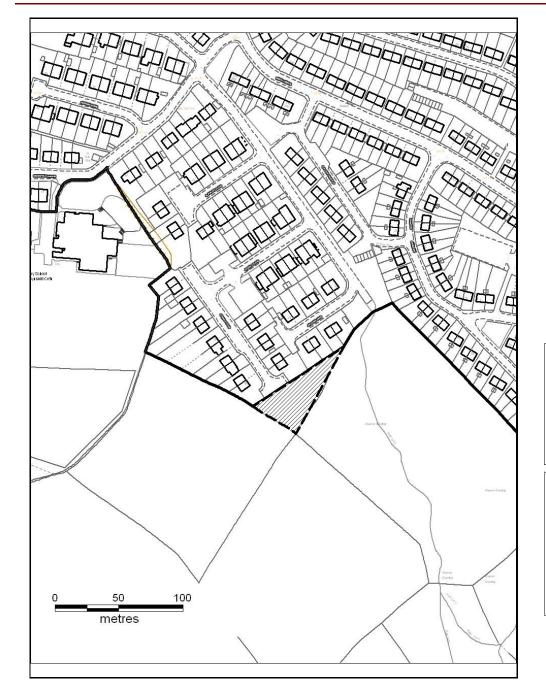
Alternative Site Number: AS (S) 37

*Site:* Land to the south of High Street

Proposed Alternative Use: Include within Residential Settlement Boundary

Settlement: Gilfach Goch





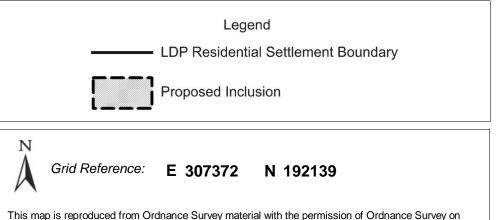
## ALTERNATIVE SITE REGISTER AMEND RESIDENTIAL SETTLEMENT BOUNDARY

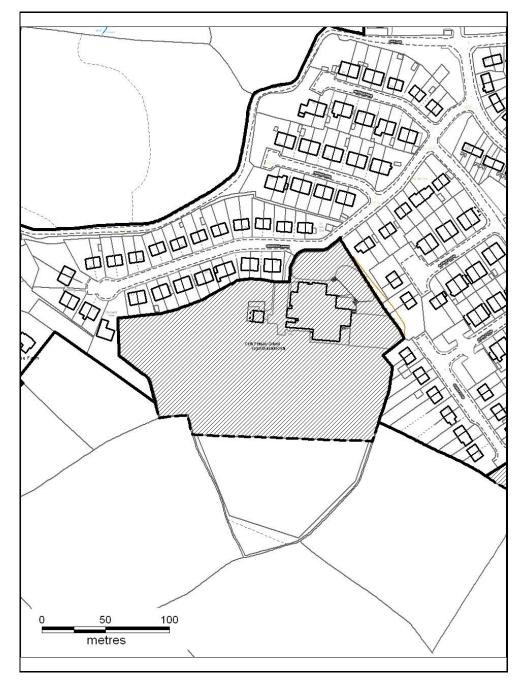
Alternative Site Number: AS (S) 38

*Site:* Land at the end of Conway Close

Proposed Alternative Use: Include within Residential Settlement Boundary

Settlement: Glyncoch





## ALTERNATIVE SITE REGISTER AMEND RESIDENTIAL SETTLEMENT BOUNDARY

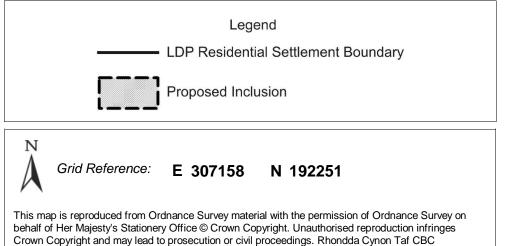
Alternative Site Number: AS (S) 39

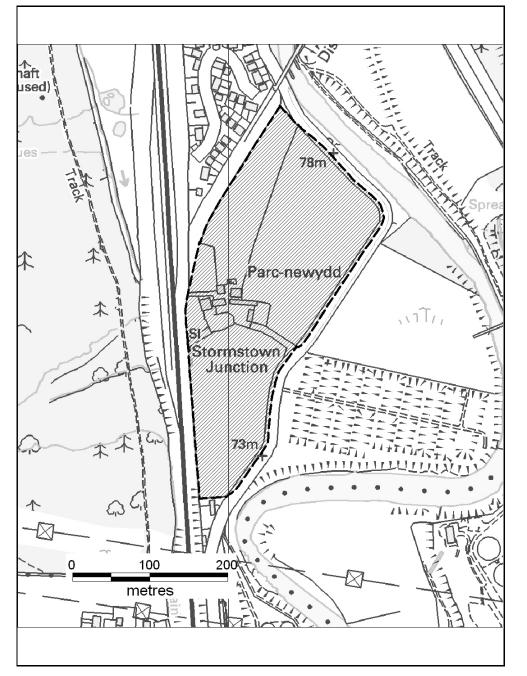
Site: Cefn Primary School

Proposed Alternative Use: Include within Residential Settlement Boundary

Settlement: Glyncoch

100023458 20096





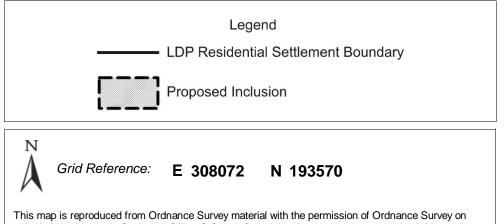
### ALTERNATIVE SITE REGISTER AMEND RESIDENTIAL SETTLEMENT BOUNDARY

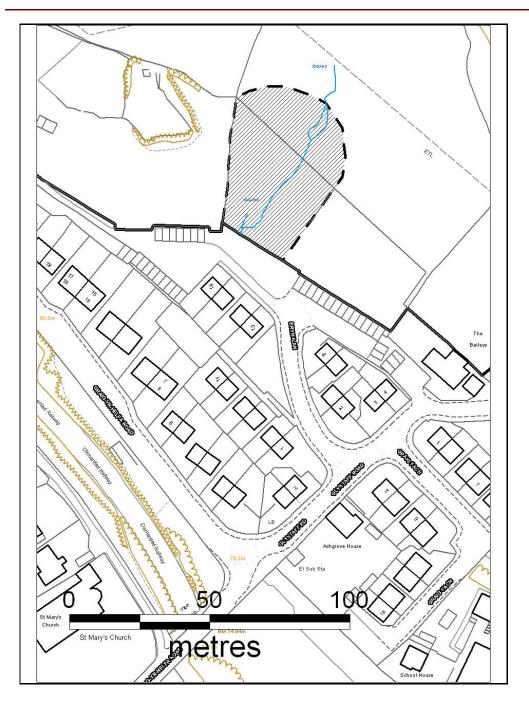
Alternative Site Number: AS (S) 40

Site: Land south of Grovers Field

Proposed Alternative Use: Include within Residential Settlement Boundary

Settlement: Glyncoch





# ALTERNATIVE SITE REGISTER

### AMEND RESIDENTIAL SETTLEMENT BOUNDARY

Alternative Site Number: AS (S) 41

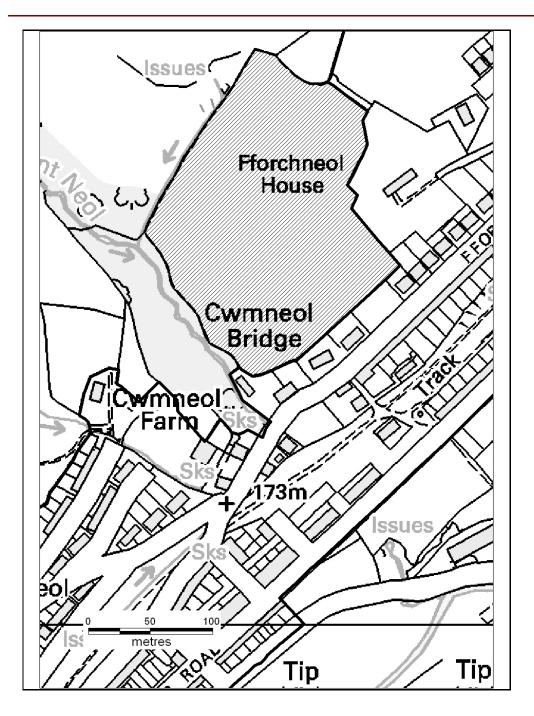
Site: Land at Bryn llan

Proposed Alternative Use: Include within Residential Settlement Boundary

Settlement: Glyntaf

100023458 20096





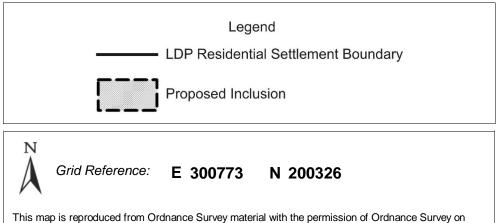
### ALTERNATIVE SITE REGISTER AMEND RESIDENTIAL SETTLEMENT BOUNDARY

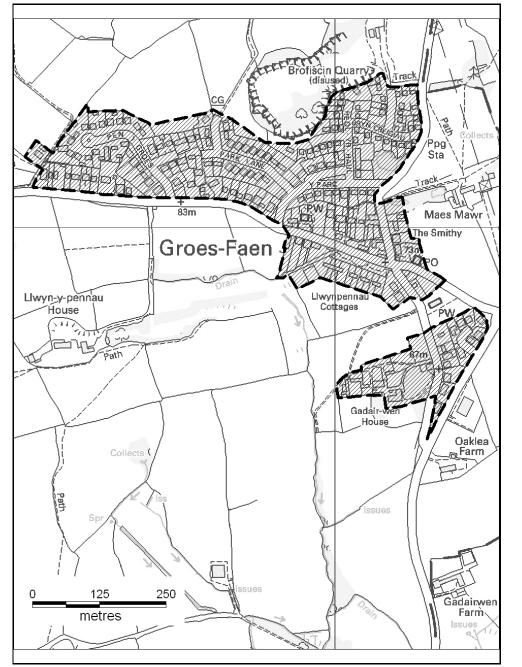
Alternative Site Number: AS (S) 42

Site: Land at Fforchneol Row

Proposed Alternative Use: Include within Residential Settlement Boundary

Settlement: Godreaman





# ALTERNATIVE SITE REGISTER

### AMEND RESIDENTIAL SETTLEMENT BOUNDARY

Alternative Site Number: AS (S) 43

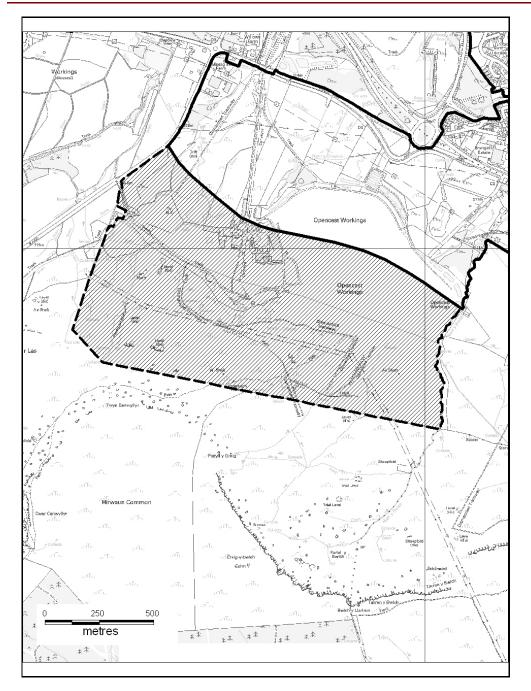
Site: Groesfaen

Proposed Alternative Use: Include within Residential Settlement Boundary

Settlement: Groesfaen

100023458 20096





# ALTERNATIVE SITE REGISTER

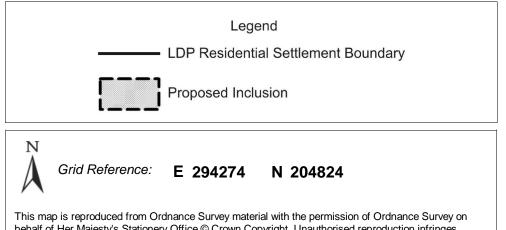
### AMEND RESIDENTIAL SETTLEMENT BOUNDARY

Alternative Site Number: AS (S) 44

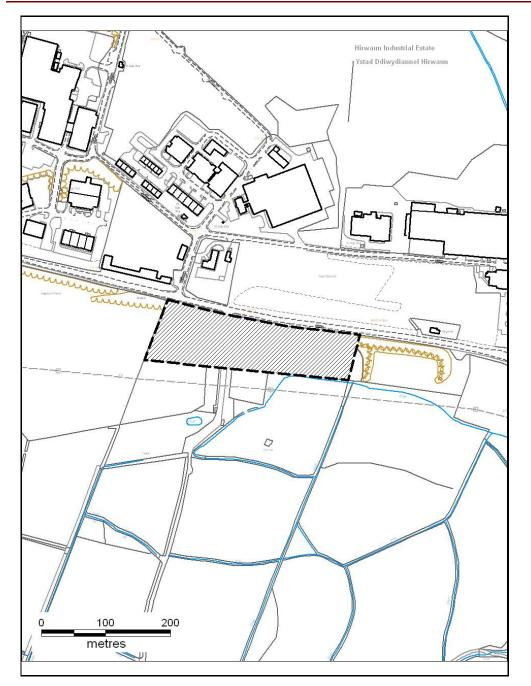
Site: Land at Hirwaun

Proposed Alternative Use: Include within Residential Settlement Boundary

Settlement: Hirwaun



behalf of Her Majesty's Stationery Office © Crown Copyright. Unauthorised reproduction infringes Crown Copyright and may lead to prosecution or civil proceedings. Rhondda Cynon Taf CBC 100023458 20096



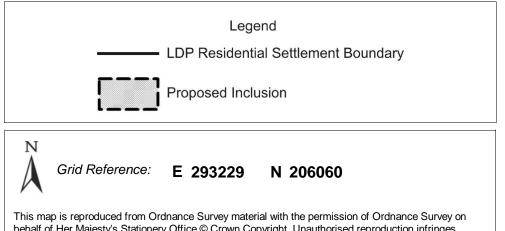
### ALTERNATIVE SITE REGISTER AMEND RESIDENTIAL SETTLEMENT BOUNDARY

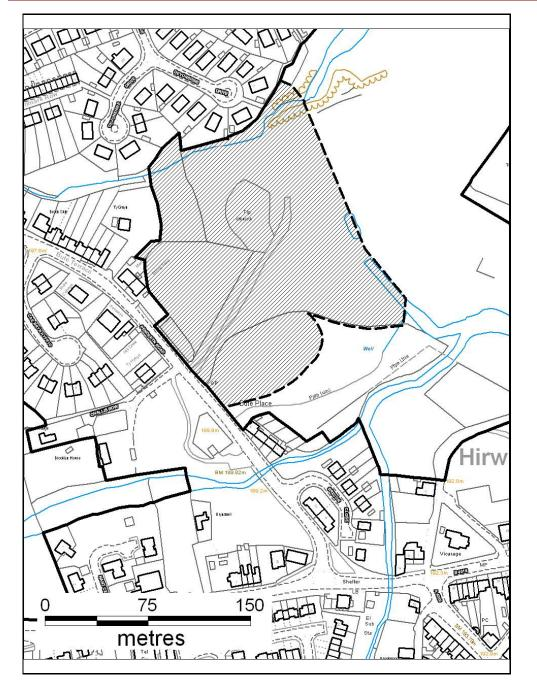
Alternative Site Number: AS (S) 45

Site: Land adjacent to Rhigos Road

Proposed Alternative Use: Include within Residential Settlement Boundary

Settlement: Hirwaun





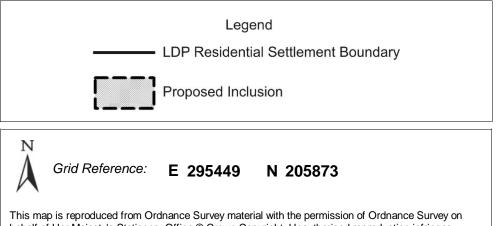
## ALTERNATIVE SITE REGISTER AMEND RESIDENTIAL SETTLEMENT BOUNDARY

Alternative Site Number: AS (S) 46

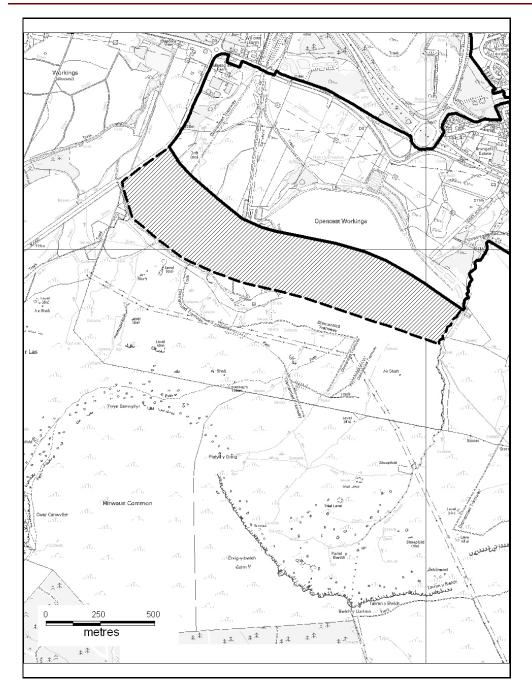
Site: Land rear of Bute Terrace

Proposed Alternative Use: Include within Residential Settlement Boundary

Settlement: Hirwaun



behalf of Her Majesty's Stationery Office © Crown Copyright. Unauthorised reproduction infringes Crown Copyright and may lead to prosecution or civil proceedings. Rhondda Cynon Taf CBC 100023458 20096



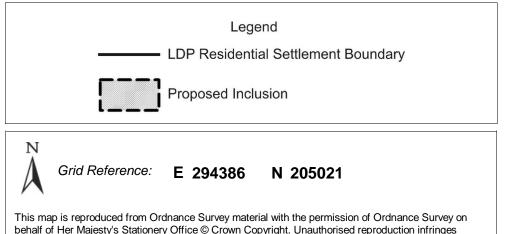
### ALTERNATIVE SITE REGISTER AMEND RESIDENTIAL SETTLEMENT BOUNDARY

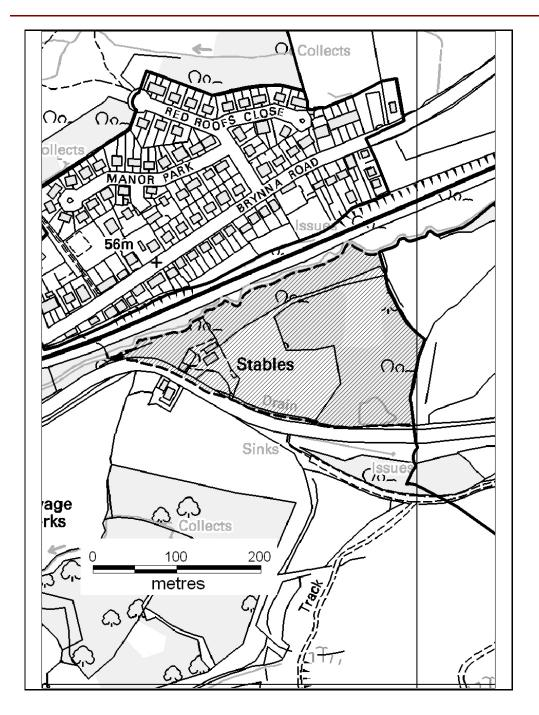
Alternative Site Number: AS (S) 47

Site: Land South of Hirwaun

Proposed Alternative Use: Include within Residential Settlement Boundary

Settlement: Hirwaun





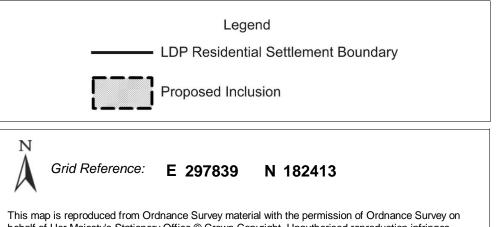
## ALTERNATIVE SITE REGISTER AMEND RESIDENTIAL SETTLEMENT BOUNDARY

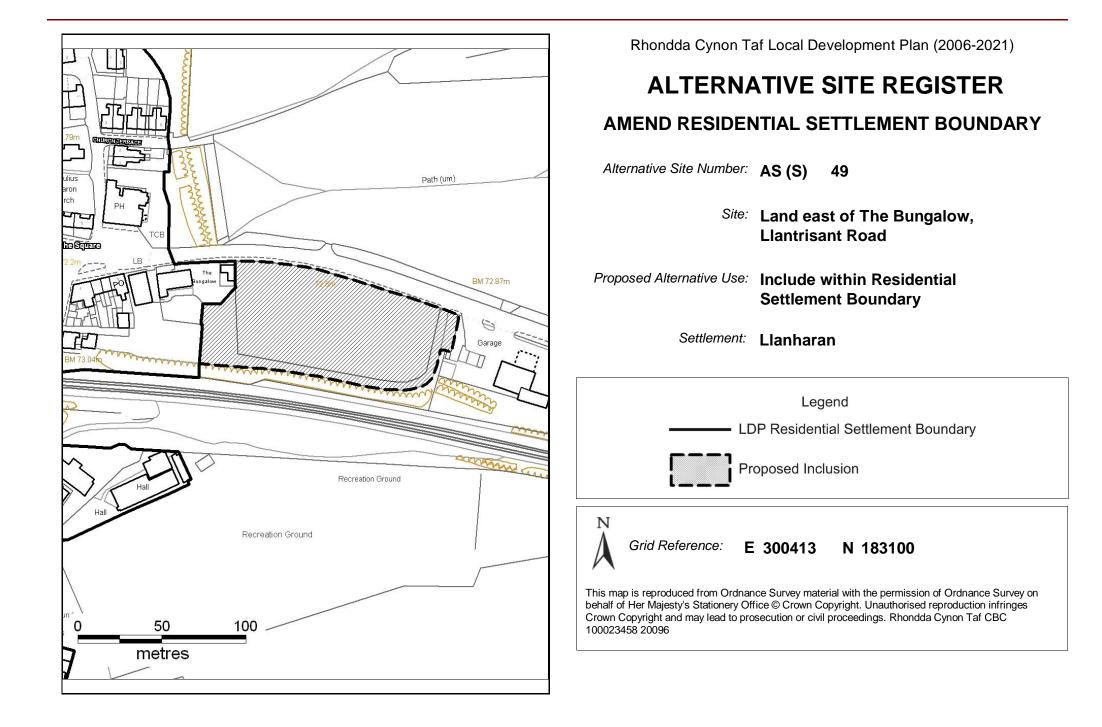
Alternative Site Number: AS (S) 48

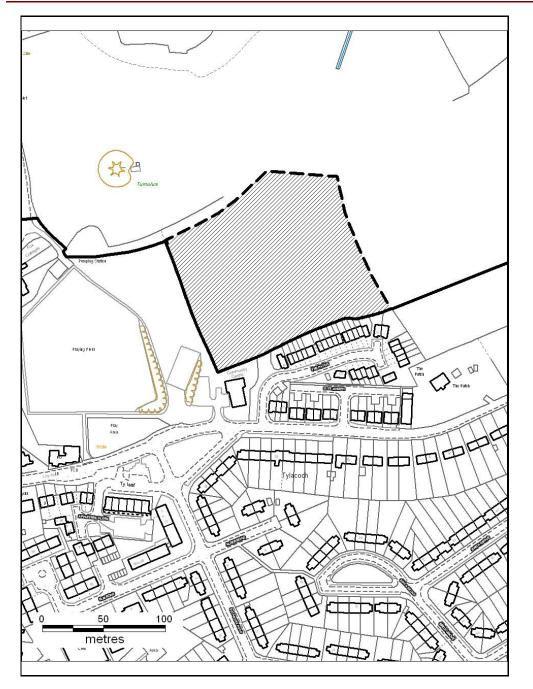
Site: Land at Tyn-y-Caeau

Proposed Alternative Use: Include within Residential Settlement Boundary

Settlement: Llanharan







## ALTERNATIVE SITE REGISTER AMEND RESIDENTIAL SETTLEMENT BOUNDARY

Alternative Site Number: AS (S) 50

*Site:* Land to the north of The Patch

Proposed Alternative Use: Include within Residential Settlement Boundary

Settlement: Llanharry

