

ALTERNATIVE SITE REGISTER NEW SITES

Alternative Site Number: AS (N) 121

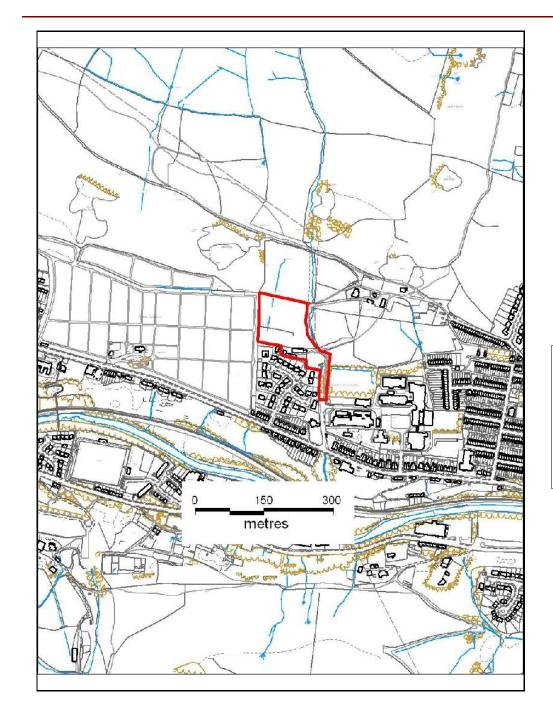
Site: Land at Ty Draw, Gelliwion

Proposed Alternative Use: Residential

Settlement: Pontypridd

N A

Grid Reference: E 305694 N 189047



ALTERNATIVE SITE REGISTER NEW SITES

Alternative Site Number: AS (N) 122

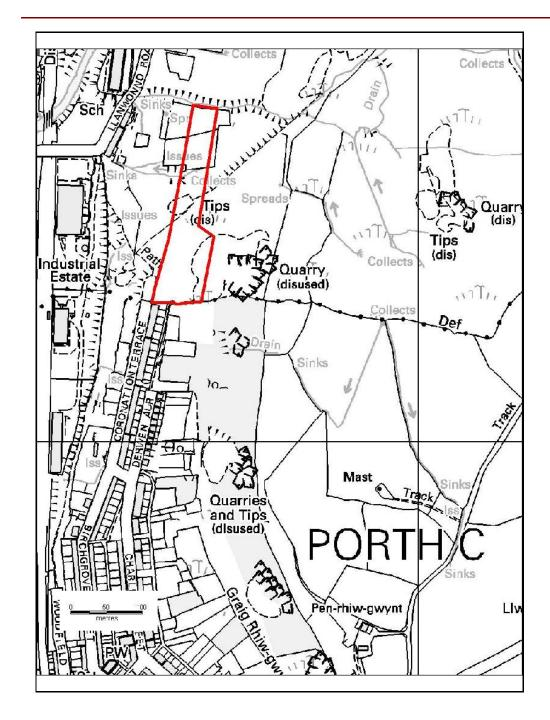
Site: Land at Mount Pleasant

Proposed Alternative Use: Residential

Settlement: Porth



Grid Reference: E 301632 N 191989



ALTERNATIVE SITE REGISTER NEW SITES

Alternative Site Number: AS (N) 123

Site: Large site off Llanwonno Road /Lady Lewis Tip

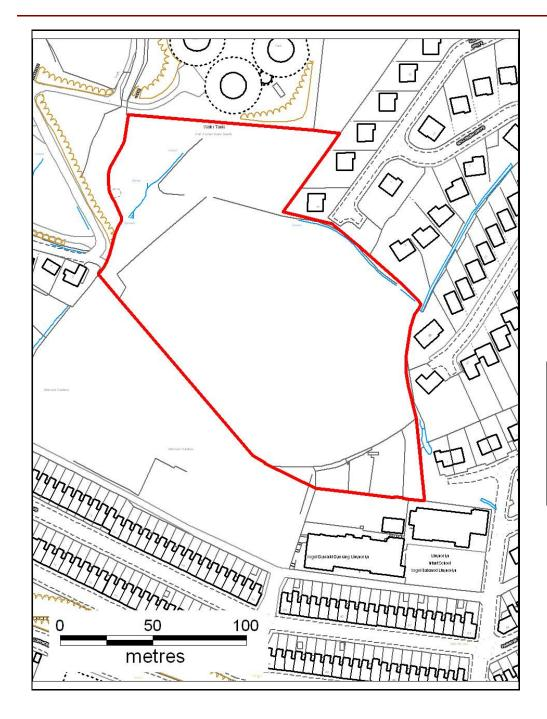
Lady Lewis II

Proposed Alternative Use: Residential

Settlement: Porth



Grid Reference: E 302672 N 192332



ALTERNATIVE SITE REGISTER NEW SITES

Alternative Site Number: AS (N) 124

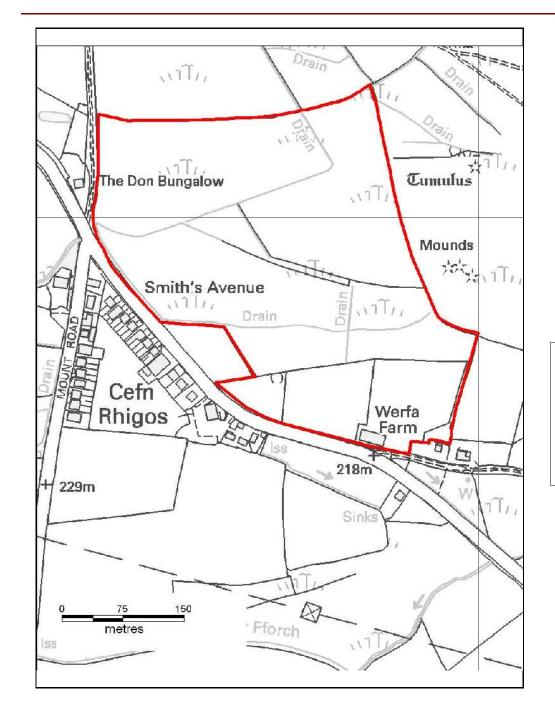
Site: Land off Hollybush
Grove/Penrhiwgwynt Road

Proposed Alternative Use: Residential

Settlement: Porth



Grid Reference: E 303097 N 191310



ALTERNATIVE SITE REGISTER NEW SITES

Alternative Site Number: AS (N) 125

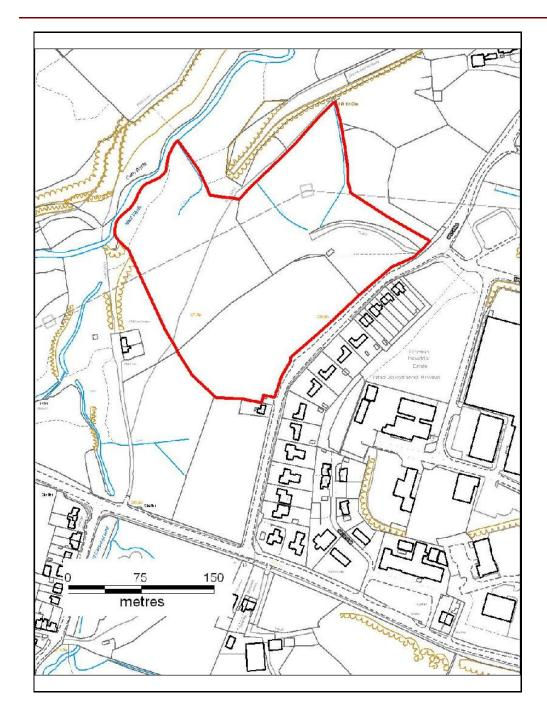
Site: Werfa Farm

Proposed Alternative Use: Residential

Settlement: Rhigos



Grid Reference: E 291763 N 206936



ALTERNATIVE SITE REGISTER NEW SITES

Alternative Site Number: AS (N) 126

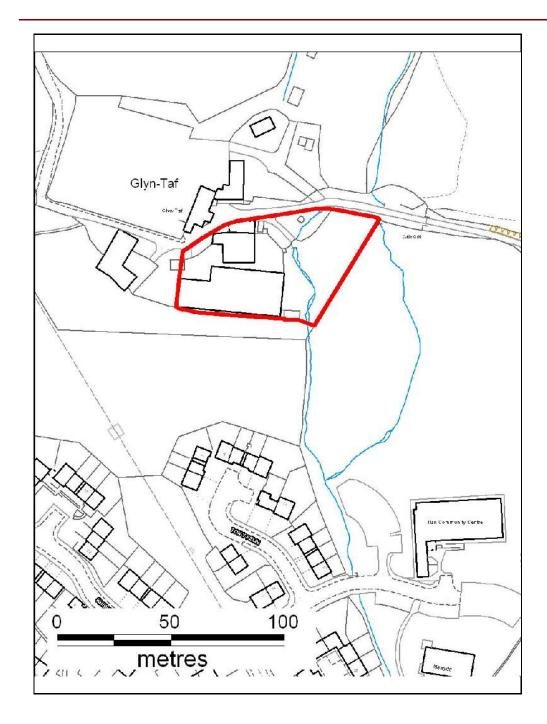
Site: Land at Halt Road

Proposed Alternative Use: Residential

Settlement: Rhigos



Grid Reference: E 292658 N 206597



ALTERNATIVE SITE REGISTER NEW SITES

Alternative Site Number: AS (N) 127

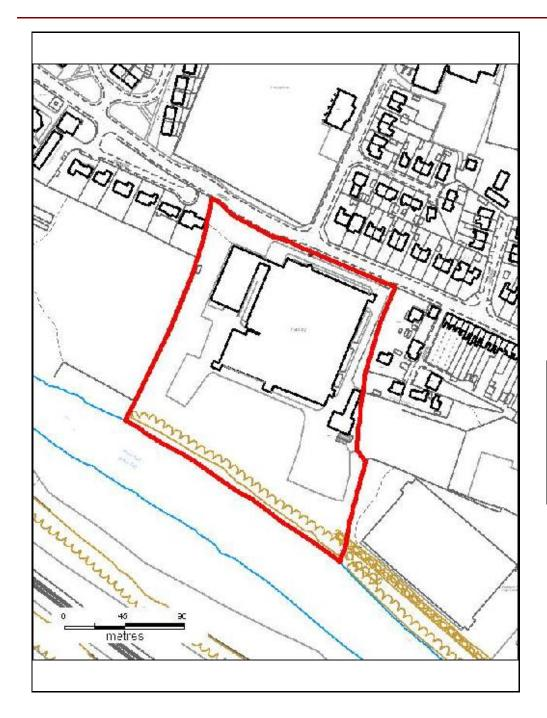
Site: Land adjacent to Glyn Taff Farm

Proposed Alternative Use: Residential

Settlement: Rhydyfelin

N N

Grid Reference: E 309372 N 188971



ALTERNATIVE SITE REGISTER NEW SITES

Alternative Site Number: AS (N) 128

Site: Alexon Site, Cardiff Road

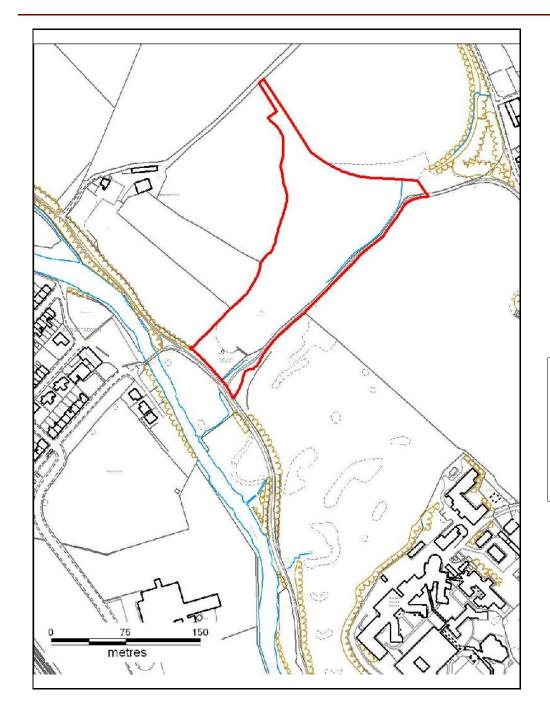
Proposed Alternative Use: Mixes Use - Retail, Residential,

Community Use.

Settlement: Rhydyfelin



Grid Reference: E 309268 N 187638



ALTERNATIVE SITE REGISTER NEW SITES

Alternative Site Number: AS (N) 129

Site: Land at Ysgubor-wen Farm

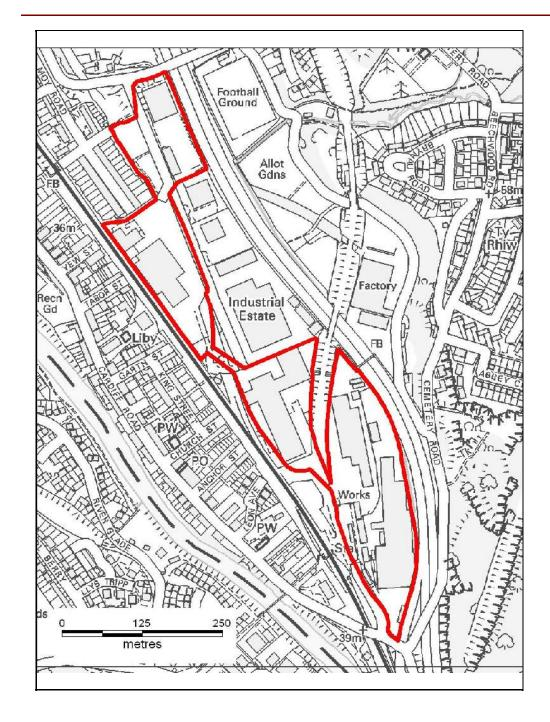
Proposed Alternative Use: Include in Robertstown Strategic

Site

Settlement: Robertstown



Grid Reference: E 300394 N 203556



ALTERNATIVE SITE REGISTER NEW SITES

Alternative Site Number: AS (N) 130

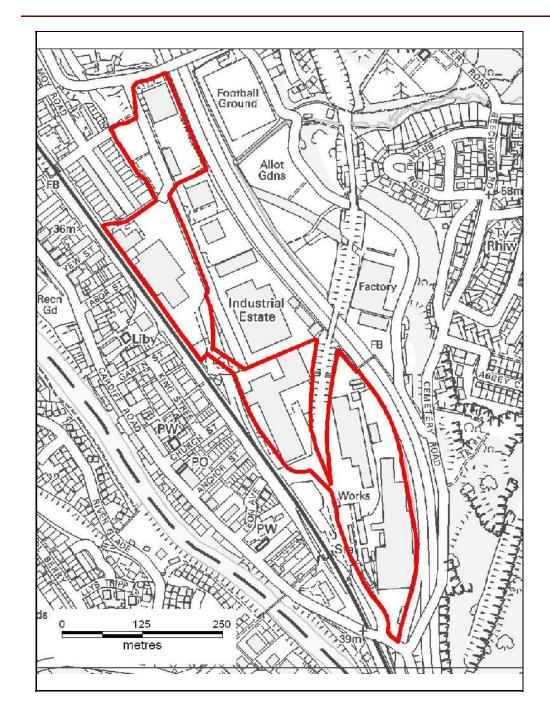
Site: Forgemasters Site

Proposed Alternative Use: Employment

Settlement: Taffs Well

N

Grid Reference: E 302839 N 200384



ALTERNATIVE SITE REGISTER NEW SITES

Alternative Site Number: AS (N) 131


Site: Forgemasters Site

Proposed Alternative Use: Retail

Settlement: Taffs Well

N

Grid Reference: E 302839 N 200384



ALTERNATIVE SITE REGISTER NEW SITES

Alternative Site Number: AS (N) 132

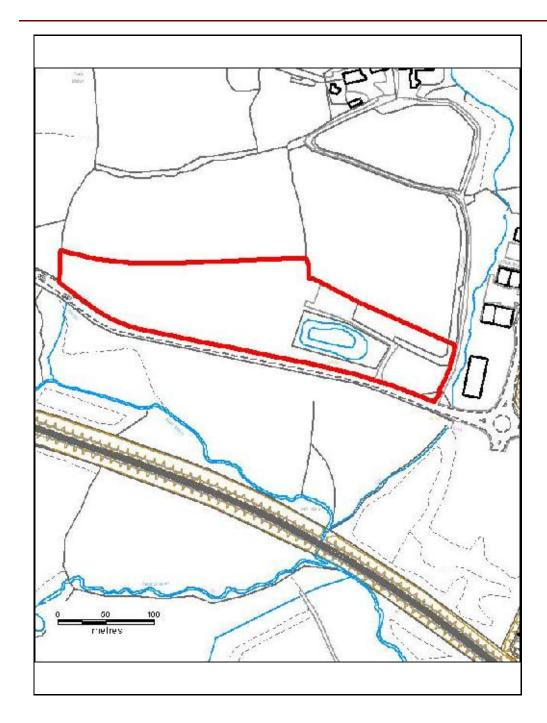
Site: Forgemasters Site

Proposed Alternative Use: Residential

Settlement: Taffs Well

N A

Grid Reference: E 302839 N 200384



ALTERNATIVE SITE REGISTER NEW SITES

Alternative Site Number: AS (N) 133

Site: Land at Garth Isaf Farm

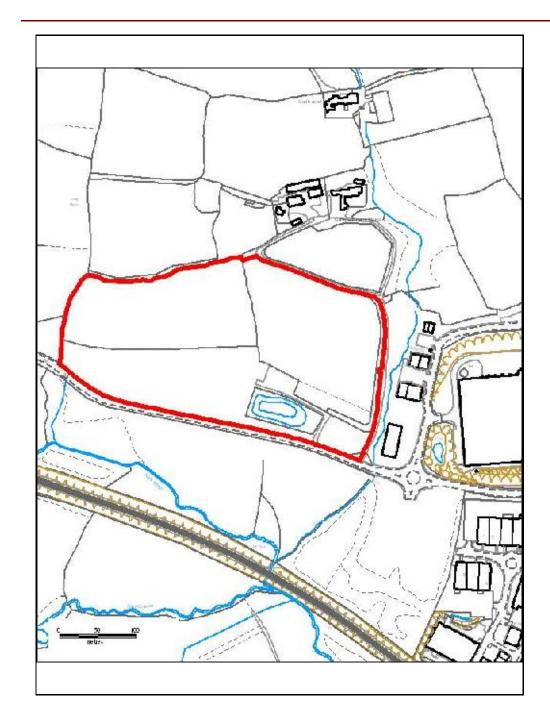
Proposed Alternative Use: Residential, Commercial or

Industrial

Settlement: Talbot Green



Grid Reference: E 302197 N 182643



ALTERNATIVE SITE REGISTER NEW SITES

Alternative Site Number: AS (N) 134

Site: Garth Isaf Farm

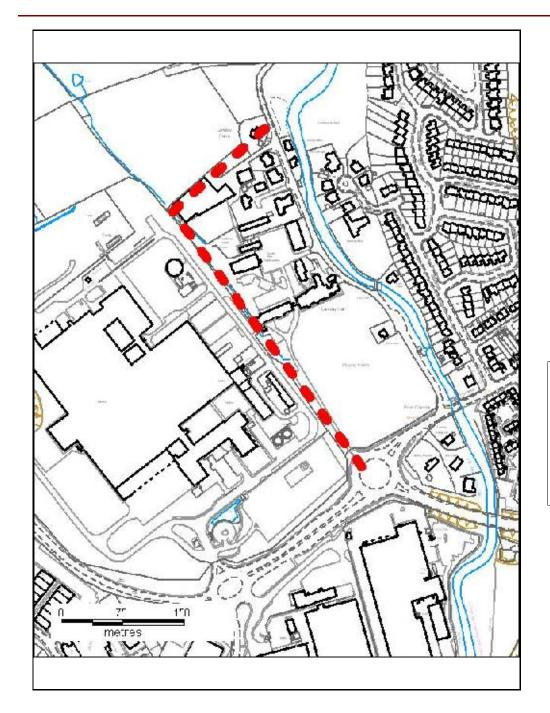
Proposed Alternative Use: Residential, Commercial or

Industrial Development

Settlement: Talbot Green



Grid Reference: E 302211 N 182709



ALTERNATIVE SITE REGISTER NEW SITES

Alternative Site Number: AS (N) 135

Site: Ynysmaerdy to Talbot Green Relief

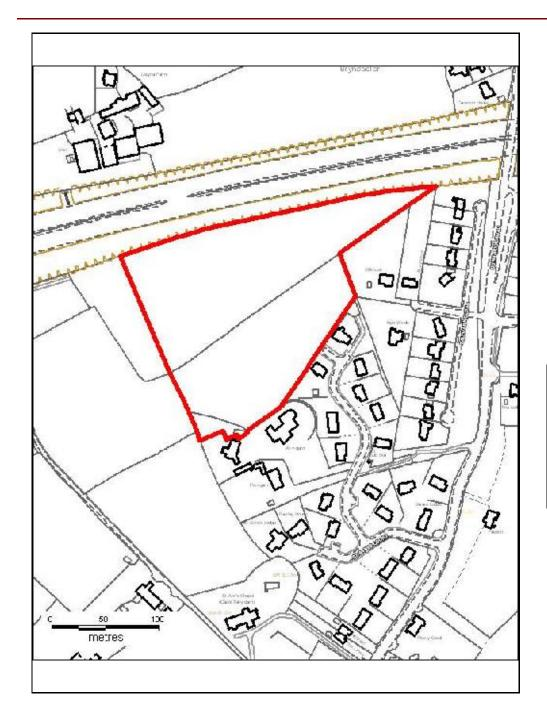
Road

Proposed Alternative Use: New road alignment

Settlement: Talbot Green

N

Grid Reference: E 303112 N 182770



ALTERNATIVE SITE REGISTER NEW SITES

Alternative Site Number: AS (N) 136

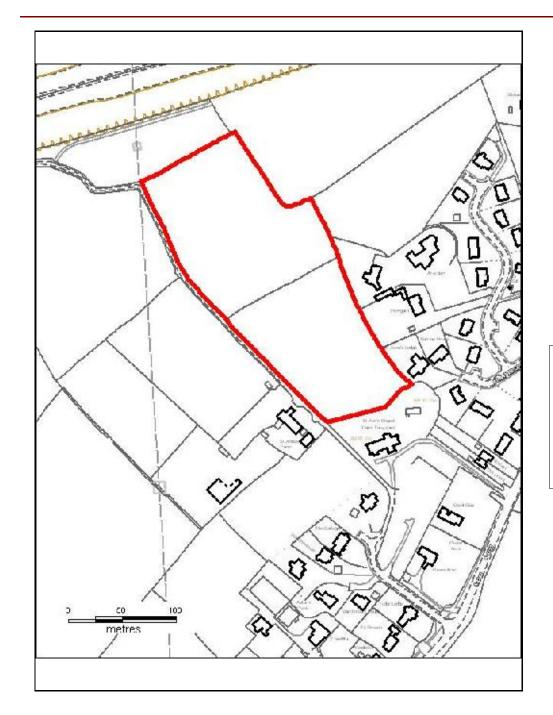
Site: Land South of the M4, North of St. Annes Court

Proposed Alternative Use: Residential

Settlement: Talygarn



Grid Reference: E 302675 N 180393



ALTERNATIVE SITE REGISTER NEW SITES

Alternative Site Number: AS (N) 137

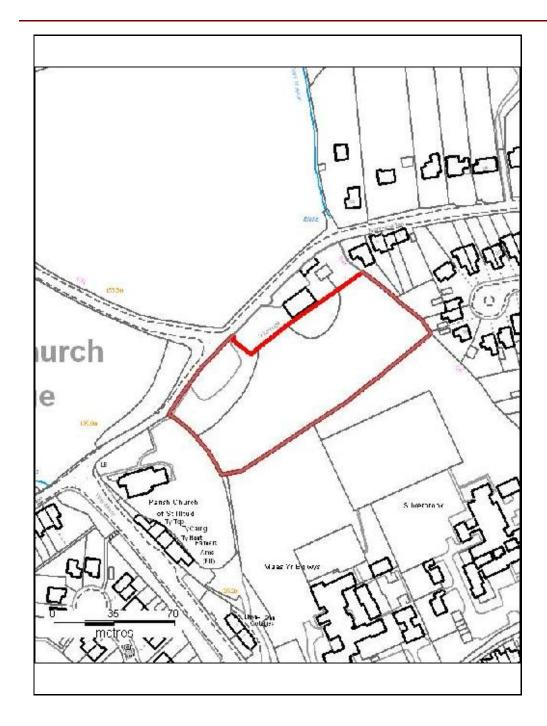
Site: Land at Talygarn

Proposed Alternative Use: Residential

Settlement: Talygarn



Grid Reference: E 302542 N 180265



ALTERNATIVE SITE REGISTER NEW SITES

Alternative Site Number: AS (N) 138

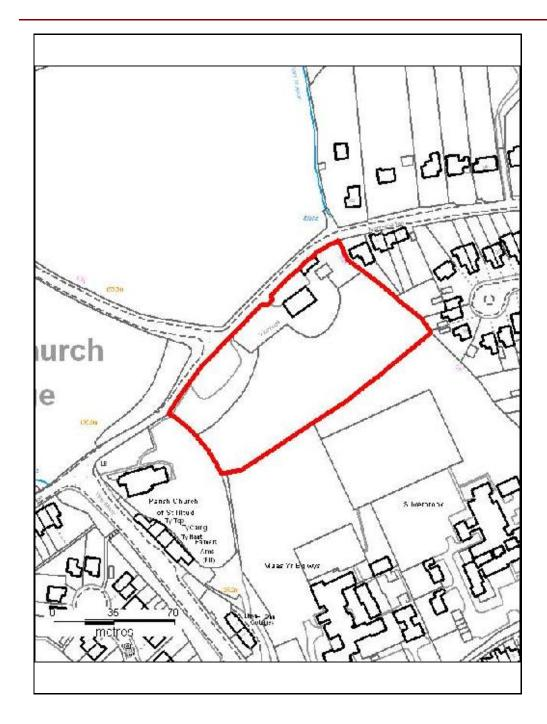
Site: Land at Church Road

Proposed Alternative Use: Residential

Settlement: Tonteg

N A

Grid Reference: E 308247 N 186667



ALTERNATIVE SITE REGISTER NEW SITES

Alternative Site Number: AS (N) 139

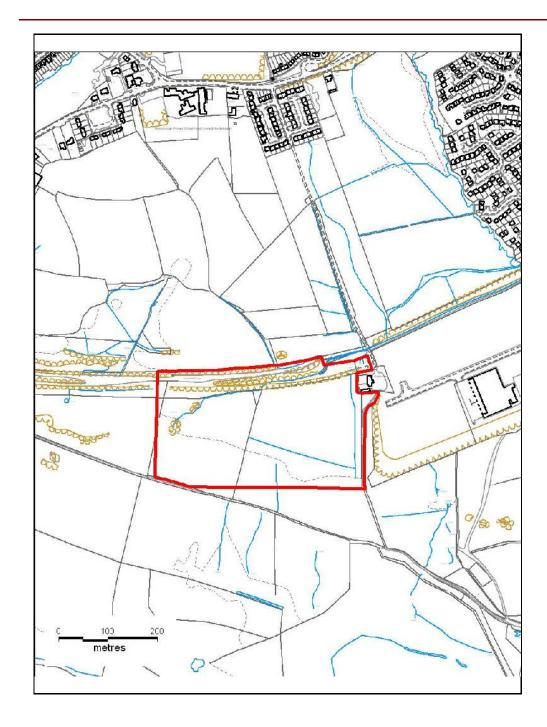
Site: Land at Church Road

Proposed Alternative Use: Residential

Settlement: Tonteg

Å

Grid Reference: E 308247 N 186676



ALTERNATIVE SITE REGISTER NEW SITES

Alternative Site Number: AS (N) 140

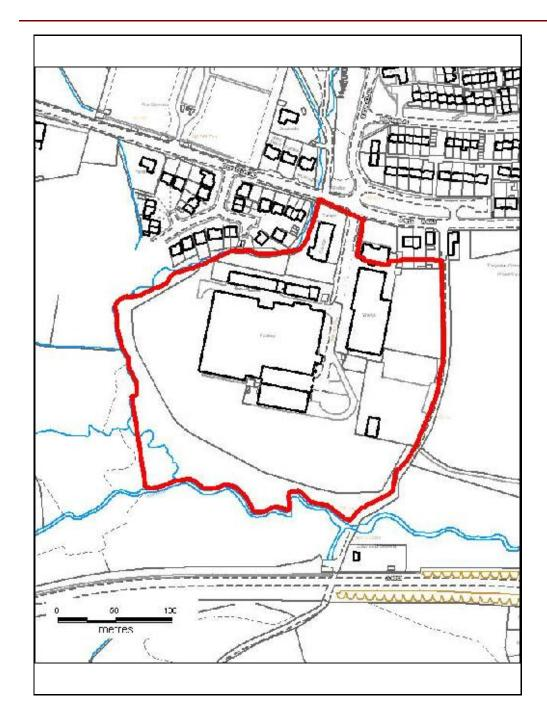
Site: Land at Parc Eirin

Proposed Alternative Use: Employment

Settlement: Tonyrefail

N

Grid Reference: E 298613 N 187418



ALTERNATIVE SITE REGISTER NEW SITES

Alternative Site Number: AS (N) 141

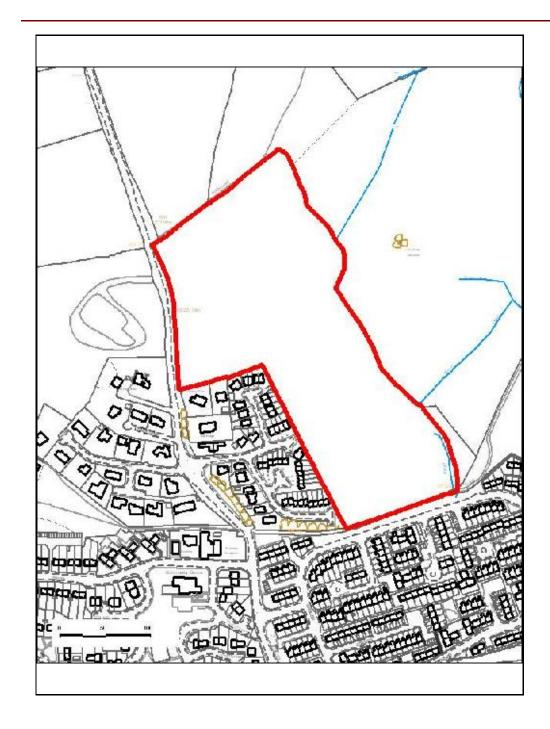
Site: Land South of Gilfach Road

Proposed Alternative Use: Residential

Settlement: Tonyrefail



Grid Reference: E 299877 N 187885



ALTERNATIVE SITE REGISTER NEW SITES

Alternative Site Number: AS (N) 142

Site: SSA 10.10 - Land east of Hafod Wen and north of Concorde Drive, Tonyrefail

Proposed Alternative Use: Residential

Settlement: Tonyrefail

Grid Reference: E 301805 N 188792



ALTERNATIVE SITE REGISTER NEW SITES

Alternative Site Number: AS (N) 143

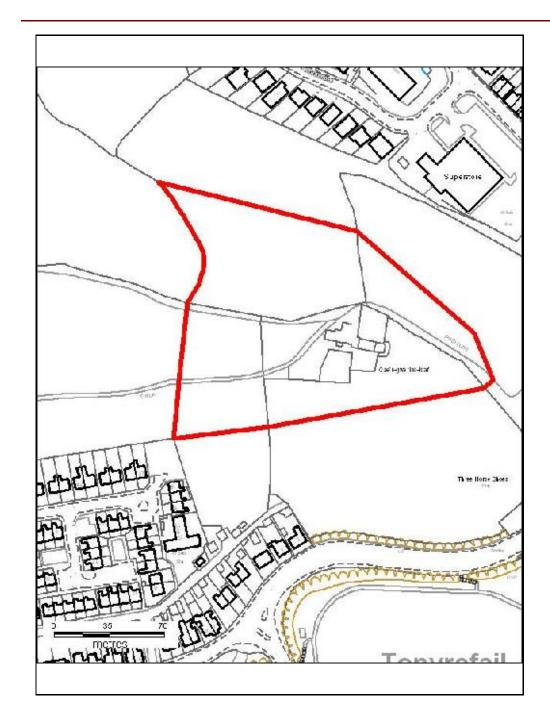
Site: St. Johns The Baptist's Church

Proposed Alternative Use: Residential

Settlement: Tonyrefail



Grid Reference: E 301759 N 188292



ALTERNATIVE SITE REGISTER NEW SITES

Alternative Site Number: AS (N) 144

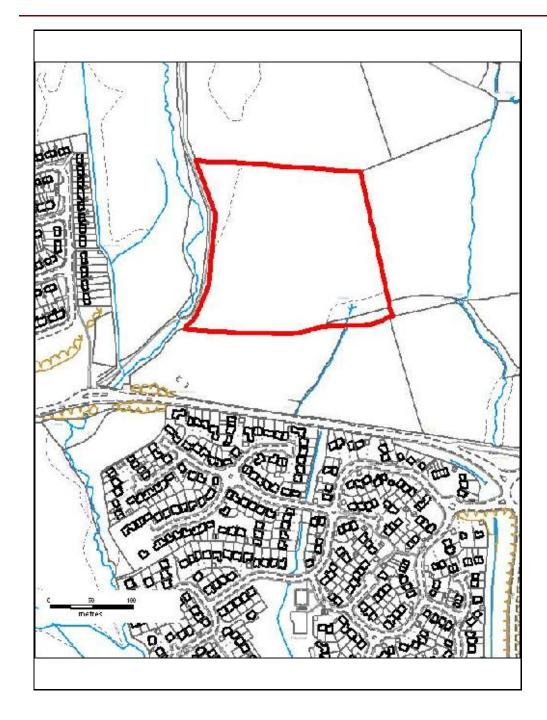
Site: SSA 10.2 - Trane Farm

Proposed Alternative Use: Residential

Settlement: Tonyrefail

N A

Grid Reference: E 300571 N 188343



ALTERNATIVE SITE REGISTER NEW SITES

Alternative Site Number: AS (N) 145

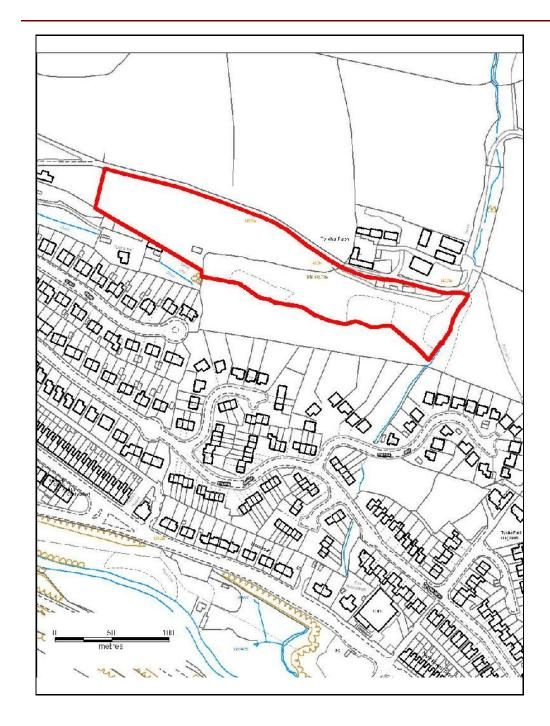
Site: Land at Trane Farm

Proposed Alternative Use: Residential

Settlement: Tonyrefail

Å

Grid Reference: E 299176 N 188395



ALTERNATIVE SITE REGISTER NEW SITES

Alternative Site Number: AS (N) 146

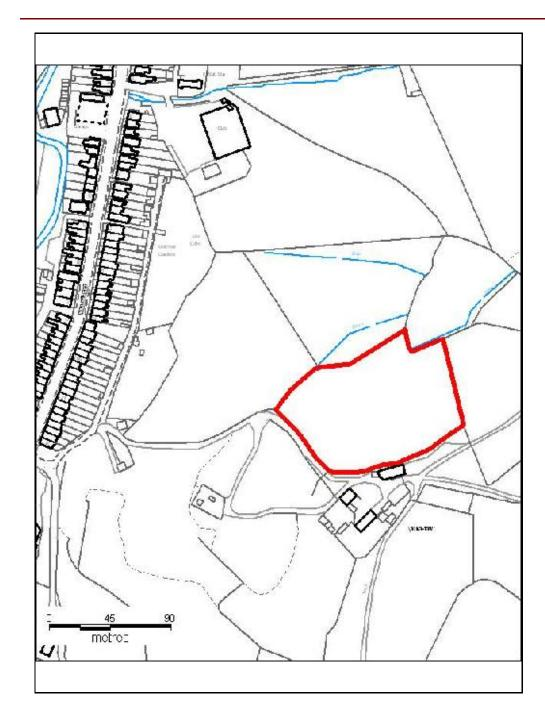
Site: Land at Tylcha Fach

Proposed Alternative Use: Residential

Settlement: Tonyrefail

N

Grid Reference: E 301496 N 186953



ALTERNATIVE SITE REGISTER NEW SITES

Alternative Site Number: AS (N) 147

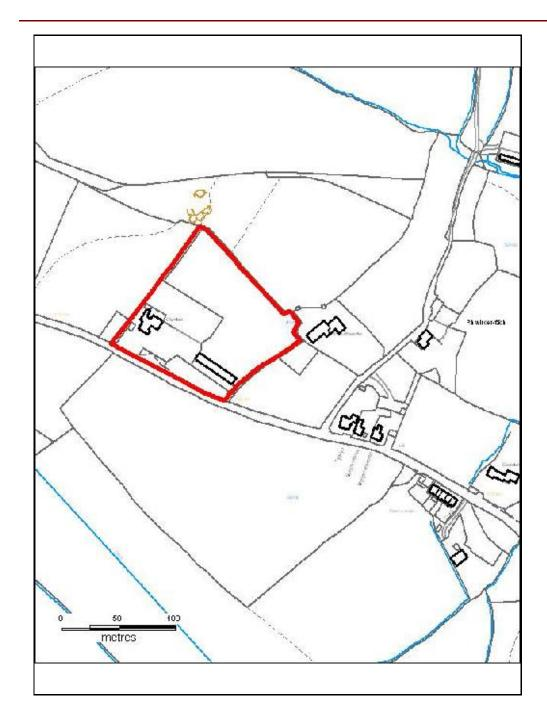
Site: Land off Mill Street

Proposed Alternative Use: Residential

Settlement: Tonyrefail



Grid Reference: E 301134 N 187759



ALTERNATIVE SITE REGISTER NEW SITES

Alternative Site Number: AS (N) 148

Site: Land at Glyndale / Rhiwinder Fach,

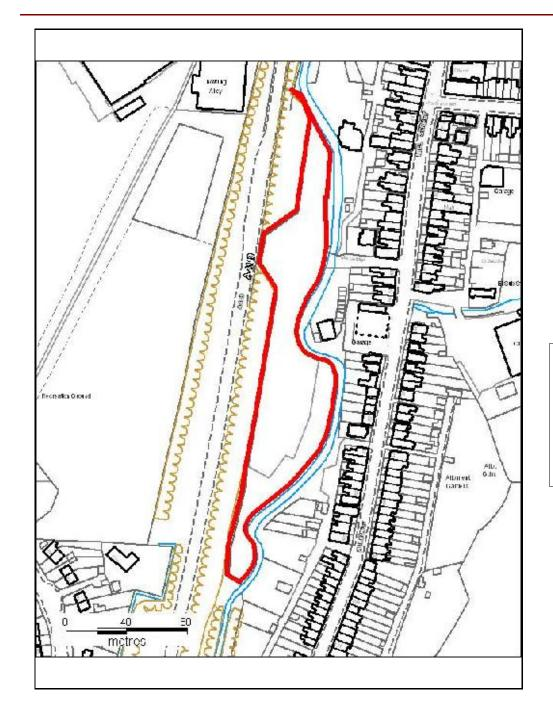
Pant y Brad

Proposed Alternative Use: Residential

Settlement: Tonyrefail

N

Grid Reference: E 302292 N 187958



ALTERNATIVE SITE REGISTER NEW SITES

Alternative Site Number: AS (N) 149

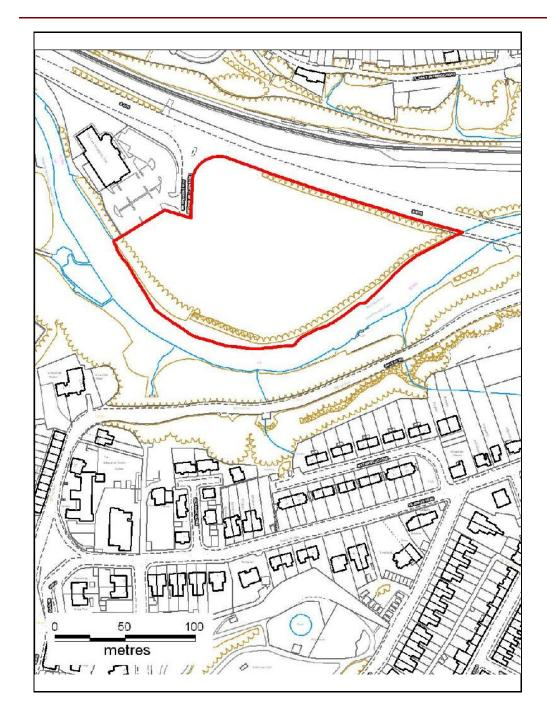
Site: Land rear of Mill Street

Proposed Alternative Use: Residential

Settlement: Tonyrefail



Grid Reference: E 300870 N 187962



ALTERNATIVE SITE REGISTER NEW SITES

Alternative Site Number: AS (N) 150

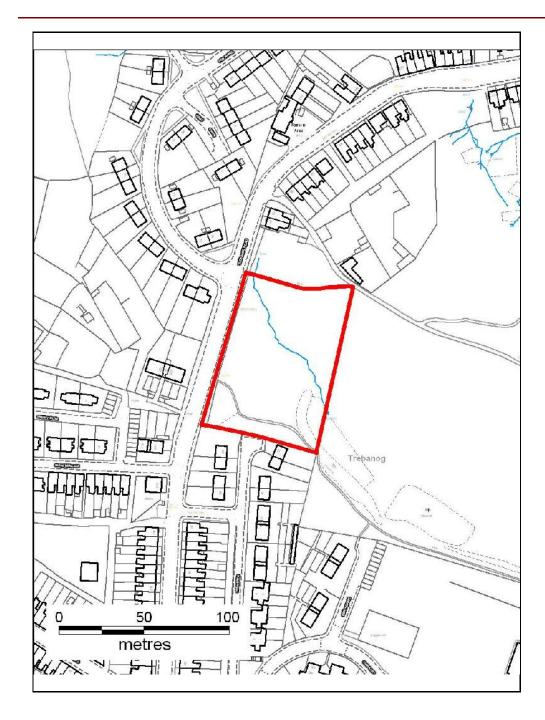
Site: Ynys Field Site, Dinas Road,

Proposed Alternative Use: Non Food Retail

Settlement: Trealaw



Grid Reference: E 300130 N 191941



ALTERNATIVE SITE REGISTER NEW SITES

Alternative Site Number: AS (N) 151

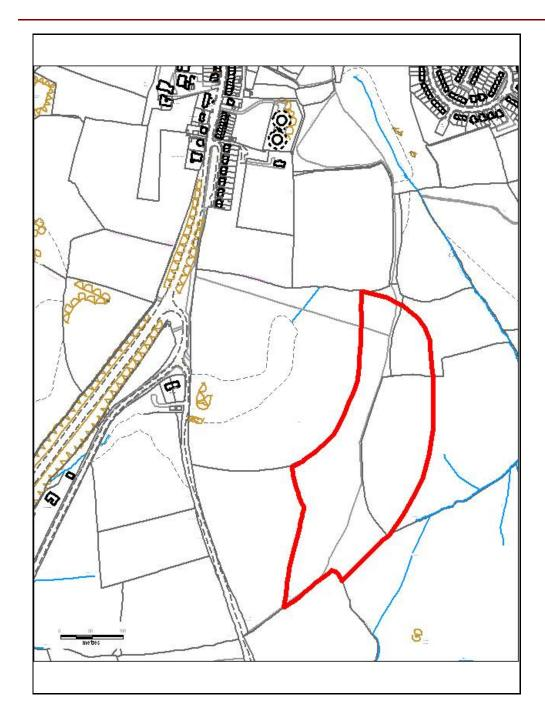
Site: Land fronting Trebanog Road (Rhiw Garn Fawr)

Proposed Alternative Use: Residential

Settlement: Trebanog

N

Grid Reference: E 301678 N 190227



ALTERNATIVE SITE REGISTER NEW SITES

Alternative Site Number: AS (N) 152

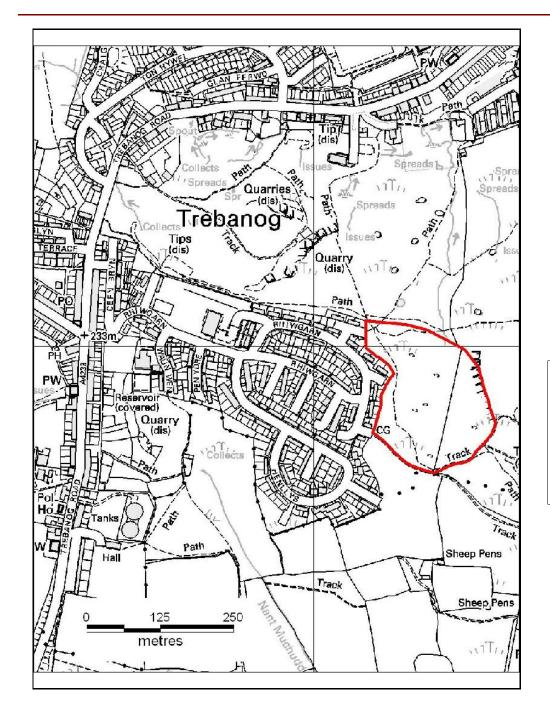
Site: Land south of Trebanog (Rhiw Garn Fawr)

Proposed Alternative Use: Residential

Settlement: Trebanog



Grid Reference: E 301818 N 189195



ALTERNATIVE SITE REGISTER NEW SITES

Alternative Site Number: AS (N) 153

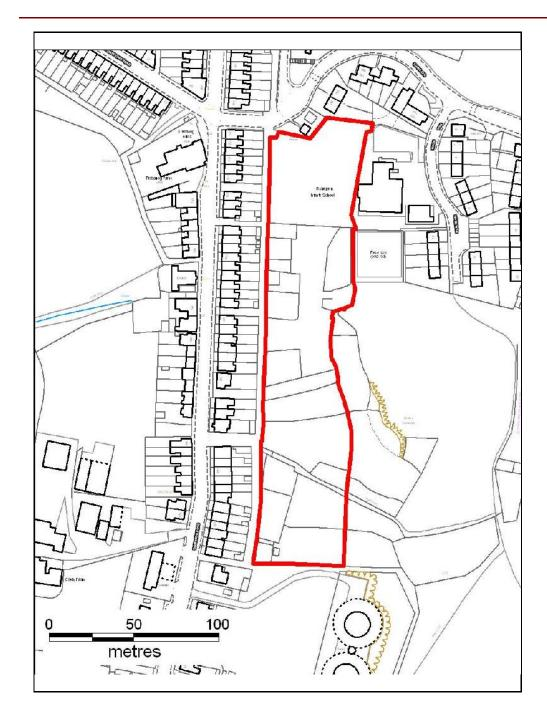
Site: Land adjacent to Rhiw Garn (Rhiw Garn Fawr)

Proposed Alternative Use: Residential

Settlement: Trebanog

N

Grid Reference: E 302198 N 189914



ALTERNATIVE SITE REGISTER NEW SITES

Alternative Site Number: AS (N) 154

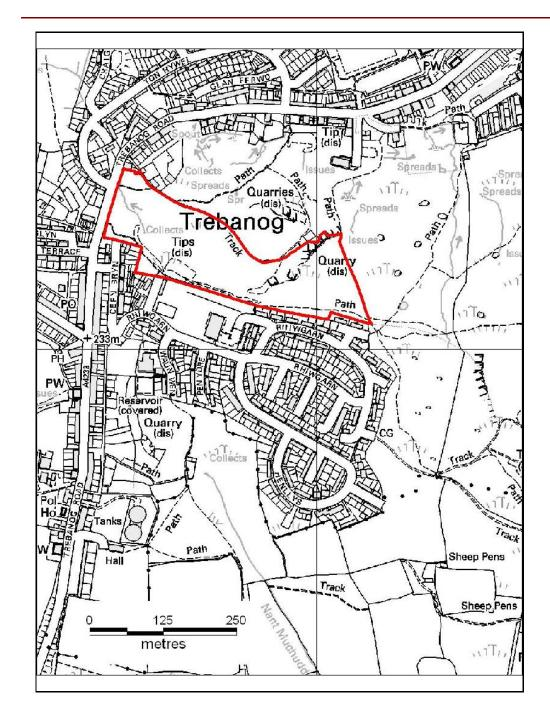
Site: Land rear of Trebanog Road (Rhiw Garn Fawr)

Proposed Alternative Use: Residential

Settlement: Trebanog

N

Grid Reference: E 301669 N 189886



ALTERNATIVE SITE REGISTER NEW SITES

Alternative Site Number: AS (N) 155

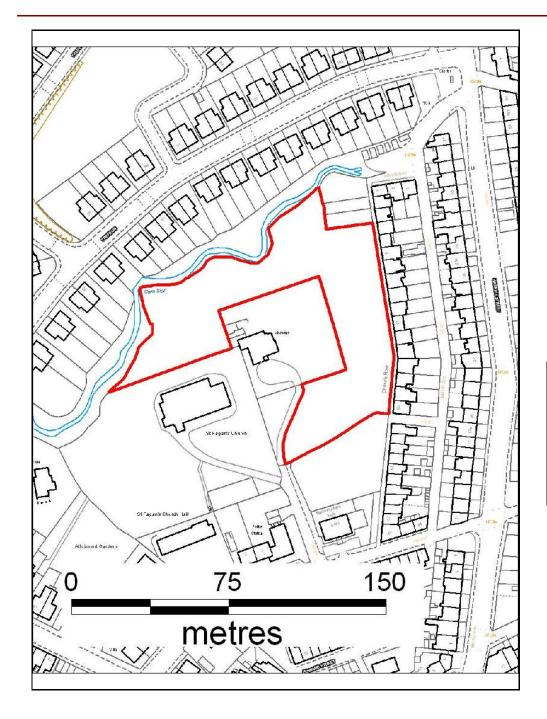
Site: Land north of Rhiw Garn Fawr

Proposed Alternative Use: Residential

Settlement: Trebanog

N

Grid Reference: E 301865 N 190175



ALTERNATIVE SITE REGISTER NEW SITES

Alternative Site Number: AS (N) 156

Site: Land adjacent to St. Fagan's

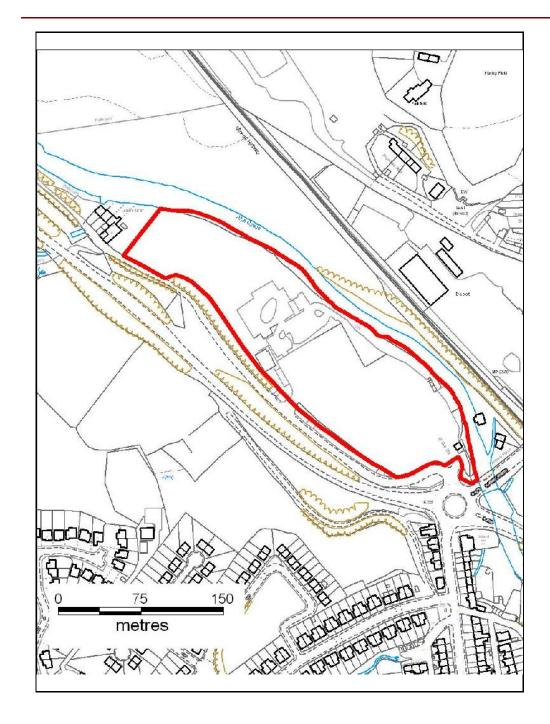
Vicarage

Proposed Alternative Use: Residential

Settlement: Trecynon

N A

Grid Reference: E 299270 N 203811



ALTERNATIVE SITE REGISTER NEW SITES

Alternative Site Number: AS (N) 157

Site: NSA 14.3 - Land at Former Mayhew

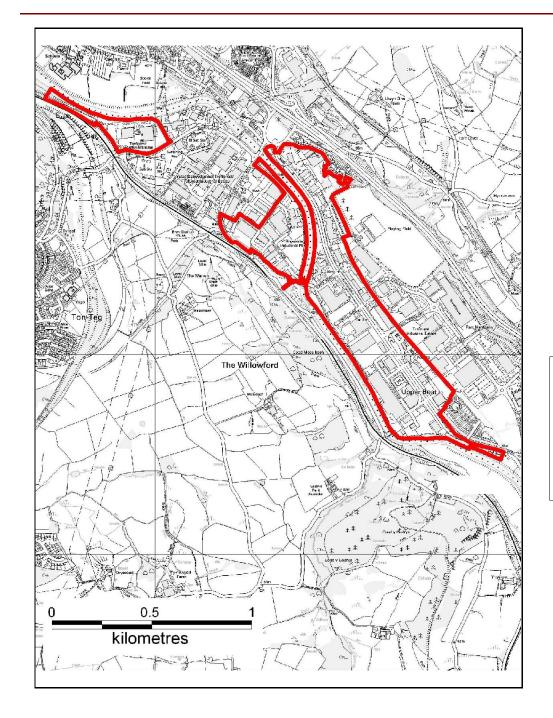
Chicken Factory

Proposed Alternative Use: Mixed Use Development

Settlement: Trecynon

M

Grid Reference: E 299263 N 204169



ALTERNATIVE SITE REGISTER NEW SITES

Alternative Site Number: AS (N) 158

Site: Land at Treforest Industrial Estate

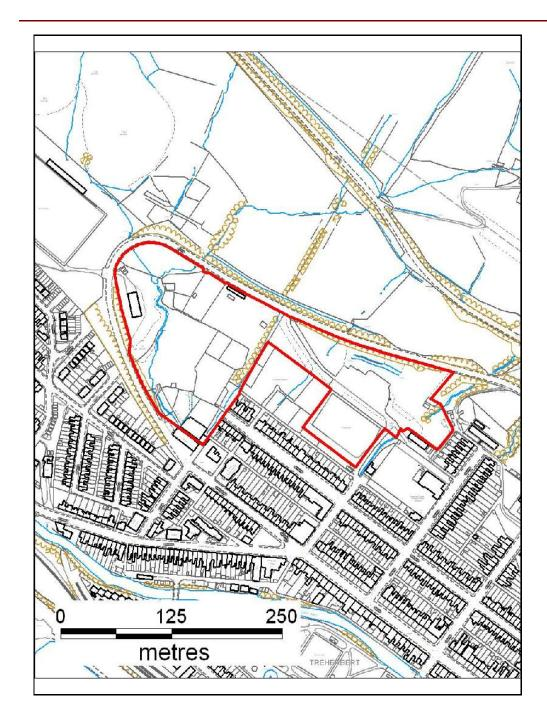
Proposed Alternative Use: Identification of Simplified Planning

Zone

Settlement: Treforest



Grid Reference: E 311033 N 186263



ALTERNATIVE SITE REGISTER NEW SITES

Alternative Site Number: AS (N) 159

Site: Land at Rhigos Road

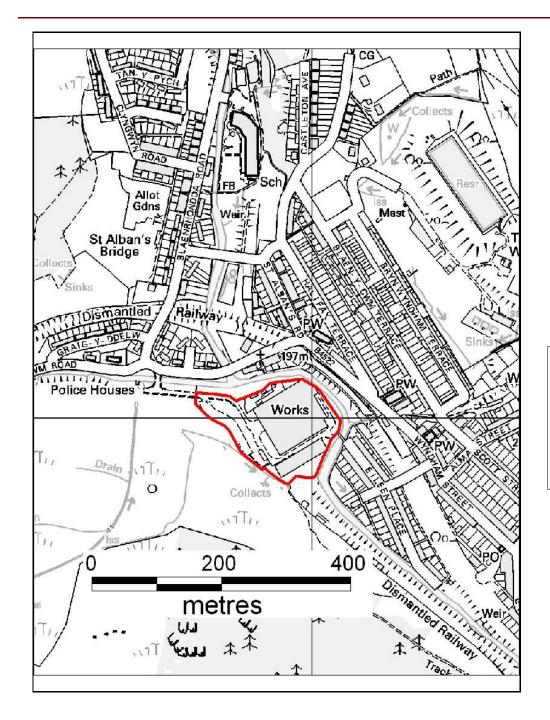
Proposed Alternative Use: Employment Use/Educational

Facility

Settlement: Treherbert



Grid Reference: E 293699 N 198698



ALTERNATIVE SITE REGISTER NEW SITES

Alternative Site Number: AS (N) 160

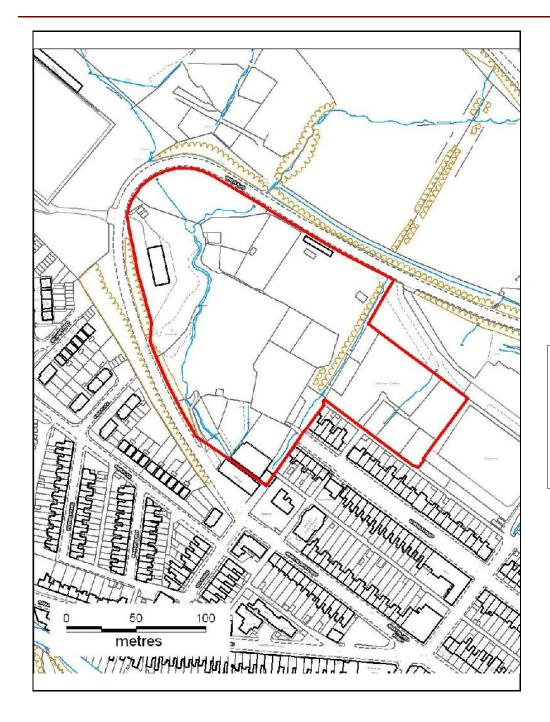
Site: Former Stelco Hardy Factory

Proposed Alternative Use: Residential

Settlement: Treherbert

N

Grid Reference: E 292931 N 198979



ALTERNATIVE SITE REGISTER NEW SITES

Alternative Site Number: AS (N) 161

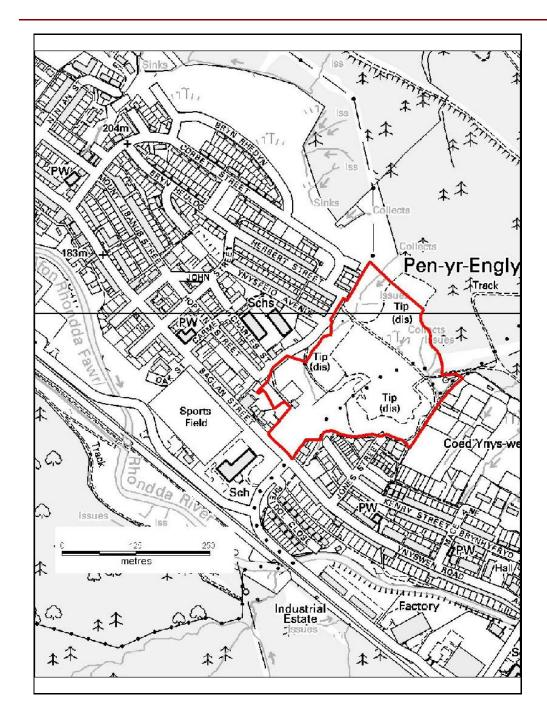
Site: Land at Rhigos Road

Proposed Alternative Use: Residential

Settlement: Treherbert

M

Grid Reference: E 293730 N 198716



ALTERNATIVE SITE REGISTER NEW SITES

Alternative Site Number: AS (N) 162

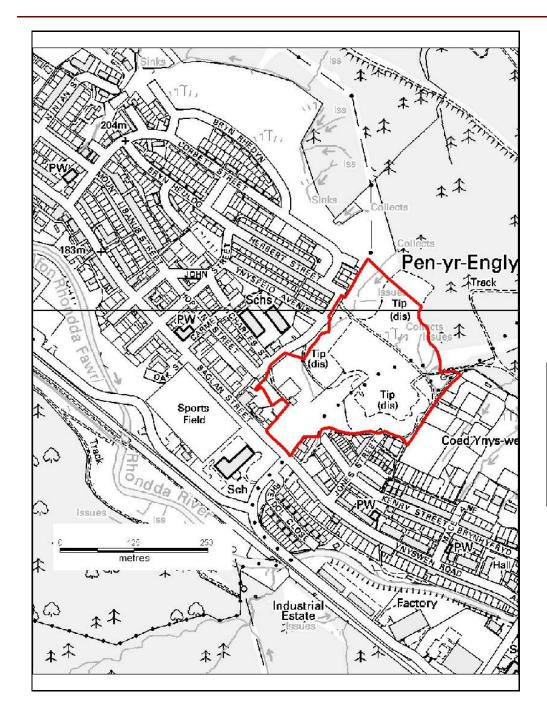
Site: Land at the end of Ynysfeio Avenue, Treherbert

Proposed Alternative Use: Leisure

Settlement: Treherbert



Grid Reference: E 294704 N 197921



ALTERNATIVE SITE REGISTER NEW SITES

Alternative Site Number: AS (N) 163

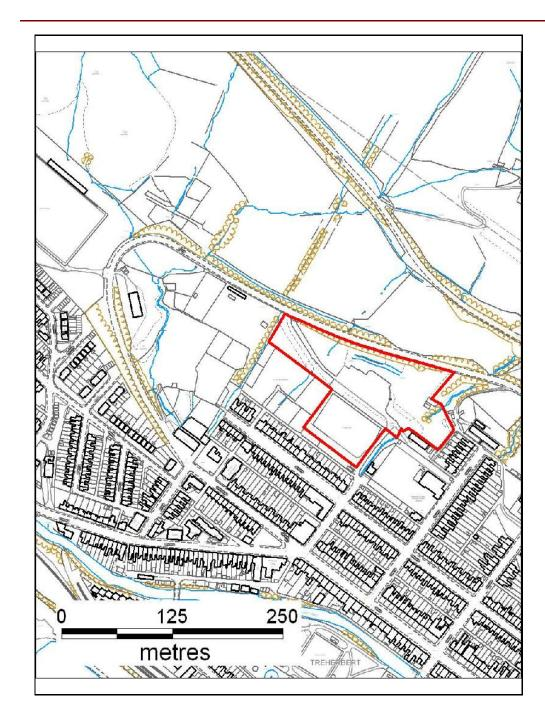
Site: Land at the end of Ynysfeio Avenue, Treherbert

Proposed Alternative Use: Leisure and Recreation

Settlement: Treherbert



Grid Reference: E 294704 N 197921



ALTERNATIVE SITE REGISTER NEW SITES

Alternative Site Number: AS (N) 164

Site: NSA 9.15 - Old Hospital Site and School Playground, Treherbert

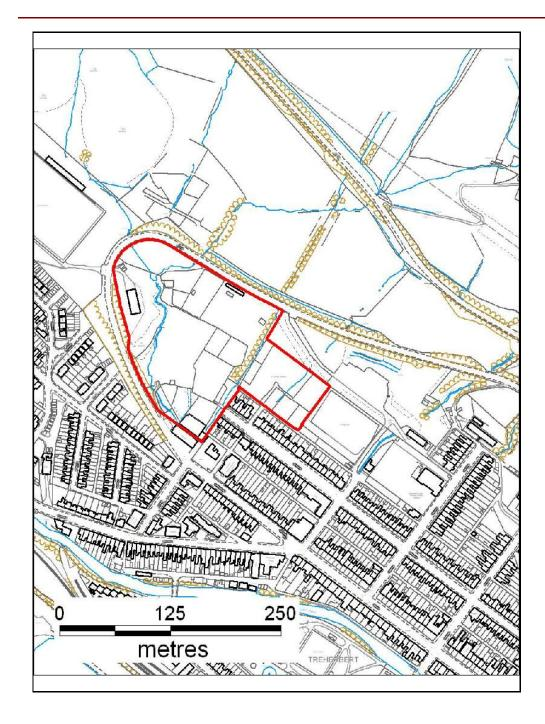
Proposed Alternative Use: Employment/Energy

Centre/Educational Facility

Settlement: Treherbert



Grid Reference: E 293886 N 198658



ALTERNATIVE SITE REGISTER NEW SITES

Alternative Site Number: AS (N) 165


Site: Haigside Allotments, Rhigos Road

Proposed Alternative Use: Allotments & related activities.

Settlement: Treherbert

N A

Grid Reference: E 293730 N 198711



ALTERNATIVE SITE REGISTER NEW SITES

Alternative Site Number: AS (N) 166

Site: NSA 9.15 - Old Hospital Site and School Playground, Treherbert

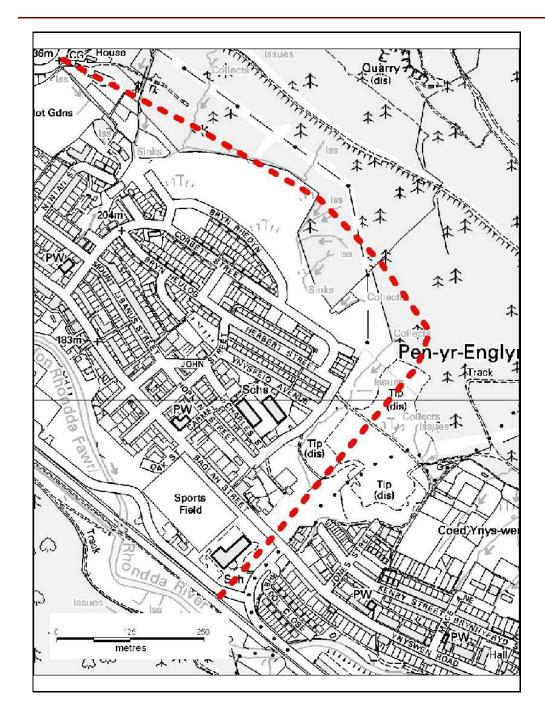
Proposed Alternative Use: Reallocate for Open Space and

Play facilities

Settlement: Treherbert



Grid Reference: E 293886 N 198658



ALTERNATIVE SITE REGISTER NEW SITES

Alternative Site Number: AS (N) 167

Site: Land at Pen yr Englyn

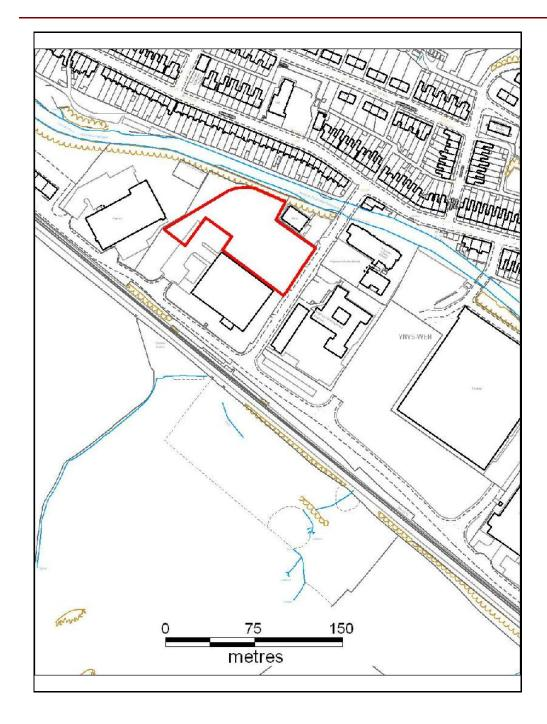
Proposed Alternative Use: New route for Gelli / Treorchy

Relief Road

Settlement: Treherbert



Grid Reference: E 294790 N 198175



ALTERNATIVE SITE REGISTER NEW SITES

Alternative Site Number: AS (N) 168

Site: Site opposite Ynyswen Infants

School

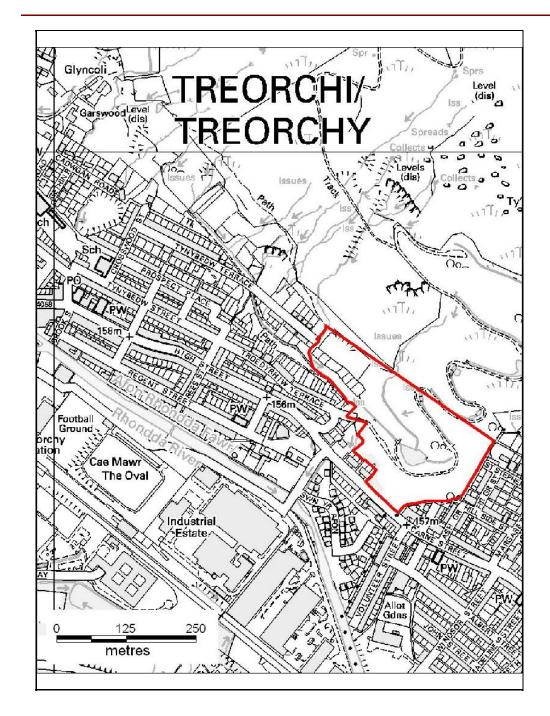
Proposed Alternative Use: Play area for Ynyswen Infants and

Ynyswen Welsh Primary School

Settlement: Treorchy

N A

Grid Reference: E 294887 N 197445



ALTERNATIVE SITE REGISTER NEW SITES

Alternative Site Number: AS (N) 169

Site: Land to the north-east of Carne

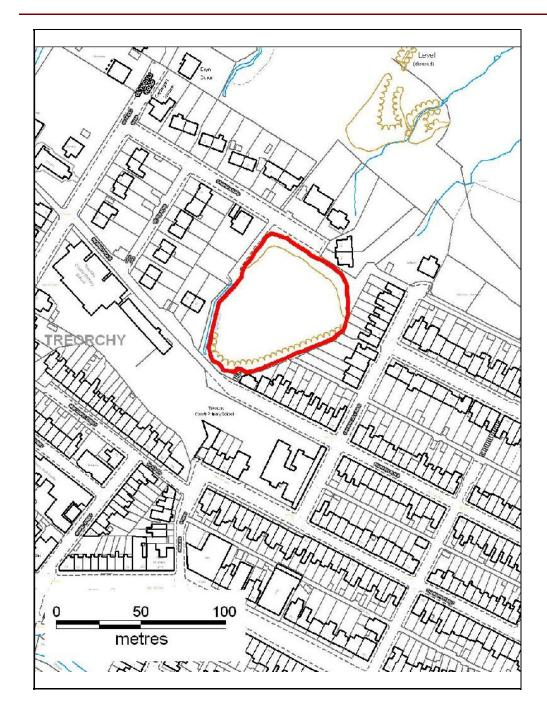
Street

Proposed Alternative Use: Residential

Settlement: Treorchy

A

Grid Reference: E 296622 N 196520



ALTERNATIVE SITE REGISTER NEW SITES

Alternative Site Number: AS (N) 170

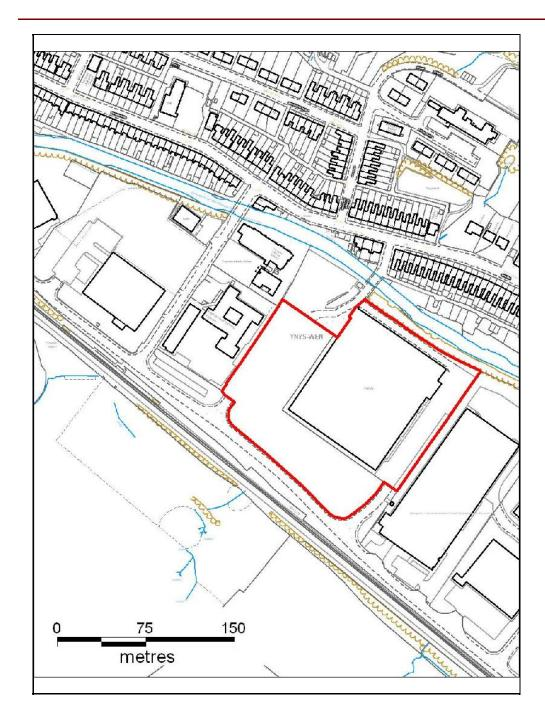
Site: Land at Prospect Green

Proposed Alternative Use: Village Green

Settlement: Treorchy



Grid Reference: E 296082 N 196893



ALTERNATIVE SITE REGISTER NEW SITES

Alternative Site Number: AS (N) 171

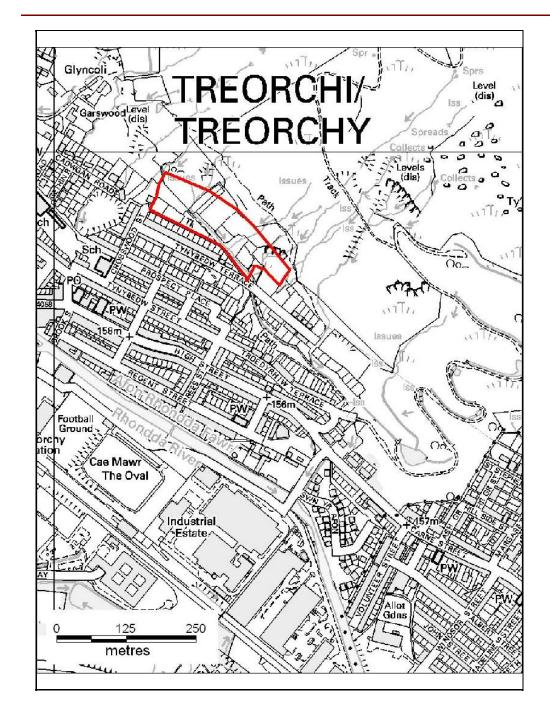
Site: Former Burberry Factory

Proposed Alternative Use: Employment

Settlement: Treorchy

N

Grid Reference: E 295074 N 197303



ALTERNATIVE SITE REGISTER NEW SITES

Alternative Site Number: AS (N) 172

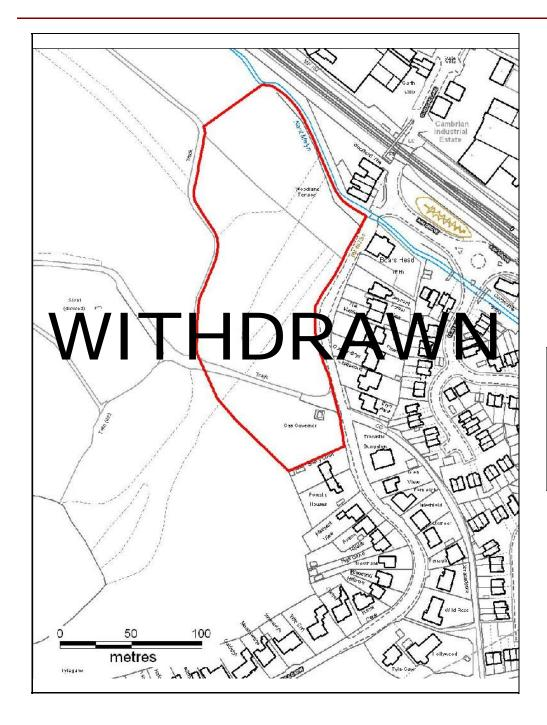
Site: land at Tynybedw Terrace

Proposed Alternative Use: Residential

Settlement: Treorchy

N N

Grid Reference: E 296296 N 196863



ALTERNATIVE SITE REGISTER NEW SITES

Alternative Site Number: AS (N) 173

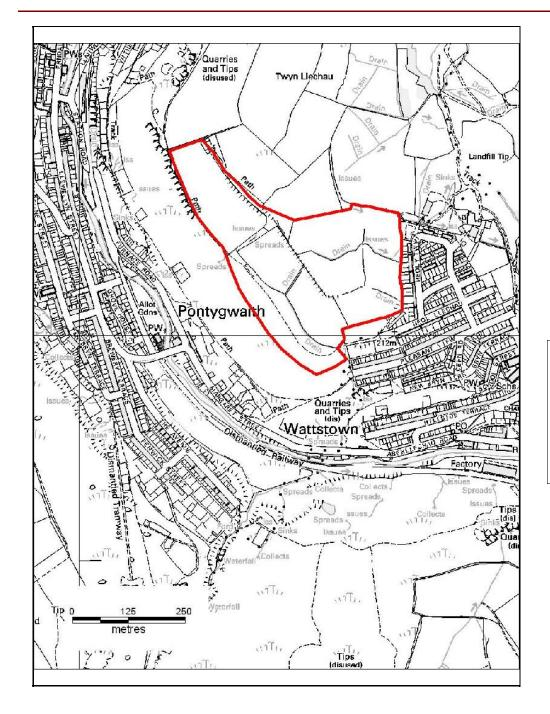
Site: Land at Tyle Garw

Proposed Alternative Use: Residential

Settlement: Tyle Garw

N

Grid Reference: E 302858 N 181830



ALTERNATIVE SITE REGISTER NEW SITES

Alternative Site Number: AS (N) 174

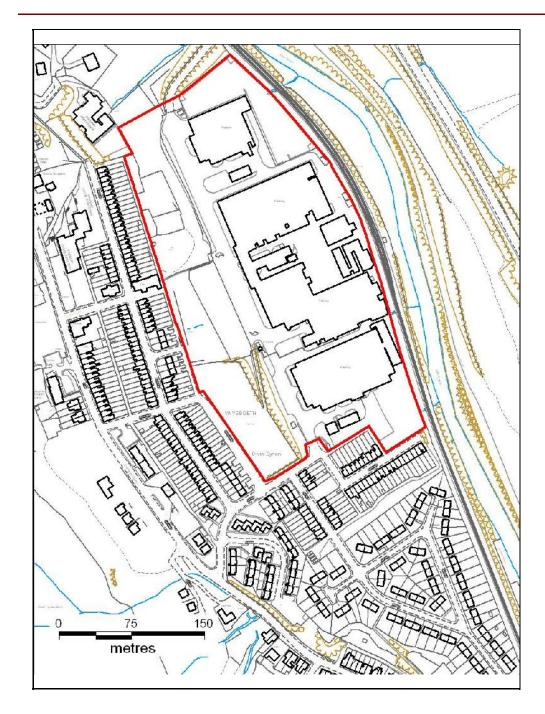
Site: Site off Heol Llechau

Proposed Alternative Use: Residential

Settlement: Wattstown

M

Grid Reference: E 301458 N 194175



ALTERNATIVE SITE REGISTER NEW SITES

Alternative Site Number: AS (N) 175

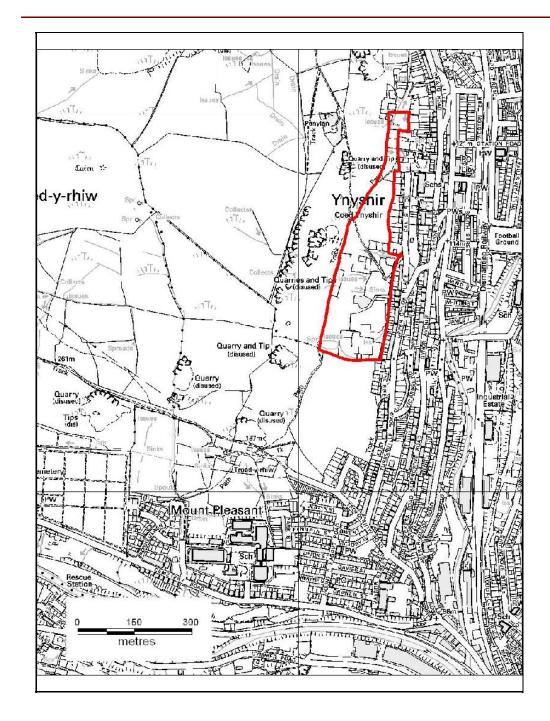
Site: Ynysboeth Estate

Proposed Alternative Use: Residential

Settlement: Ynysboeth

N A

Grid Reference: E 307254 N 196459



ALTERNATIVE SITE REGISTER NEW SITES

Alternative Site Number: AS (N) 176

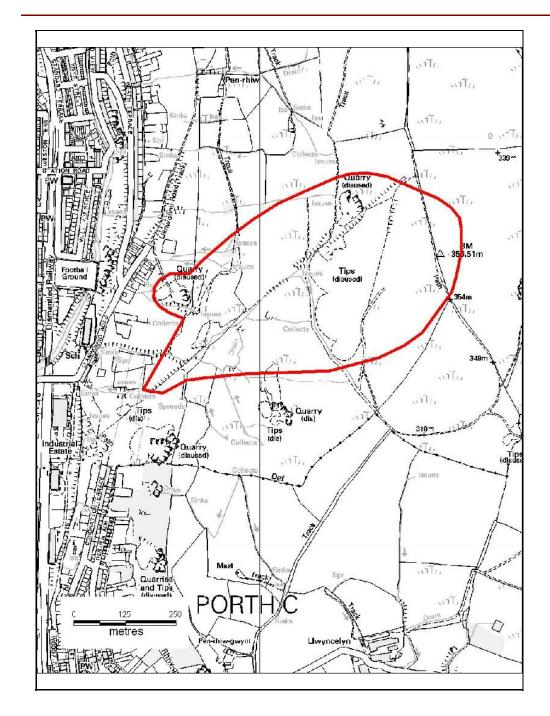
Site: Land to the west of Ynyshir

Proposed Alternative Use: Residential

Settlement: Ynyshir

A

Grid Reference: E 302254 N 192953



ALTERNATIVE SITE REGISTER NEW SITES

Alternative Site Number: AS (N) 177

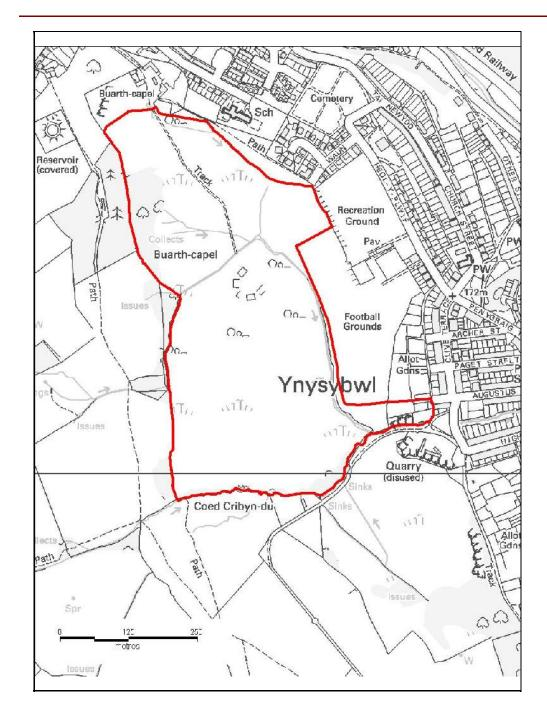
Site: Lady Lewis Site (Rhondda LP allocation - ENV 11.20)

Proposed Alternative Use: Land Reclamation Scheme

Settlement: Ynyshir



Grid Reference: E 303103 N 192641



ALTERNATIVE SITE REGISTER NEW SITES

Alternative Site Number: AS (N) 178

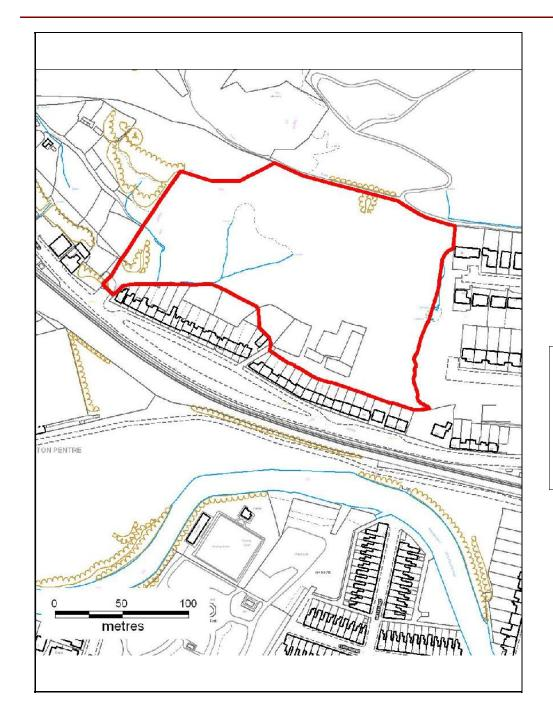
Site: Land at Buarth y Capel

Proposed Alternative Use: Residential

Settlement: Ynysybwl

A

Grid Reference: E 305501 N 194309



ALTERNATIVE SITE REGISTER NEW SITES

Alternative Site Number: AS (N) 179

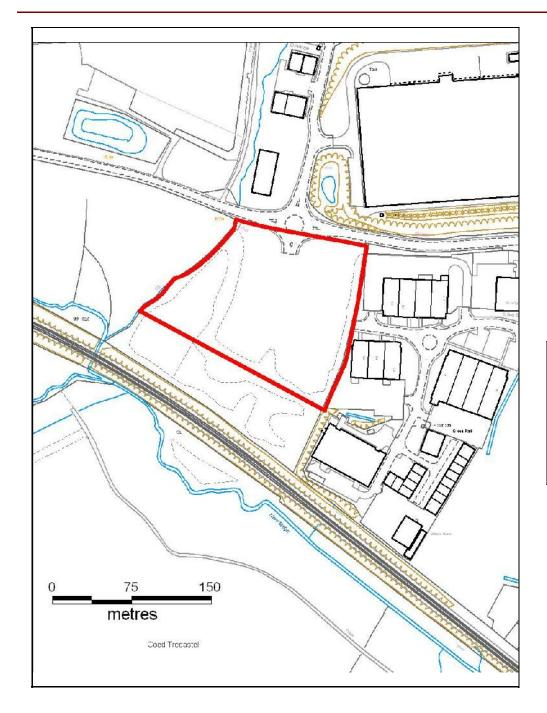
Site: Land off Ystrad Road

Proposed Alternative Use: Residential

Settlement: Pentre



Grid Reference: **E 297531 N 195297**



ALTERNATIVE SITE REGISTER NEW SITES

Alternative Site Number: AS (N) 180

Site: Garth Isaf

Proposed Alternative Use: Employment

Settlement: Talbot Green

N

Grid Reference: E 302404 N 182436