

ALTERNATIVE SITE REGISTER NEW SITES

Alternative Site Number: AS (N) 1

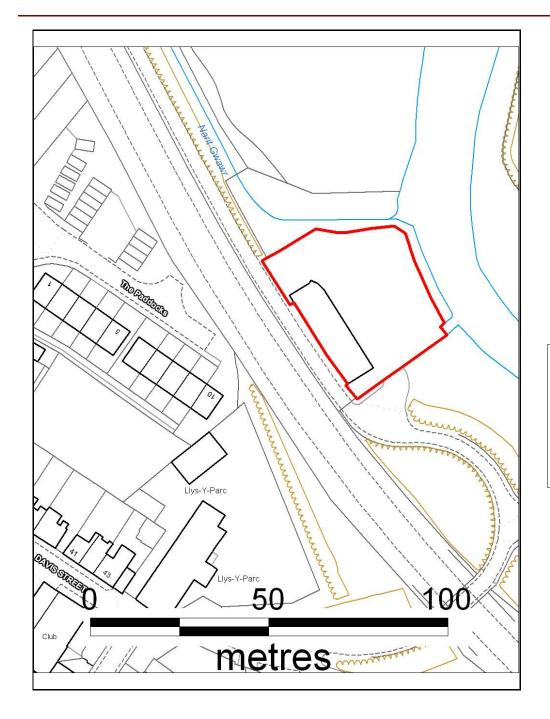
Site: Riverside Retail Park

Proposed Alternative Use: Retail (comparison)

Settlement: Aberaman

N

Grid Reference: E 301868 N 201365



ALTERNATIVE SITE REGISTER NEW SITES

Alternative Site Number: AS (N) 2

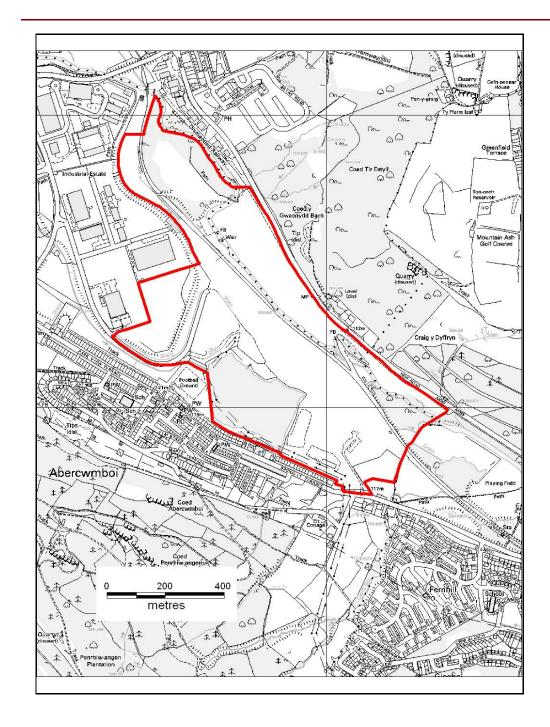
Site: Former Beer Bottling Stores

Proposed Alternative Use: Residential

Settlement: Aberaman

\big| \big|

Grid Reference: E 301398 N 201565



ALTERNATIVE SITE REGISTER NEW SITES

Alternative Site Number: AS (N) 3

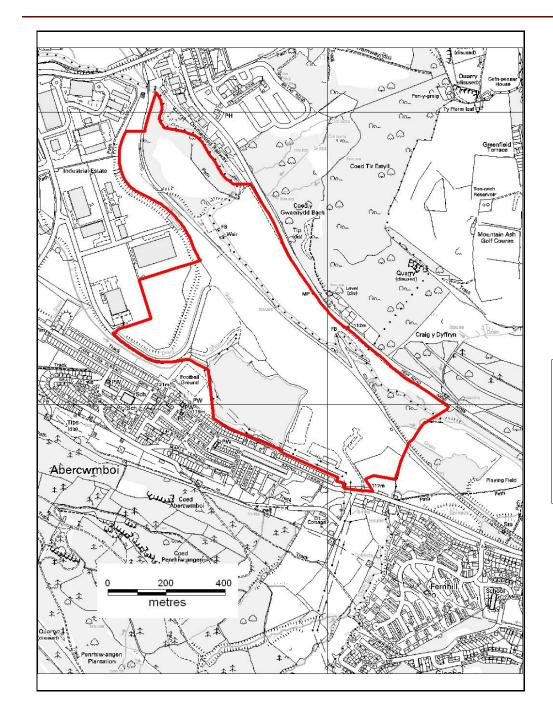
Site: Former Phurnacite Plant

Proposed Alternative Use: Residential

Settlement: Abercymboi

N

Grid Reference: E 302839 N 200384



ALTERNATIVE SITE REGISTER NEW SITES

Alternative Site Number: AS (N) 4

Site: Former Phurnacite Plant

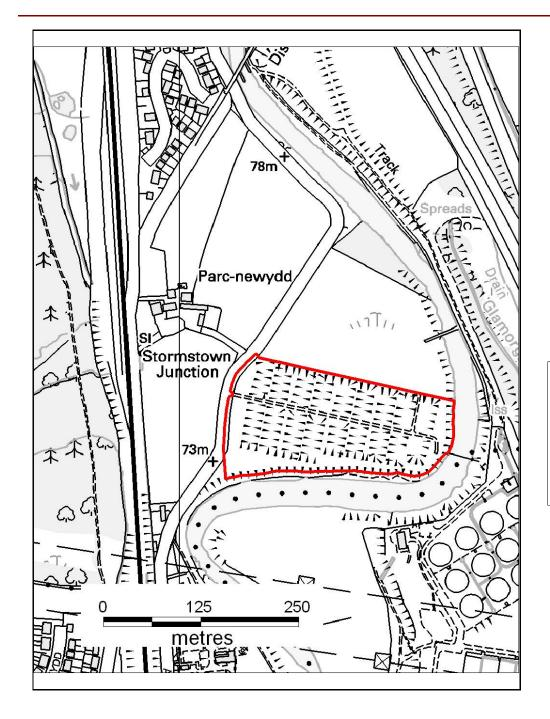
Proposed Alternative Use: Amend use to include 500

residential units.

Settlement: Abercymboi



Grid Reference: E 302839 N 200384



ALTERNATIVE SITE REGISTER NEW SITES

Alternative Site Number: AS (N) 5

Site: Site B opposite Parc Newydd Farm,

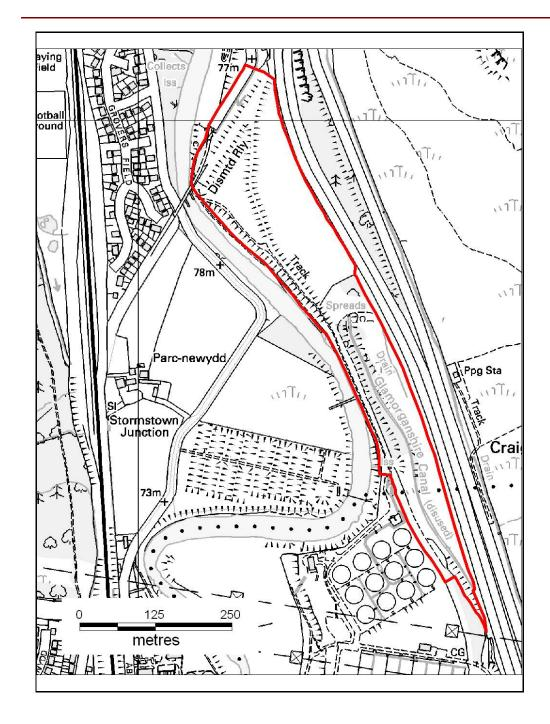
Grovers

Proposed Alternative Use: Residential

Settlement: Abercynon

N

Grid Reference: E 308204 N 193429



ALTERNATIVE SITE REGISTER NEW SITES

Alternative Site Number: AS (N) 6

Site: Land adjacent to Sewage treatment

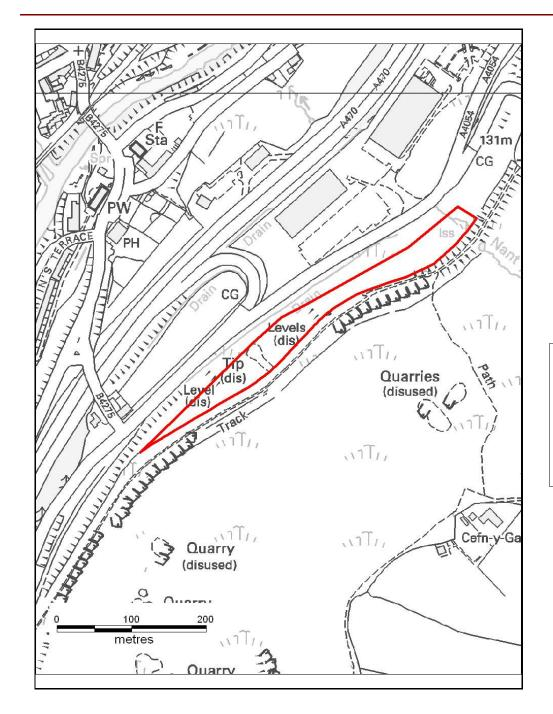
Works

Proposed Alternative Use: Leisure/Tourism/Eco Tourism

Settlement: Abercynon

N

Grid Reference: E 308089 N 193059



ALTERNATIVE SITE REGISTER NEW SITES

Alternative Site Number: AS (N) 7

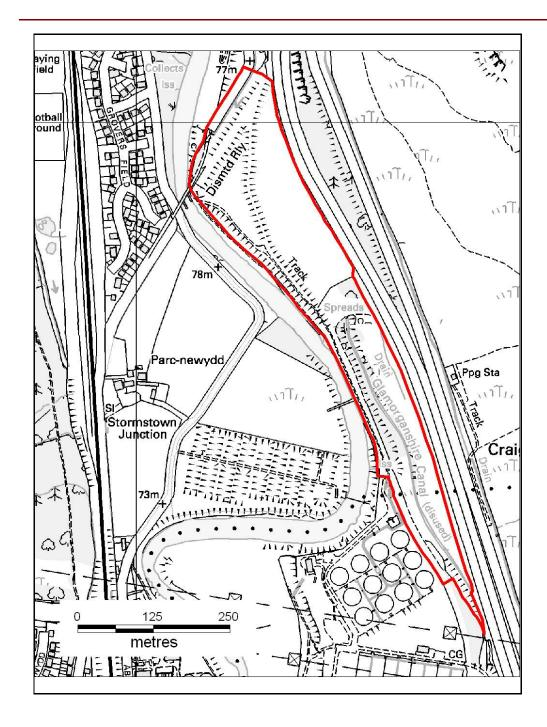
Site: Land opposite Ty Trevithick

Proposed Alternative Use: Employment

Settlement: Abercynon



Grid Reference: E 308710 N 194683



ALTERNATIVE SITE REGISTER NEW SITES

Alternative Site Number: AS (N) 8

Site: Land adjacent to Sewage treatment

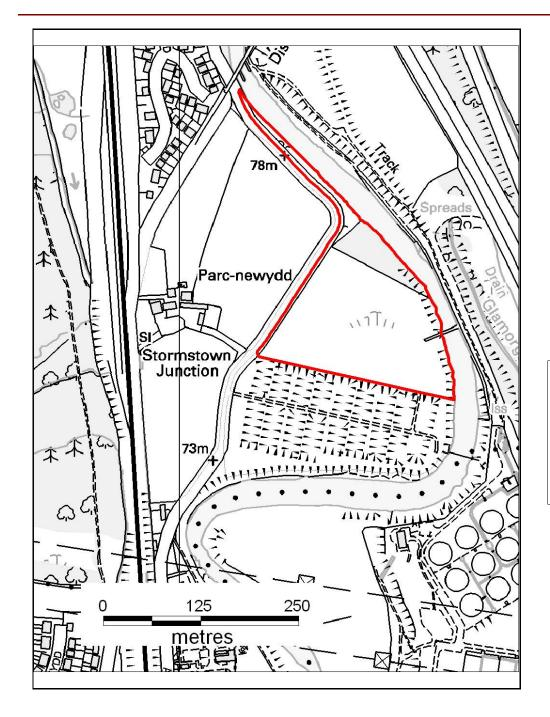
Works

Proposed Alternative Use: Tourism Development

Settlement: Abercynon

N

Grid Reference: E 308329 N 193624



ALTERNATIVE SITE REGISTER NEW SITES

Alternative Site Number: AS (N) 9

Site: Site A opposite Parc Newydd

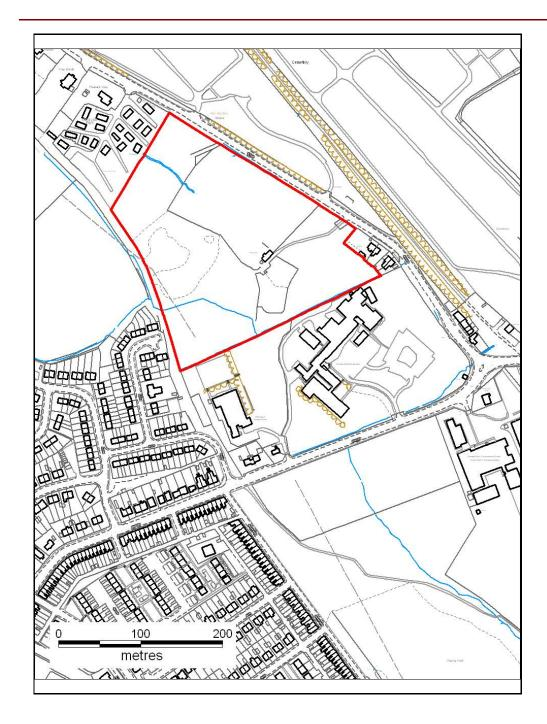
Farm, Grovers

Proposed Alternative Use: Residential

Settlement: Abercynon

N

Grid Reference: E 308214 N 193648



ALTERNATIVE SITE REGISTER NEW SITES

Alternative Site Number: AS (N) 10

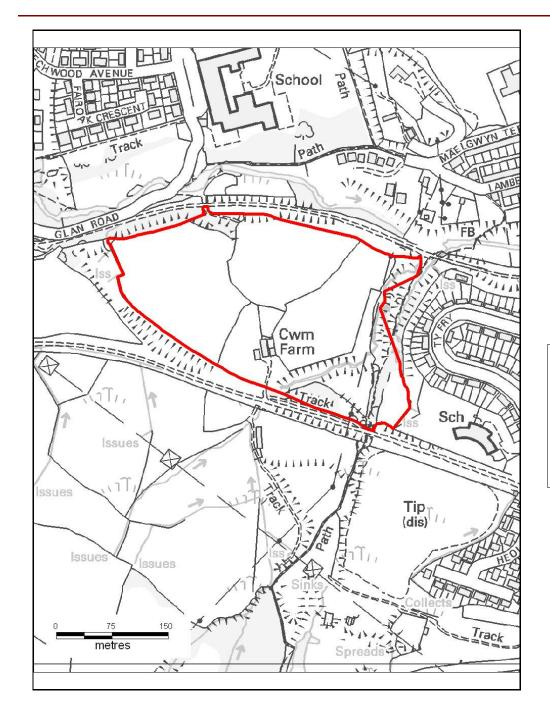
Site: Land at Coleg Morgannwg

Proposed Alternative Use: Educational Use

Settlement: Aberdare

N

Grid Reference: E 298545 N 203903



ALTERNATIVE SITE REGISTER NEW SITES

Alternative Site Number: AS (N) 11

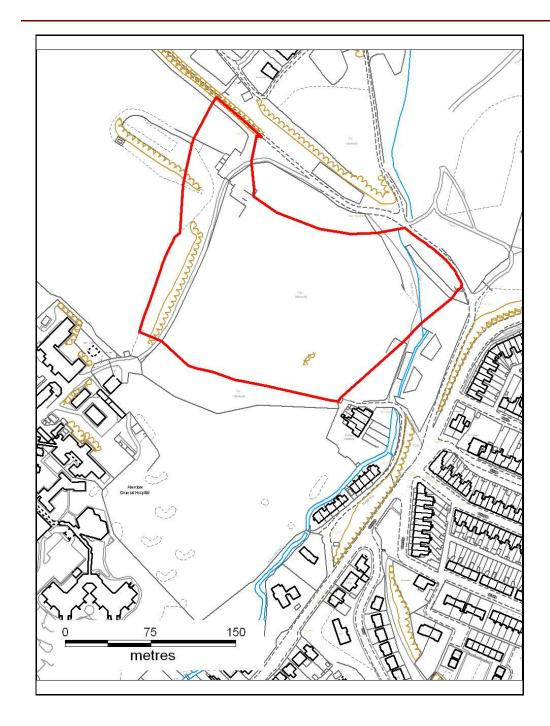
Site: Cwm Farm

Proposed Alternative Use: Residential

Settlement: Aberdare

N

Grid Reference: E 299401 N 202466



ALTERNATIVE SITE REGISTER NEW SITES

Alternative Site Number: AS (N) 12

Site: Land at Abernant Road

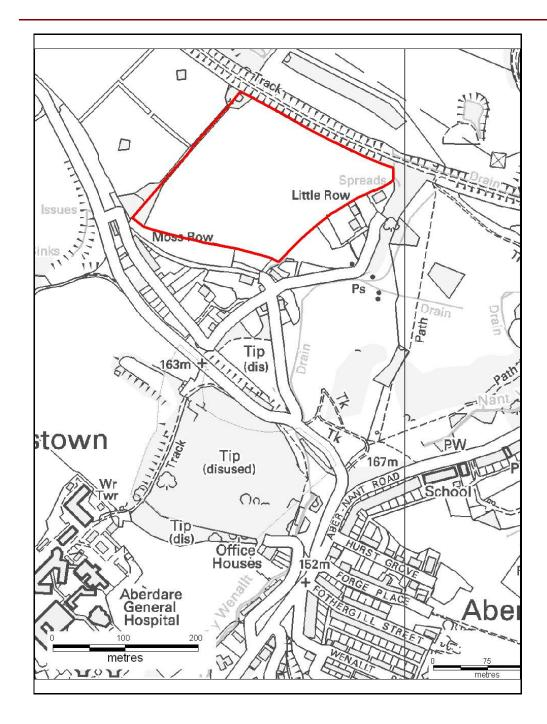
Proposed Alternative Use: Include in Robertstown Strategic

Site

Settlement: Abernant



Grid Reference: E 300763 N 203384



ALTERNATIVE SITE REGISTER NEW SITES

Alternative Site Number: AS (N) 13

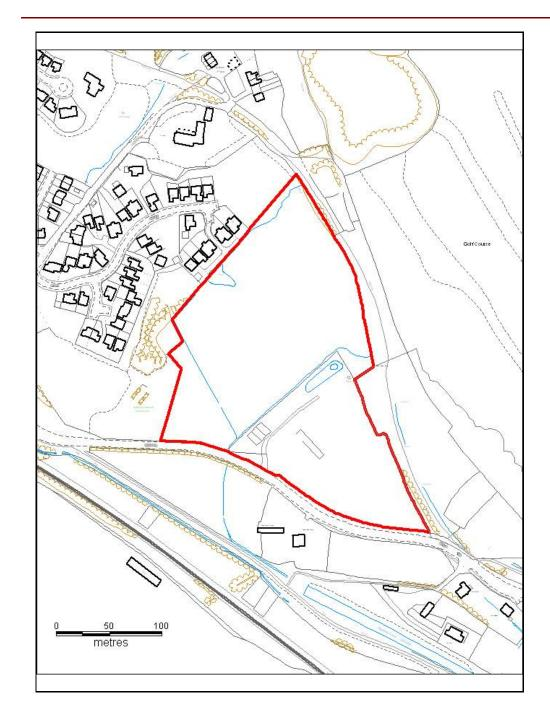
Site: Land at Abernant

Proposed Alternative Use: Residential

Settlement: Abernant



Grid Reference: E 300803 N 203751



ALTERNATIVE SITE REGISTER NEW SITES

Alternative Site Number: AS (N) 14


Site: Land at Cwmbach Road

Proposed Alternative Use: Residential

Settlement: Abernant

N

Grid Reference: E 301198 N 202750



ALTERNATIVE SITE REGISTER NEW SITES

Alternative Site Number: AS (N) 15

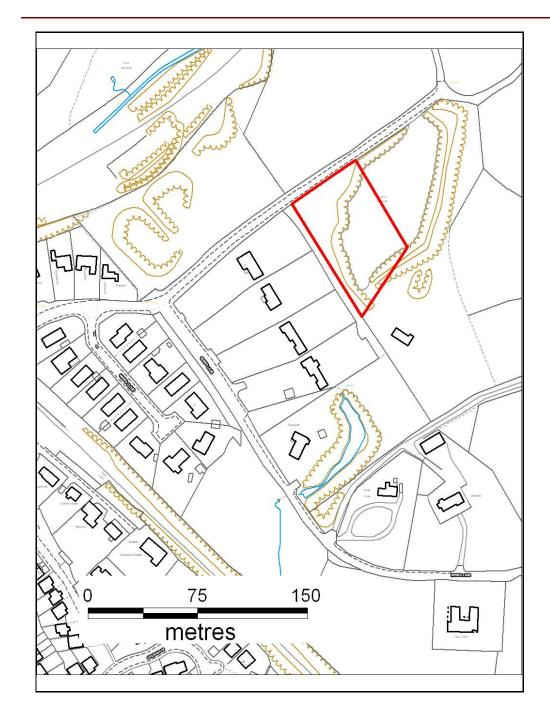
Site: Land West of Abernant Road

Proposed Alternative Use: Residential

Settlement: Abernant

N

Grid Reference: E 300763 N 203384



ALTERNATIVE SITE REGISTER NEW SITES

Alternative Site Number: AS (N) 16

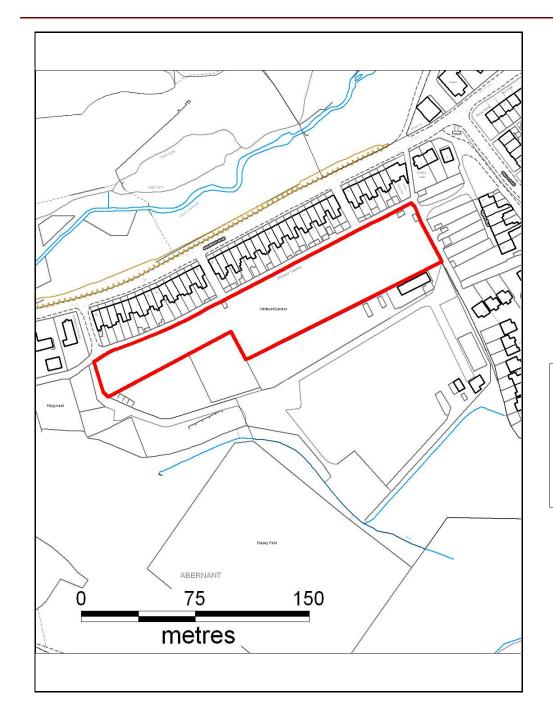
Site: Land rear of Werfa Lane

Proposed Alternative Use: Residential

Settlement: Abernant

N

Grid Reference: E 301665 N 203659



ALTERNATIVE SITE REGISTER NEW SITES

Alternative Site Number: AS (N) 17

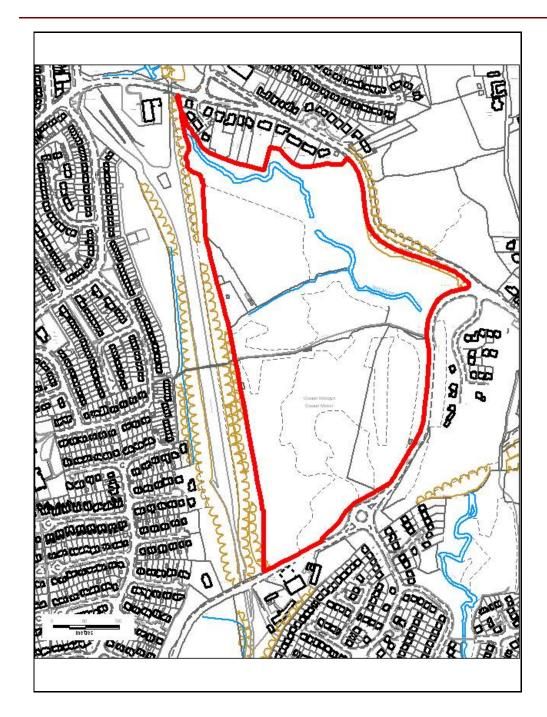
Site: Allotment Gardens at Windsor Terrace

Proposed Alternative Use: Residential

Settlement: Abernant

N

Grid Reference: E 301212 N 203368



ALTERNATIVE SITE REGISTER NEW SITES

Alternative Site Number: AS (N) 18

Site: Land at Gwaun Miskin

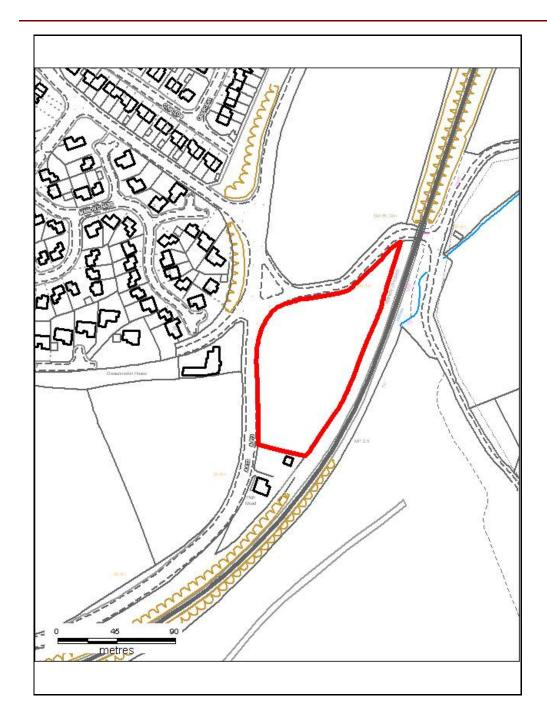
Proposed Alternative Use: Mixed Use Development -

Residential, Employment, Retail.

Settlement: Beddau



Grid Reference: E 306861 N 184883



ALTERNATIVE SITE REGISTER NEW SITES

Alternative Site Number: AS (N) 19

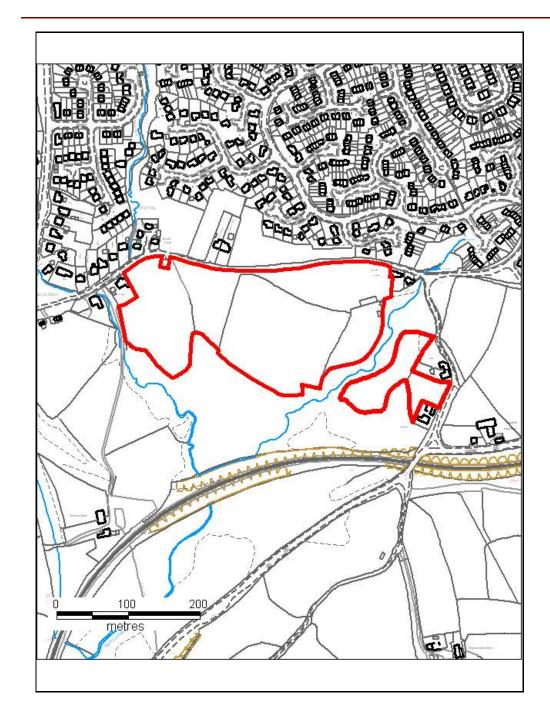
Site: Land adjacent to High Mead

Proposed Alternative Use: Residential

Settlement: Beddau



Grid Reference: E 306615 N 184077



ALTERNATIVE SITE REGISTER NEW SITES

Alternative Site Number: AS (N) 20

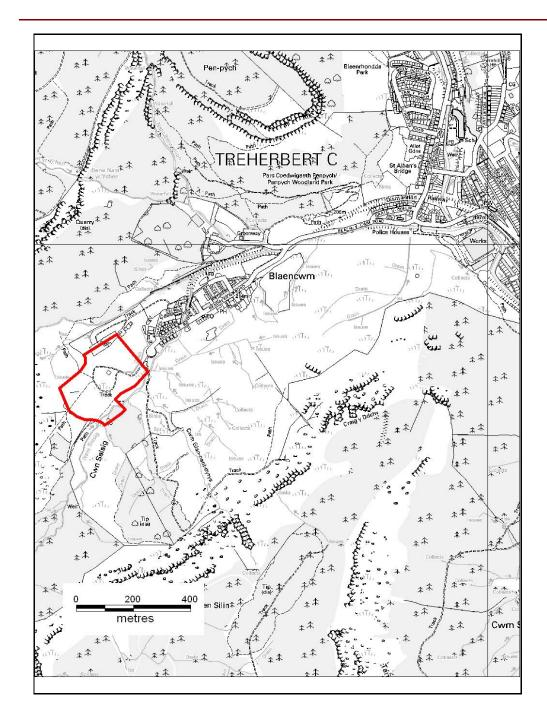
Site: Land south of Brynteg Lane

Proposed Alternative Use: Residential

Settlement: Beddau

Å

Grid Reference: E 306166 N 183935



ALTERNATIVE SITE REGISTER NEW SITES

Alternative Site Number: AS (N) 21

Site: Land off Michael's Road (Rhondda

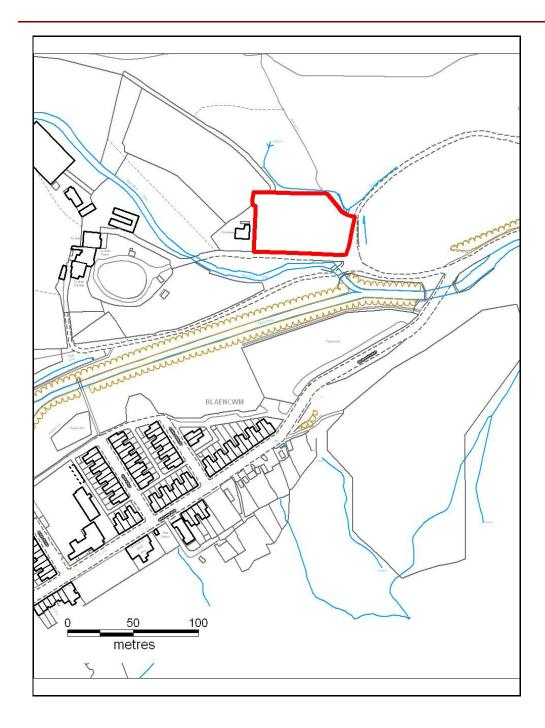
LP allocation - ENV 11.2)

Proposed Alternative Use: Leisure and Tourism

Settlement: Blaencwm

N

Grid Reference: E 291655 N 198528



ALTERNATIVE SITE REGISTER NEW SITES

Alternative Site Number: AS (N) 22

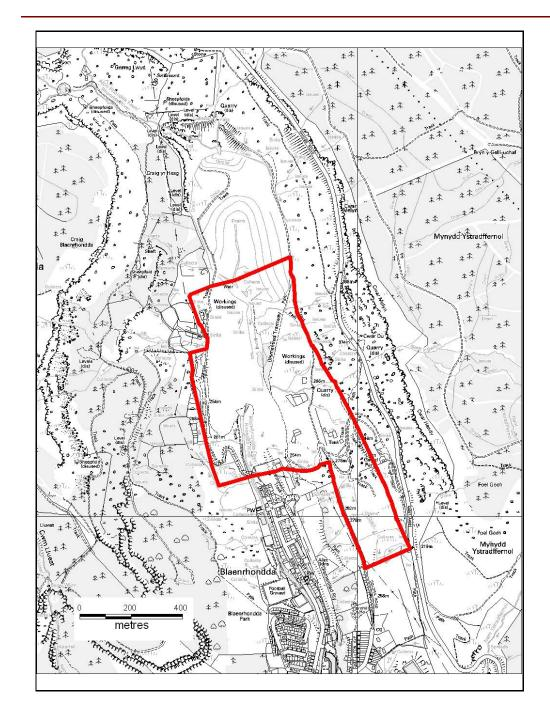
Site: Land adjacent to 'Greenway'

Proposed Alternative Use: Residential

Settlement: Blaencwm

N

Grid Reference: E 292184 N 199031



ALTERNATIVE SITE REGISTER NEW SITES

Alternative Site Number: AS (N) 23

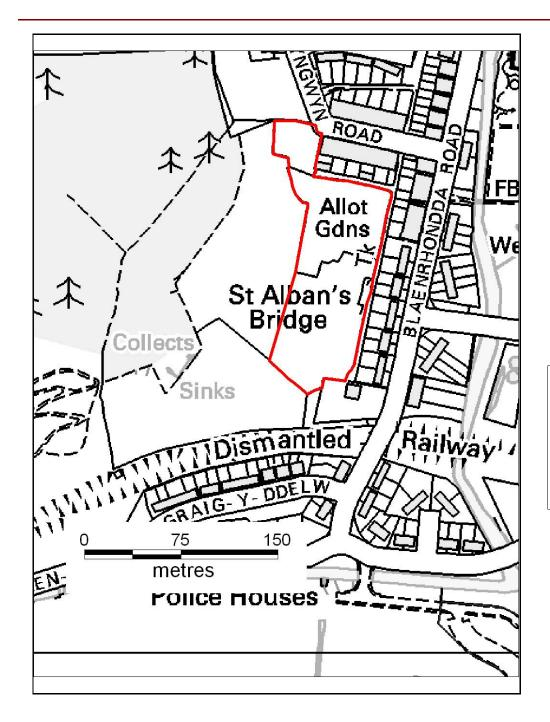
Site: Former Fernhill Colliery Site (Policy NSA 5)

Proposed Alternative Use: Land Reclamation Scheme

Settlement: Blaencwm



Grid Reference: E 292774 N 200406



ALTERNATIVE SITE REGISTER NEW SITES

Alternative Site Number: AS (N) 24

Site: Land to the rear of Blaenrhondda

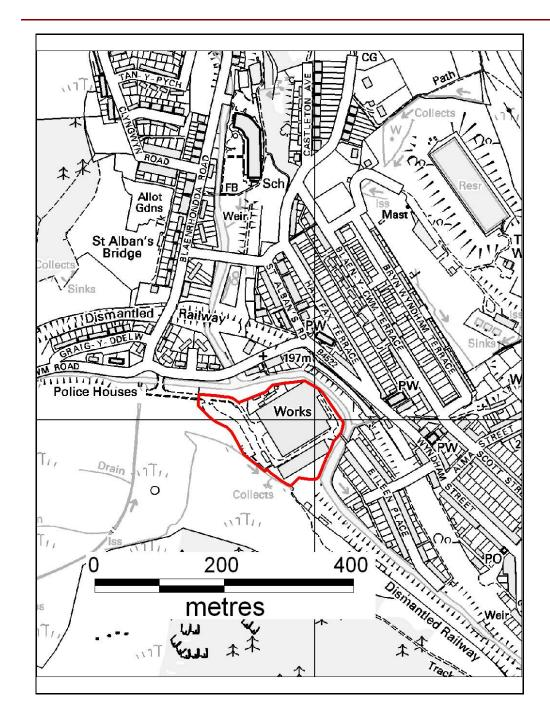
Road

Proposed Alternative Use: Residential

Settlement: Blaenrhondda

N

Grid Reference: E 292735 N 199306



ALTERNATIVE SITE REGISTER NEW SITES

Alternative Site Number: AS (N) 25

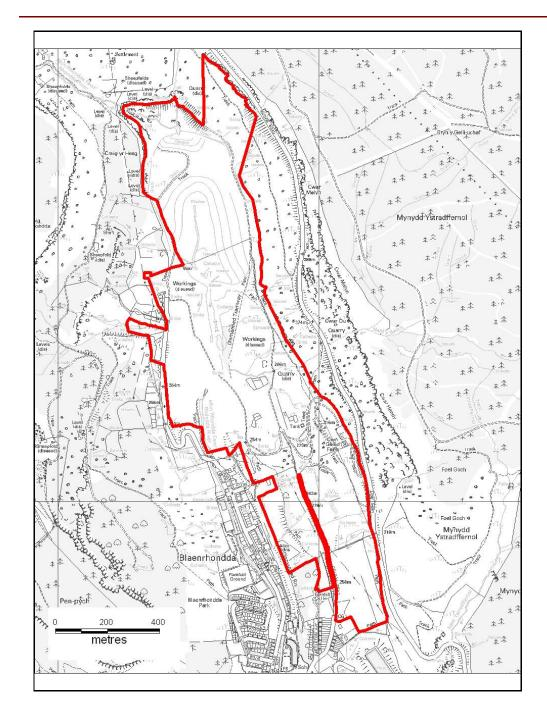
Site: Former Stelco Hardy Site

Proposed Alternative Use: Community Use

Settlement: Blaenrhondda

N

Grid Reference: E 292931 N 198979



ALTERNATIVE SITE REGISTER NEW SITES

Alternative Site Number: AS (N) 26

Site: Former Fernhill Colliery Site (policy

NSA 5)

Proposed Alternative Use: Strategic site expanded to

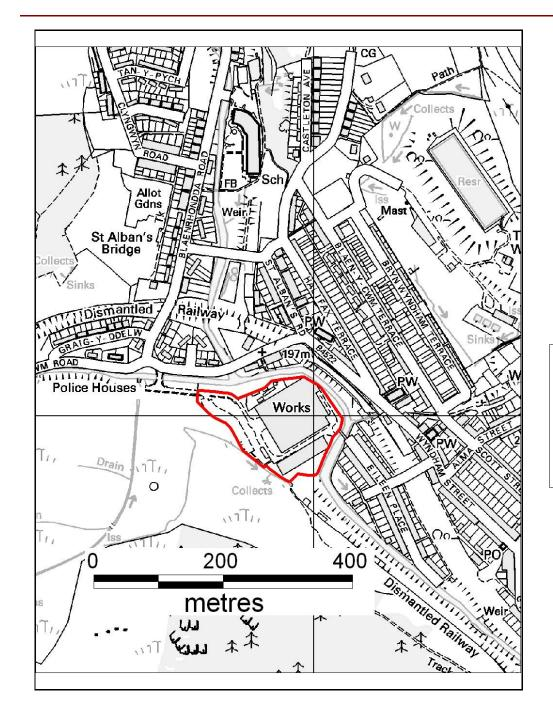
accommodate additional

development

Settlement: Blaenrhondda

N

Grid Reference: E 292753 N 200609



ALTERNATIVE SITE REGISTER NEW SITES

Alternative Site Number: AS (N) 27

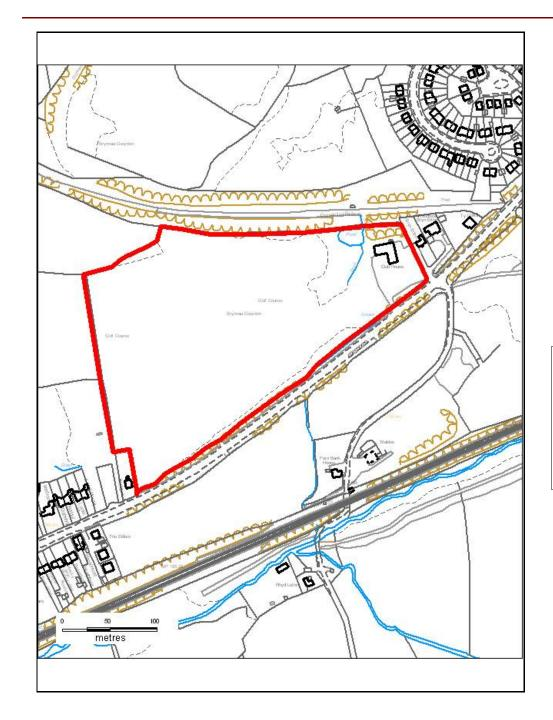
Site: Former Stelco Hardy Site

Proposed Alternative Use: Employment

Settlement: Blaenrhondda

N

Grid Reference: E 292931 N 198979



ALTERNATIVE SITE REGISTER NEW SITES

Alternative Site Number: AS (N) 28

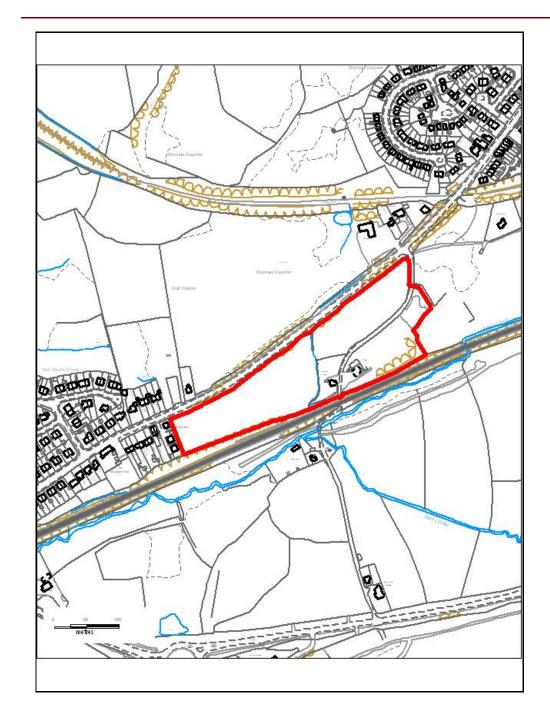
Site: Golf Course Site, Brynna Road

Proposed Alternative Use: Residential

Settlement: Brynna



Grid Reference: E 298108 N 182815



ALTERNATIVE SITE REGISTER NEW SITES

Alternative Site Number: AS (N) 29

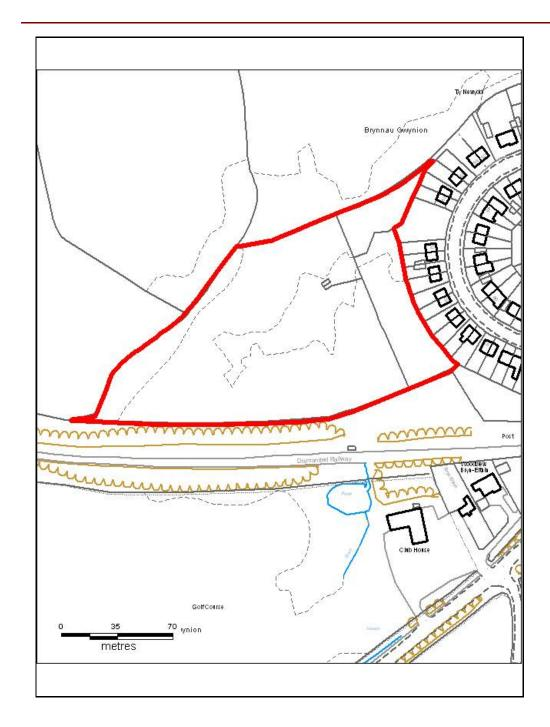
Site: Land South of Brynna Road

Proposed Alternative Use: Residential

Settlement: Brynna

Å

Grid Reference: E 298145 N 182734



ALTERNATIVE SITE REGISTER NEW SITES

Alternative Site Number: AS (N) 30

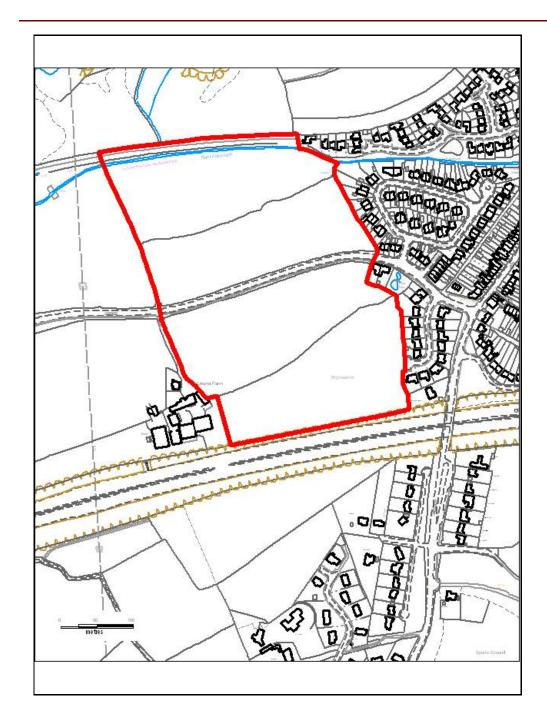
Site: Brynna West

Proposed Alternative Use: Residential

Settlement: Brynna



Grid Reference: E 298177 N 183074



ALTERNATIVE SITE REGISTER NEW SITES

Alternative Site Number: AS (N) 31

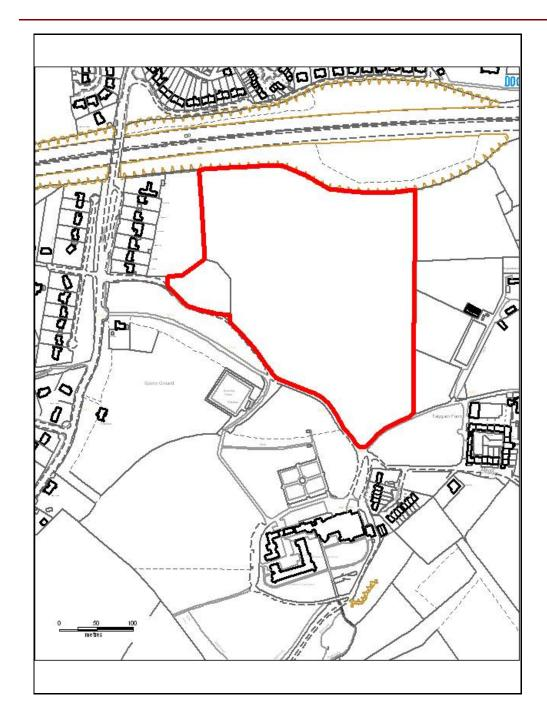
Site: Llwynau Farm

Proposed Alternative Use: Residential

Settlement: Brynsadler

N

Grid Reference: E 302626 N 180743



ALTERNATIVE SITE REGISTER NEW SITES

Alternative Site Number: AS (N) 32

Site: North of Talygarn House

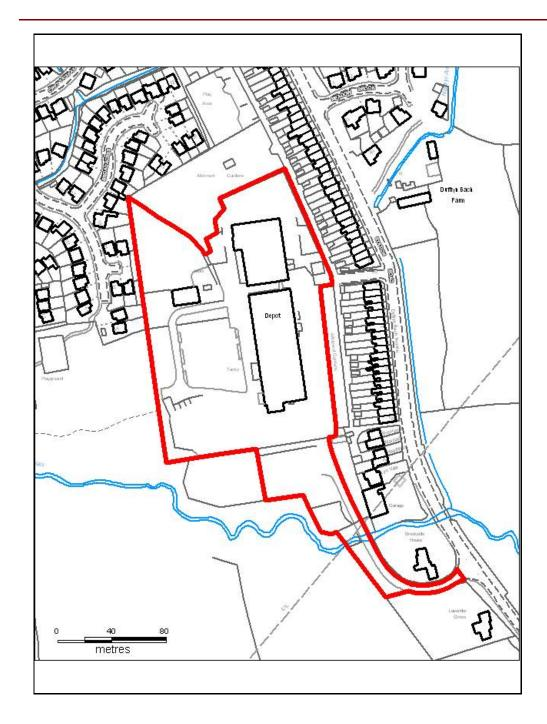
Proposed Alternative Use: Mixed Use Development/Small

Scale Residential

Settlement: Brynsadler



Grid Reference: E 303129 N 180347



ALTERNATIVE SITE REGISTER NEW SITES

Alternative Site Number: AS (N) 33

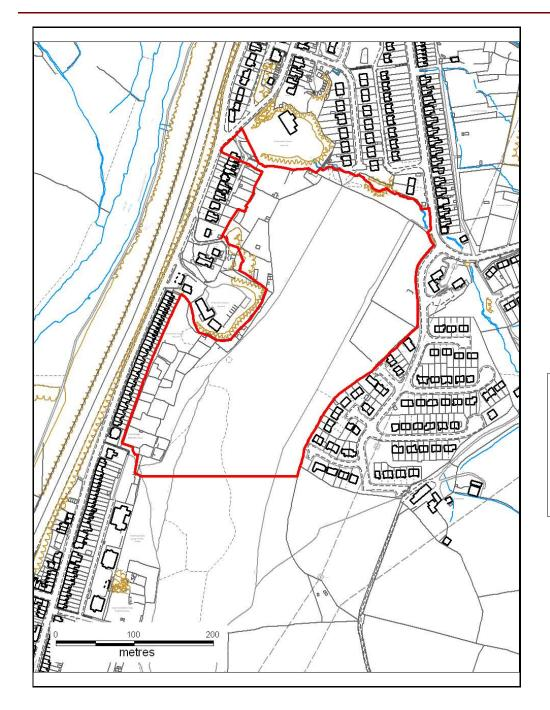
Site: WPD Depot

Proposed Alternative Use: Residential

Settlement: Church Village

N

Grid Reference: E 308754 N 185443



ALTERNATIVE SITE REGISTER NEW SITES

Alternative Site Number: AS (N) 34

Site: Land r/o Cilfynydd Road/ Bodwenarth

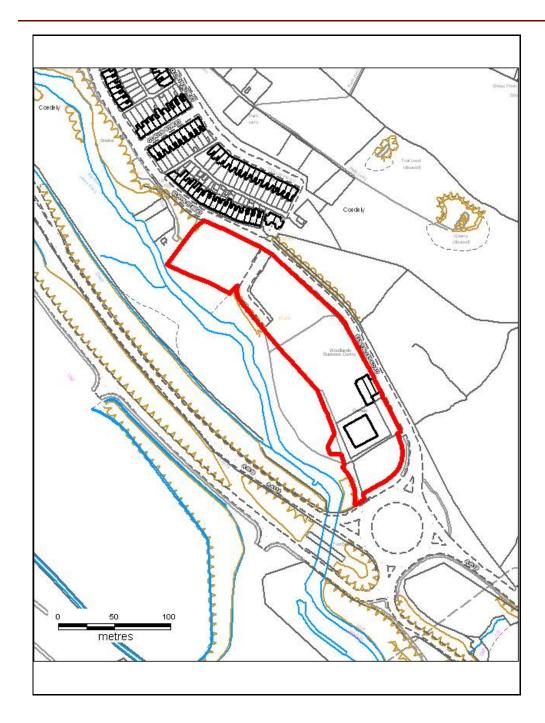
Proposed Alternative Use: Mixed Residential, Employment

and Social

Settlement: Cilfynydd



Grid Reference: E 308609 N 191598



ALTERNATIVE SITE REGISTER NEW SITES

Alternative Site Number: AS (N) 35

Site: Vans Direct HQ, yard and land to

NW, Ely Valley Road and Elwyn

Street

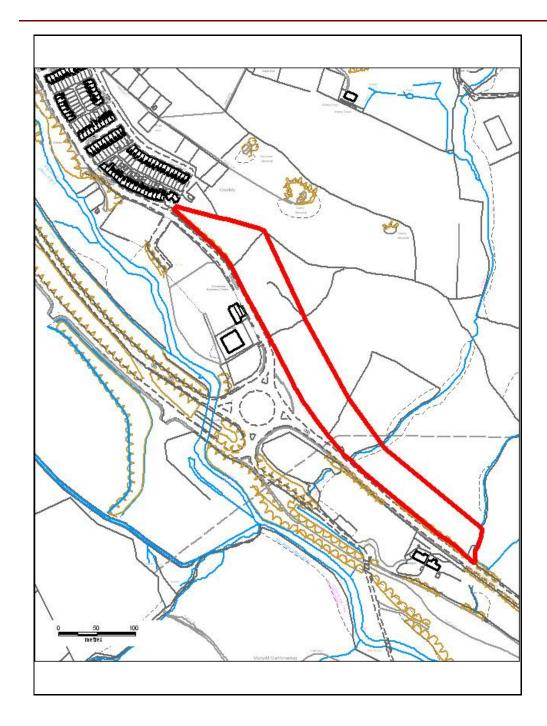
Proposed Alternative Use: Mixed Use - Commercial, Retail and

Residential Development

Settlement: Coedely

N

Grid Reference: E 302061 N 185570



ALTERNATIVE SITE REGISTER NEW SITES

Alternative Site Number: AS (N) 36

Site: Land North of Pantglas Farm,

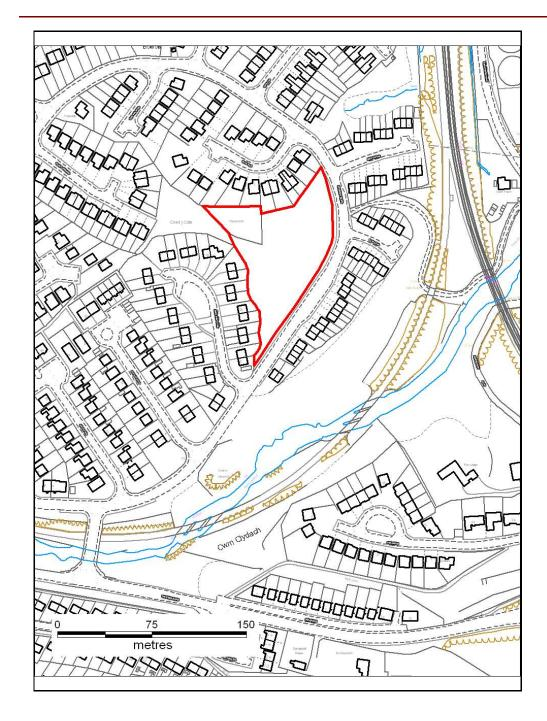
Coedely

Proposed Alternative Use: Employment

Settlement: Coedely

N

Grid Reference: E 302214 N 185453



ALTERNATIVE SITE REGISTER NEW SITES

Alternative Site Number: AS (N) 37

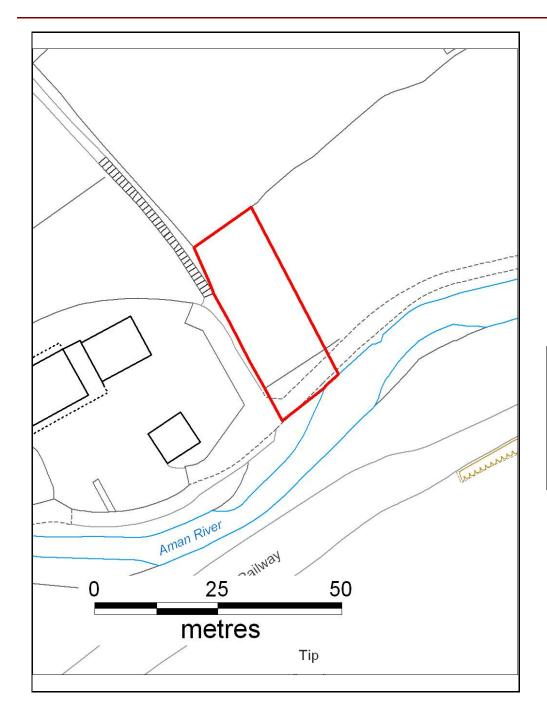
Site: Coed y Cwm

Proposed Alternative Use: Public Open Space

Settlement: Coedycwm

N A

Grid Reference: E 307822 N 192832



ALTERNATIVE SITE REGISTER NEW SITES

Alternative Site Number: AS (N) 38

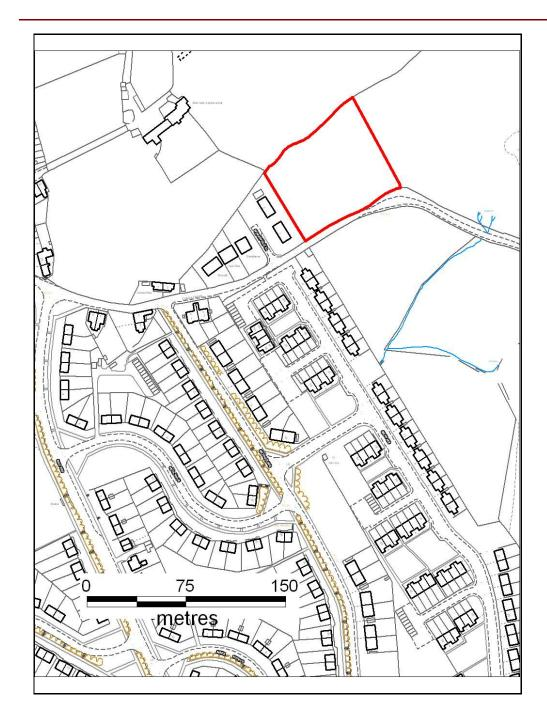
Site: Plot 10-12 Incline Row

Proposed Alternative Use: Residential

Settlement: Cwmaman



Grid Reference: E 300962 N 200082



ALTERNATIVE SITE REGISTER NEW SITES

Alternative Site Number: AS (N) 39

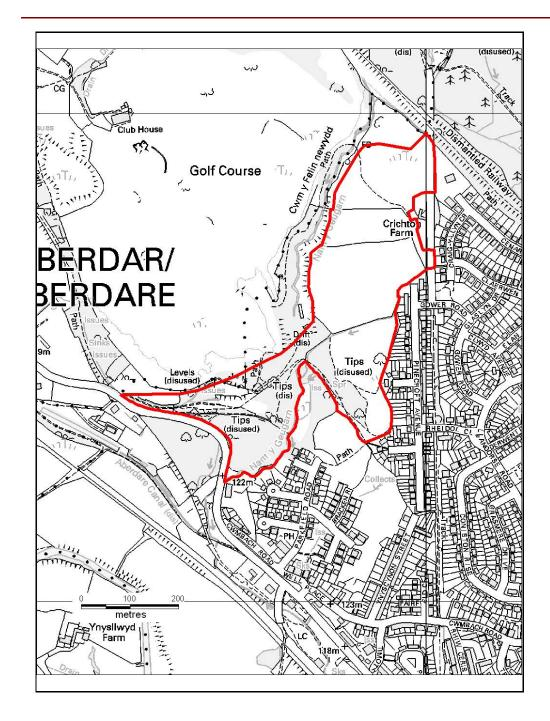
Site: Land at Cefnpennar Road

Proposed Alternative Use: Residential

Settlement: Cwmbach

N

Grid Reference: E 302783 N 201906



ALTERNATIVE SITE REGISTER NEW SITES

Alternative Site Number: AS (N) 40

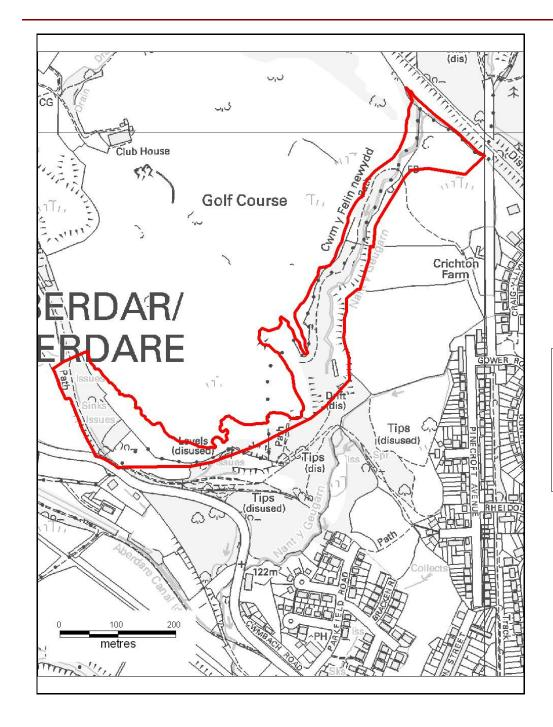
Site: Land at Crichton Farm

Proposed Alternative Use: Residential

Settlement: Cwmbach

N A

Grid Reference: E 301852 N 202602



ALTERNATIVE SITE REGISTER NEW SITES

Alternative Site Number: AS (N) 41

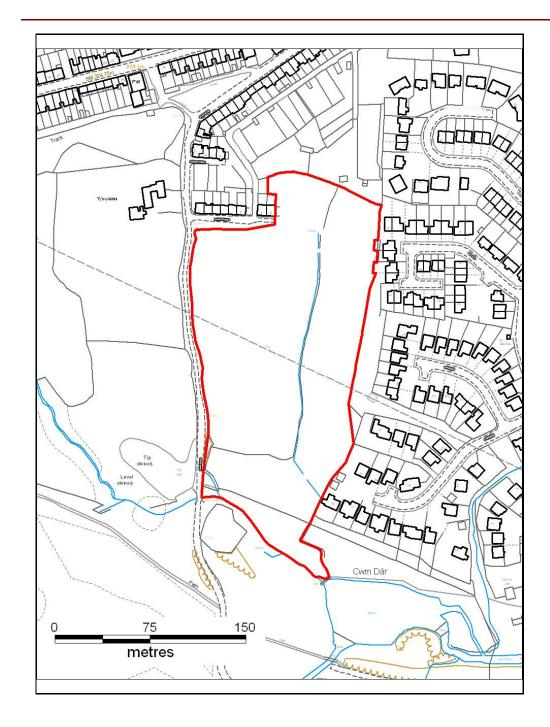
Site: Land at Crichton Farm

Proposed Alternative Use: Conservation Area

Settlement: Cwmbach

N

Grid Reference: E 301751 N 202750



ALTERNATIVE SITE REGISTER NEW SITES

Alternative Site Number: AS (N) 42

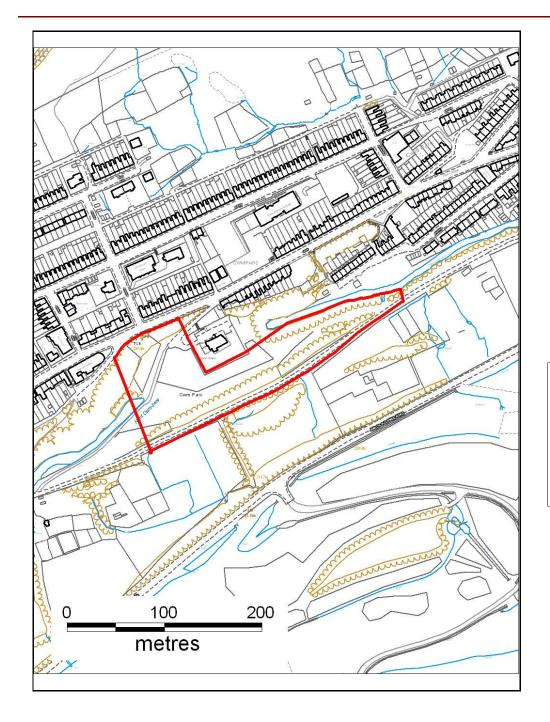
Site: Land at Dare Road

Proposed Alternative Use: Residential

Settlement: Cwmdare

N

Grid Reference: E 298090 N 203015



ALTERNATIVE SITE REGISTER NEW SITES

Alternative Site Number: AS (N) 43

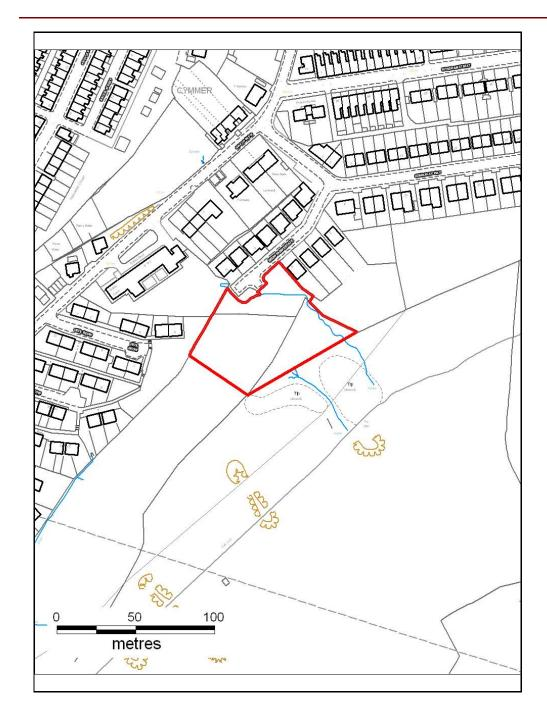
Site: Land adjacent to Alison House Community Centre

Proposed Alternative Use: Adventure Playground

Settlement: Cwmparc

N

Grid Reference: E 295147 N 195960



ALTERNATIVE SITE REGISTER NEW SITES

Alternative Site Number: AS (N) 44

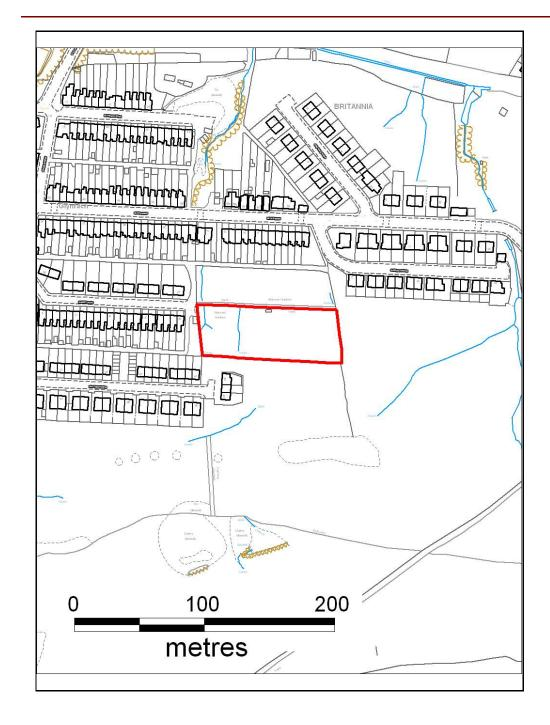
Site: Land adjoining Bedw Farm Estate

Proposed Alternative Use: Residential

Settlement: Cymmer

N

Grid Reference: E 302595 N 190558



ALTERNATIVE SITE REGISTER NEW SITES

Alternative Site Number: AS (N) 45

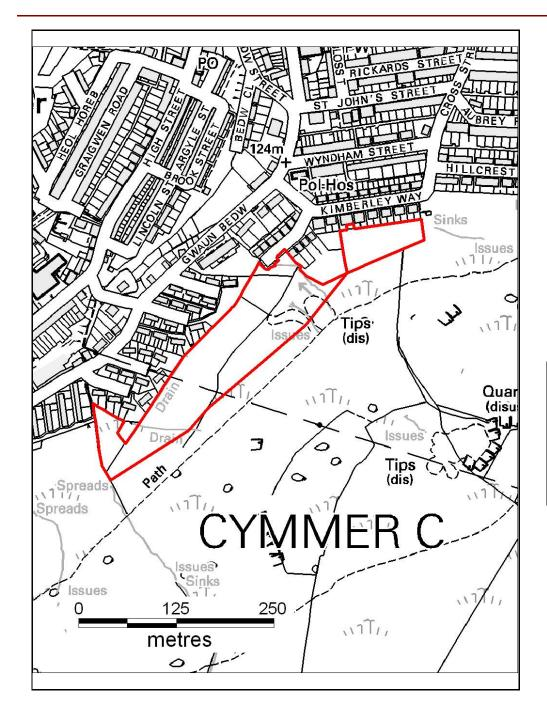
Site: Land East of Aubery Road

Proposed Alternative Use: Residential & Allotments

Settlement: Cymmer



Grid Reference: E 303012 N 190739



ALTERNATIVE SITE REGISTER NEW SITES

Alternative Site Number: AS (N) 46

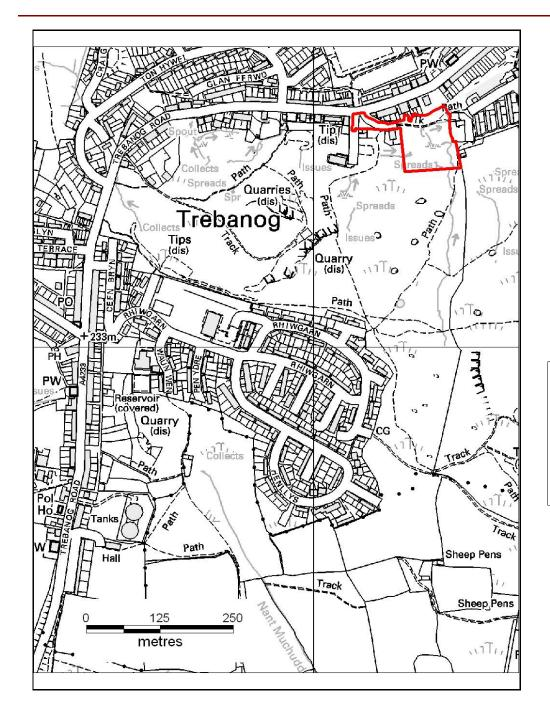
Site: Land rear of Wynham Street/Kimberley Way

Proposed Alternative Use: Residential

Settlement: Cymmer



Grid Reference: E 302565 N 190471



ALTERNATIVE SITE REGISTER NEW SITES

Alternative Site Number: AS (N) 47

Site: Land to the rear of 119-130 High

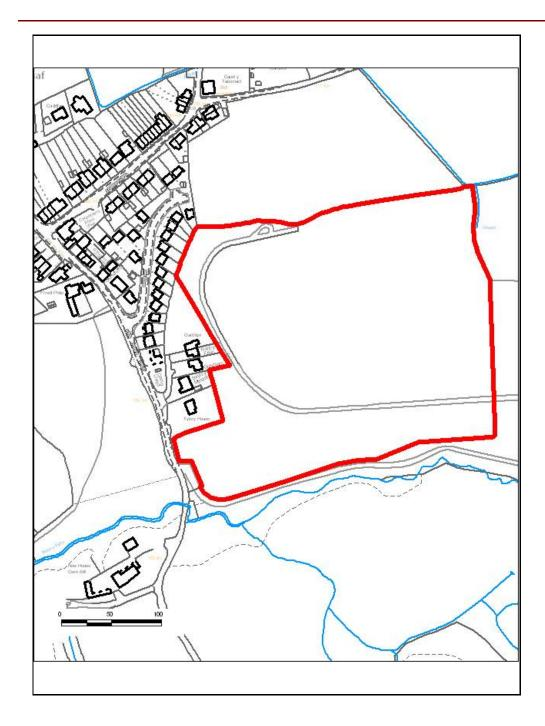
Street

Proposed Alternative Use: Residential

Settlement: Cymmer

N

Grid Reference: E 302157 N 190355



ALTERNATIVE SITE REGISTER NEW SITES

Alternative Site Number: AS (N) 48

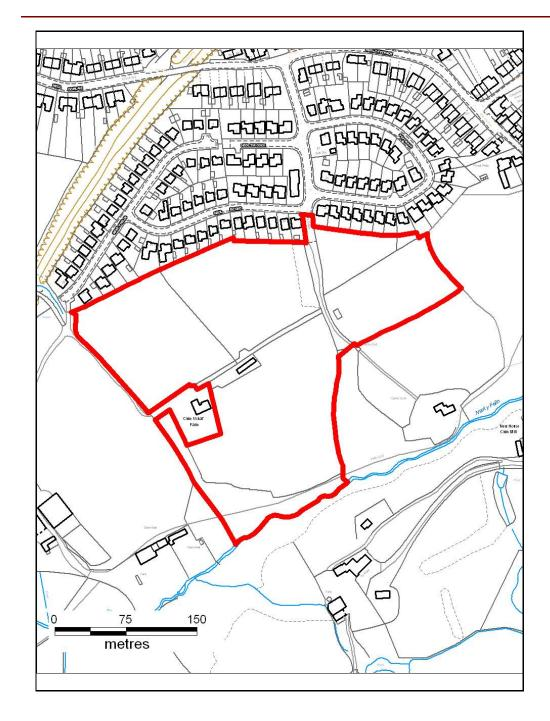
Site: Land at Garth Farm

Proposed Alternative Use: Residential

Settlement: Efail Isaf

N

Grid Reference: E 308955 N 184346



ALTERNATIVE SITE REGISTER NEW SITES

Alternative Site Number: AS (N) 49

Site: Land south of Heol Iscoed

Proposed Alternative Use: Mixed Use Development

Settlement: Efail Isaf



Grid Reference: E 308441 N 184171



ALTERNATIVE SITE REGISTER NEW SITES

Alternative Site Number: AS (N) 50

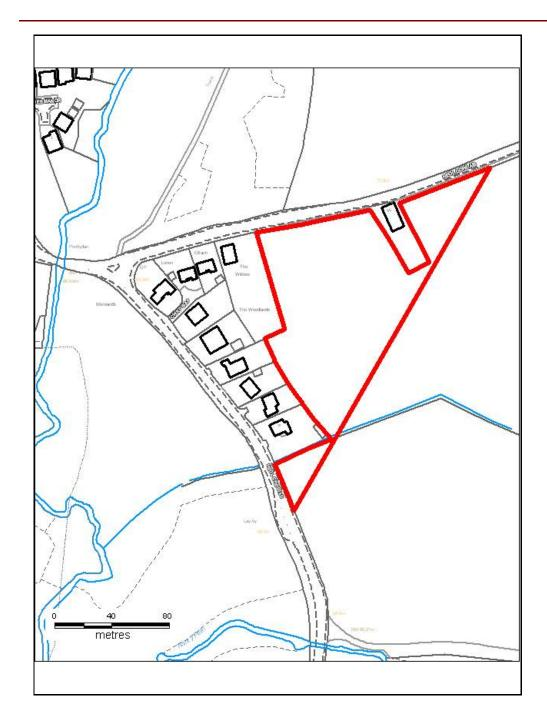
Site: Land of Heol y Parc

Proposed Alternative Use: Residential

Settlement: Efail Isaf



Grid Reference: E 308834 N 184956



ALTERNATIVE SITE REGISTER NEW SITES

Alternative Site Number: AS (N) 51

Site: Land adjacent to the Willows and

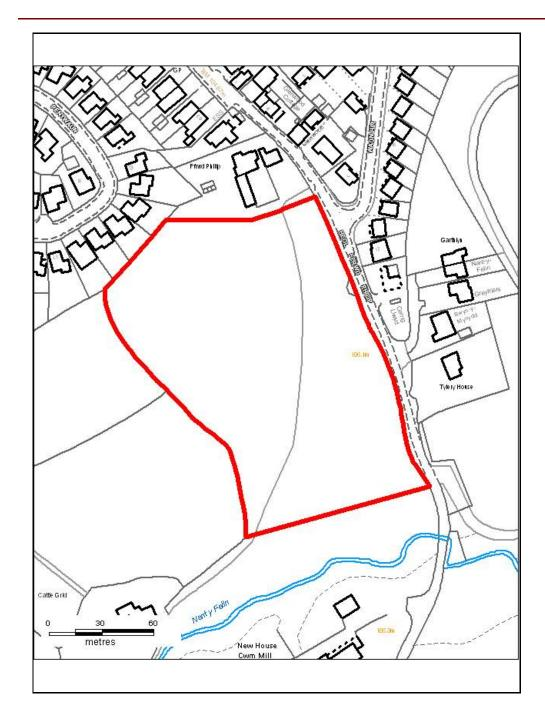
Heol Dowlais

Proposed Alternative Use: Residential

Settlement: Efail Isaf

N

Grid Reference: E 307753 N 184263



ALTERNATIVE SITE REGISTER NEW SITES

Alternative Site Number: AS (N) 52

Site: Ffrwd Phillip Farm

Proposed Alternative Use: Residential

Settlement: Efail Isaf

N A

Grid Reference: E 308704 N 184281



ALTERNATIVE SITE REGISTER NEW SITES

Alternative Site Number: AS (N) 53

Site: Land adjacent to Meadow View,

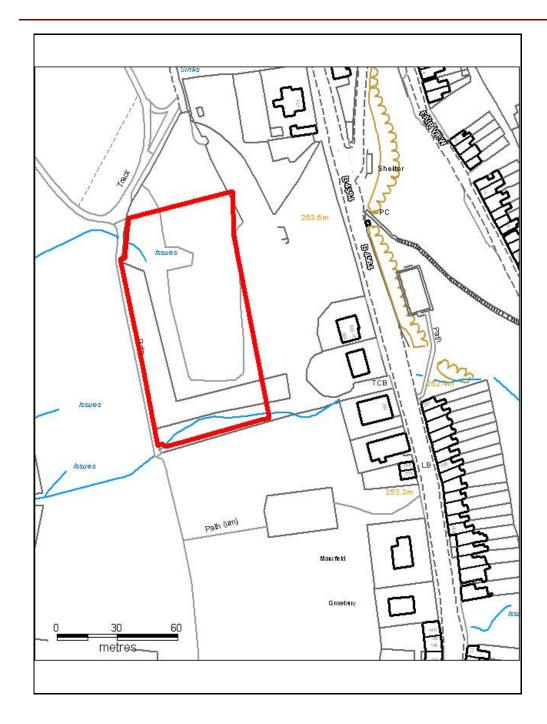
North

Proposed Alternative Use: Residential

Settlement: Efail Isaf



Grid Reference: E 308101 N 184578



ALTERNATIVE SITE REGISTER NEW SITES

Alternative Site Number: AS (N) 54

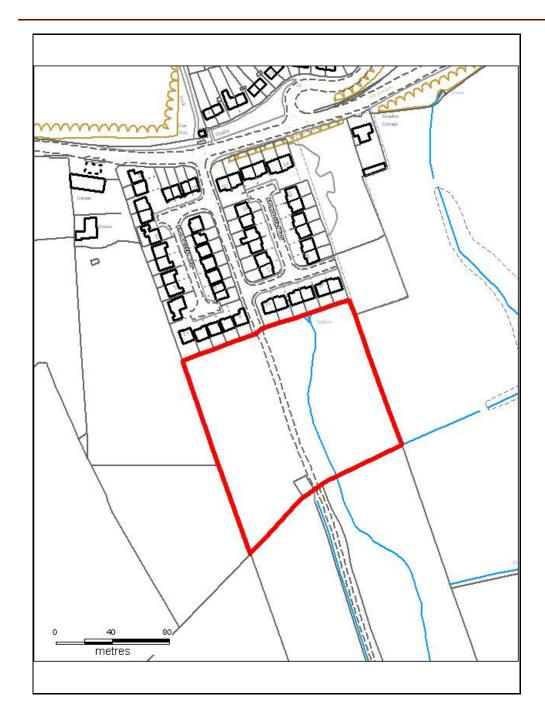
Site: Land to the south of High Street

Proposed Alternative Use: Residential

Settlement: Gilfach Goch

N

Grid Reference: E 298261 N 189957



ALTERNATIVE SITE REGISTER NEW SITES

Alternative Site Number: AS (N) 55

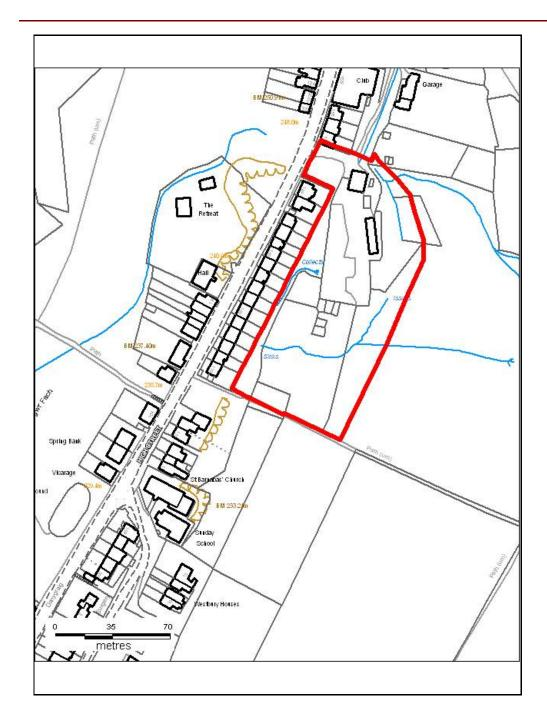
Site: Land South of the Ferns

Proposed Alternative Use: Residential

Settlement: Gilfach Goch

\big| \big|

Grid Reference: E 298688 N 187909



ALTERNATIVE SITE REGISTER NEW SITES

Alternative Site Number: AS (N) 56

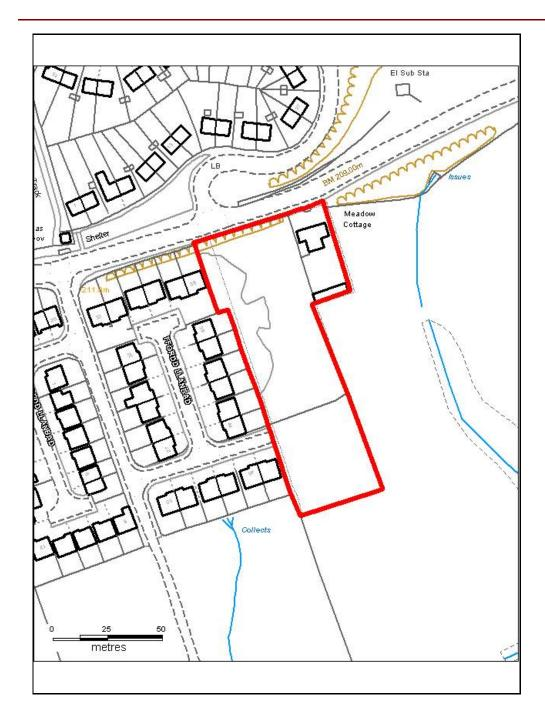
Site: Land to the rear of High Street

Proposed Alternative Use: Residential

Settlement: Gilfach Goch

N A

Grid Reference: E 298382 N 189620



ALTERNATIVE SITE REGISTER NEW SITES

Alternative Site Number: AS (N) 57

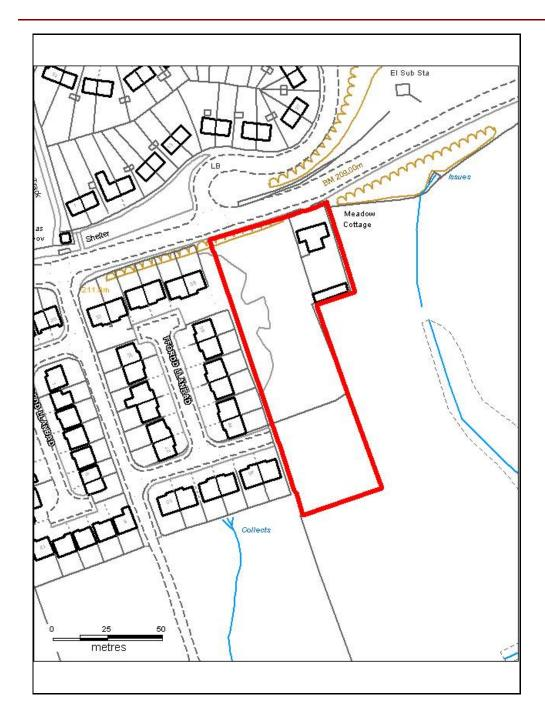
Site: Land East of the Ferns

Proposed Alternative Use: Residential

Settlement: Gilfach Goch

N

Grid Reference: E 298727 N 188061



ALTERNATIVE SITE REGISTER NEW SITES

Alternative Site Number: AS (N) 58

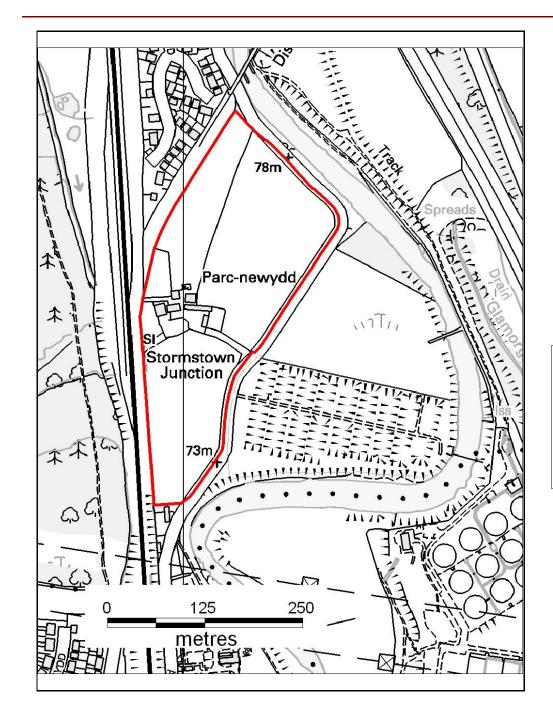
Site: Land at Meadow Cottage and FFordd Llanbad

Proposed Alternative Use: Residential

Settlement: Gilfach Goch



Grid Reference: E 298730 N 188060



ALTERNATIVE SITE REGISTER NEW SITES

Alternative Site Number: AS (N) 59

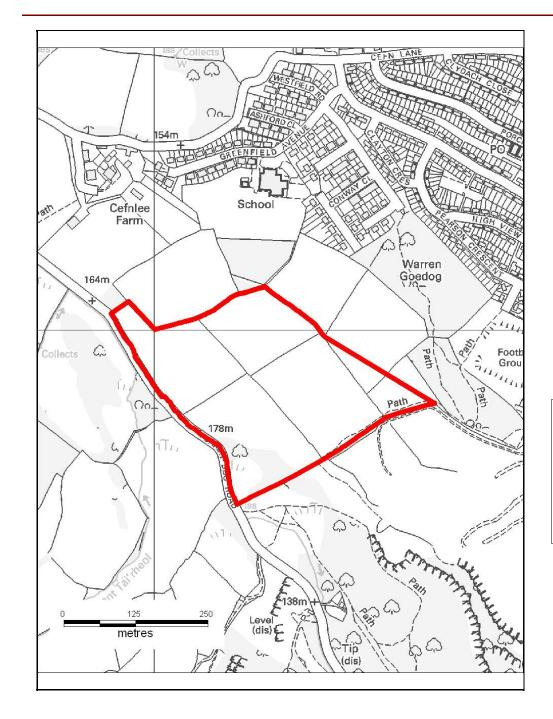
Site: Land south of Grovers Field

Proposed Alternative Use: Residential

Settlement: Glyncoch

N

Grid Reference: E 308072 N 193570



ALTERNATIVE SITE REGISTER NEW SITES

Alternative Site Number: AS (N) 60

Site: Land adjacent to Craig yr Hesg Quarry, Pontypridd is identified as a Preferred Area of Known Mineral

Resource

Proposed Alternative Use: Community/Amenity

Settlement: Glyncoch

N

Grid Reference: E 307205 N 191886